Appendix II Proposed Surface Water Drainage Works Drawings







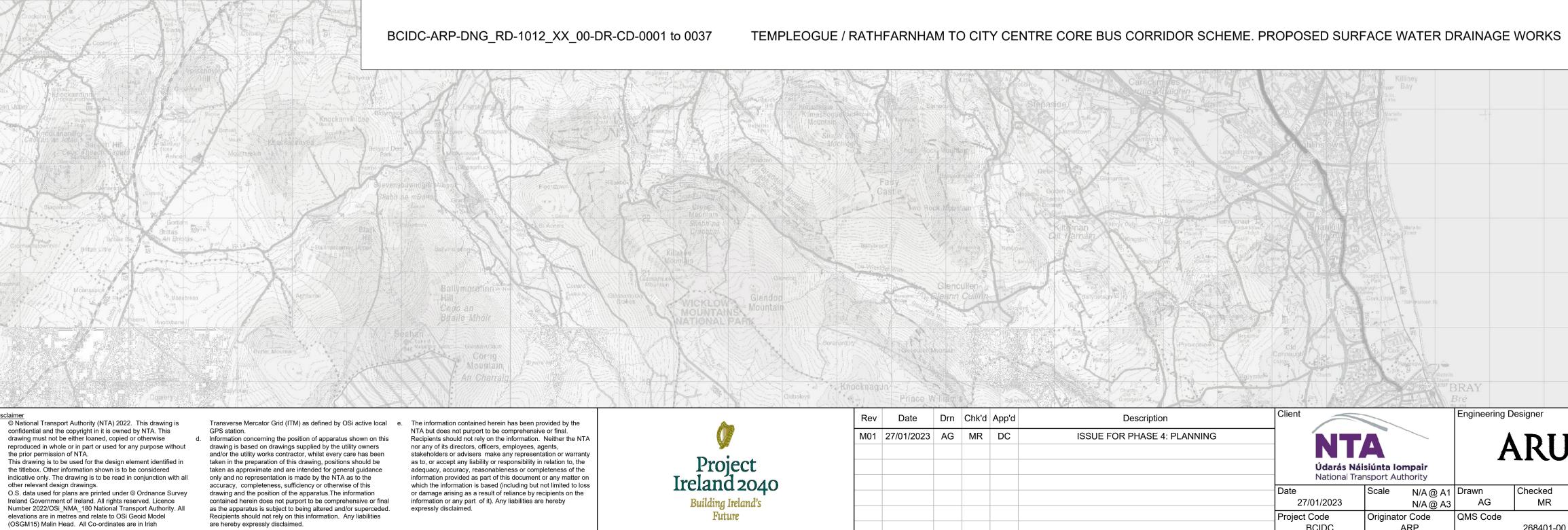
BUSCONNECTS DUBLIN CORE BUS CORRIDORS INFRASTRUCTURE WORKS

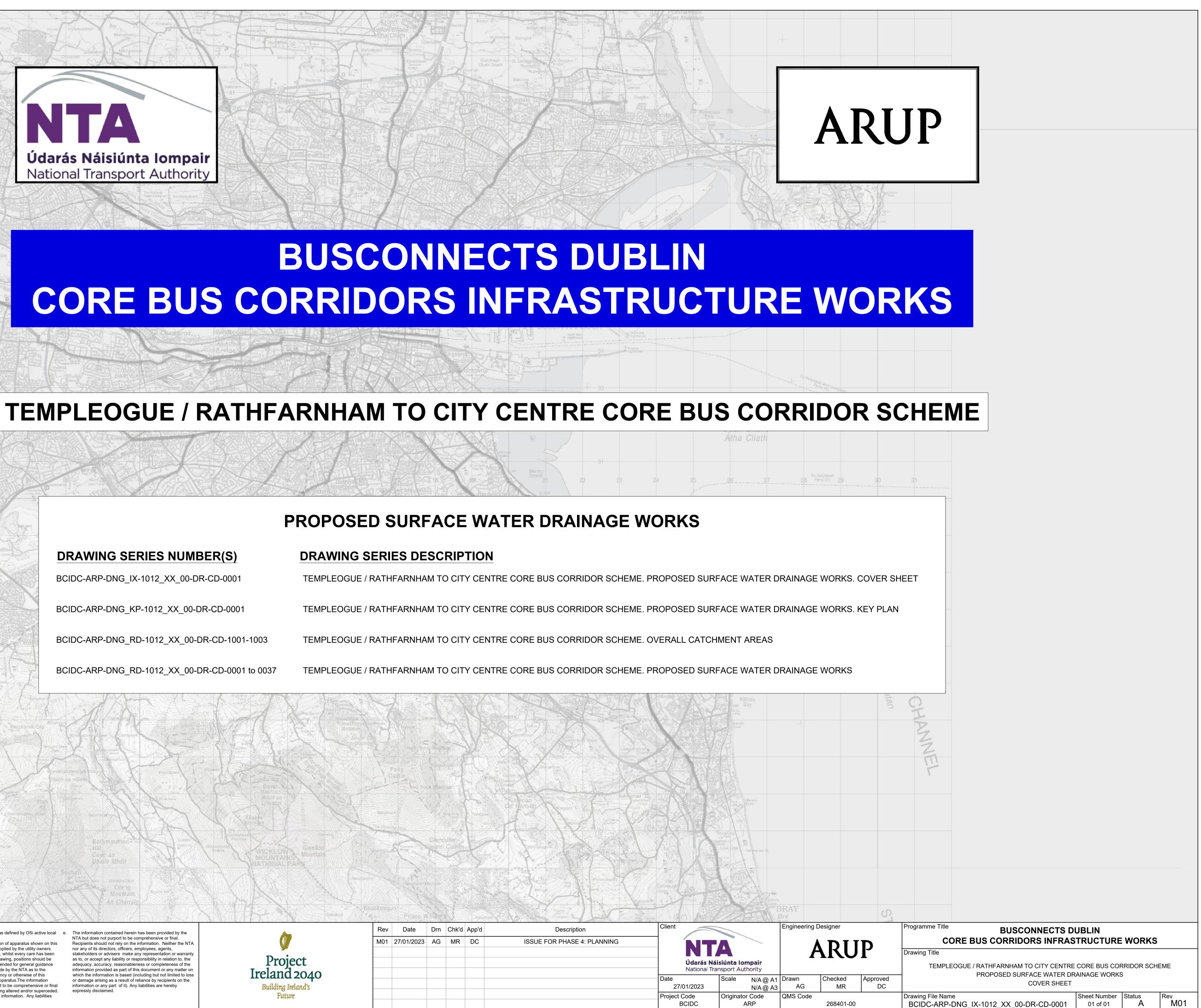
DRAWING SERIES NUMBER(S)

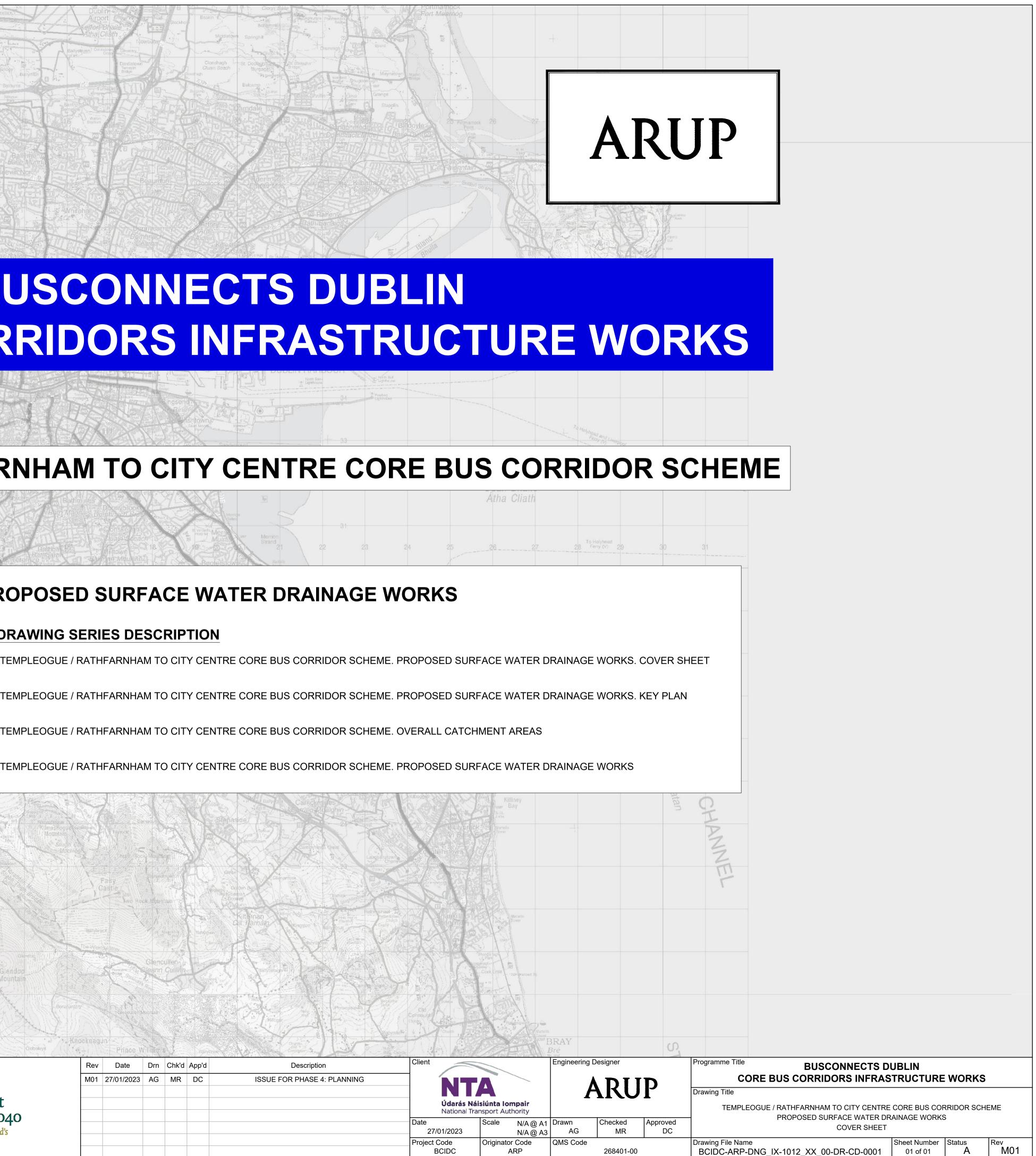
BCIDC-ARP-DNG_IX-1012_XX_00-DR-CD-0001

BCIDC-ARP-DNG KP-1012 XX 00-DR-CD-0001

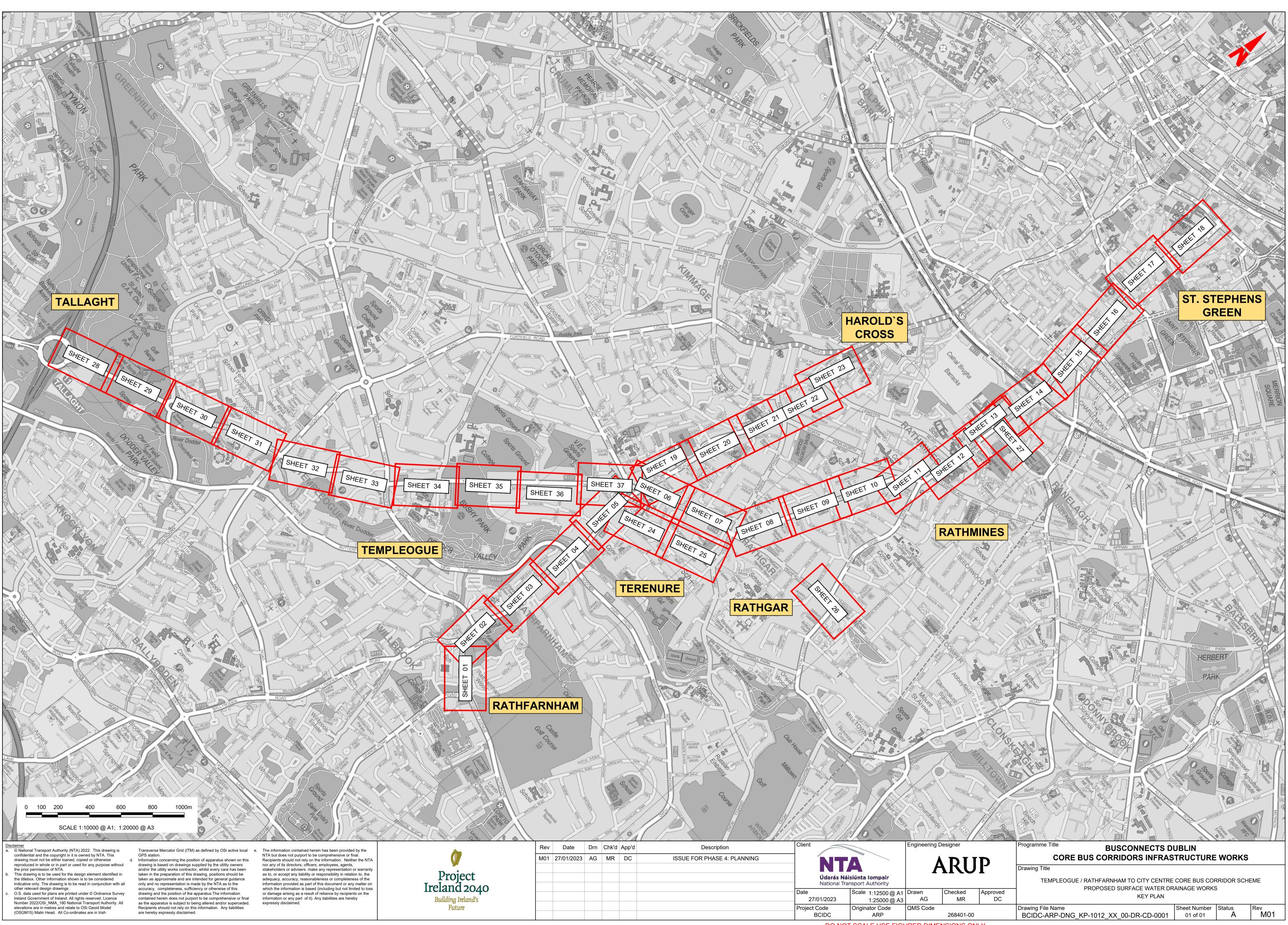
BCIDC-ARP-DNG_RD-1012_XX_00-DR-CD-1001-1003

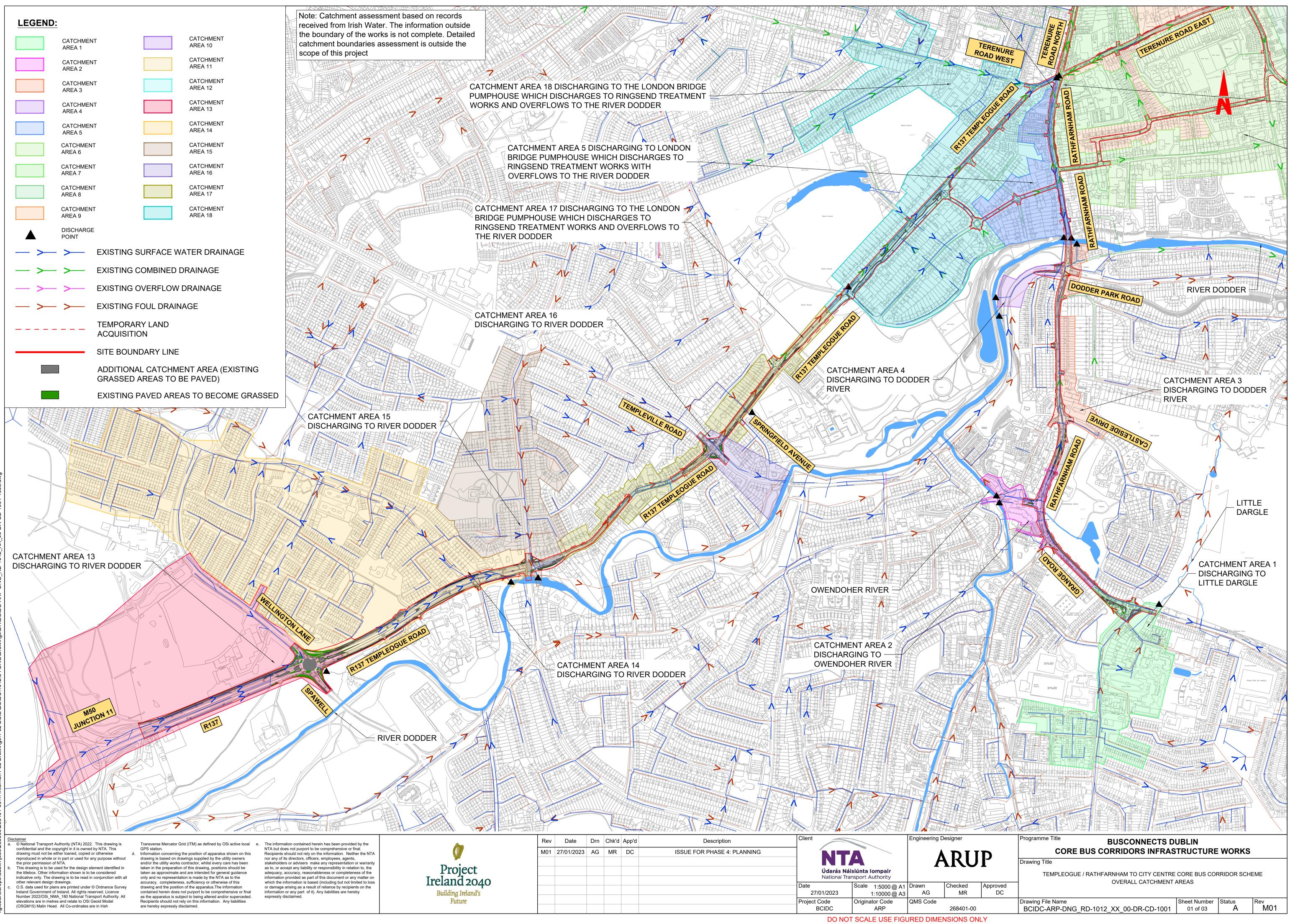


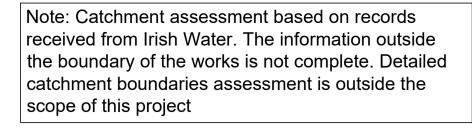


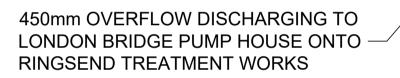


DO NOT SCALE USE FIGURED DIMENSIONS ONLY









525mm OVERFLOW

RIVER

DISCHARGING TO DODDER

<u>Disclaimer</u> a. © National Transport Authority (NTA) 2022. This drawing is confidential and the copyright in it is owned by NTA. This drawing must not be either loaned, copied or otherwise reproduced in whole or in part or used for any purpose without

the prior permission of NTA. This drawing is to be used for the design element identified in the titlebox. Other information shown is to be considered indicative only. The drawing is to be read in conjunction with all other relevant design drawings.

O.S. data used for plans are printed under © Ordnance Survey Ireland Government of Ireland. All rights reserved. Licence Number 2022/OSi_NMA_180 National Transport Authority. All elevations are in metres and relate to OSi Geoid Model (OSGM15) Malin Head. All Co-ordinates are in Irish

GPS station. d. Information concerning the position of apparatus shown on this drawing is based on drawings supplied by the utility owners and/or the utility works contractor, whilst every care has been taken in the preparation of this drawing, positions should be taken as approximate and are intended for general guidance only and no representation is made by the NTA as to the accuracy, completeness, sufficiency or otherwise of this drawing and the position of the apparatus. The information contained herein does not purport to be comprehensive or final

as the apparatus is subject to being altered and/or superceded.

Recipients should not rely on this information. Any liabilities

are hereby expressly disclaimed.

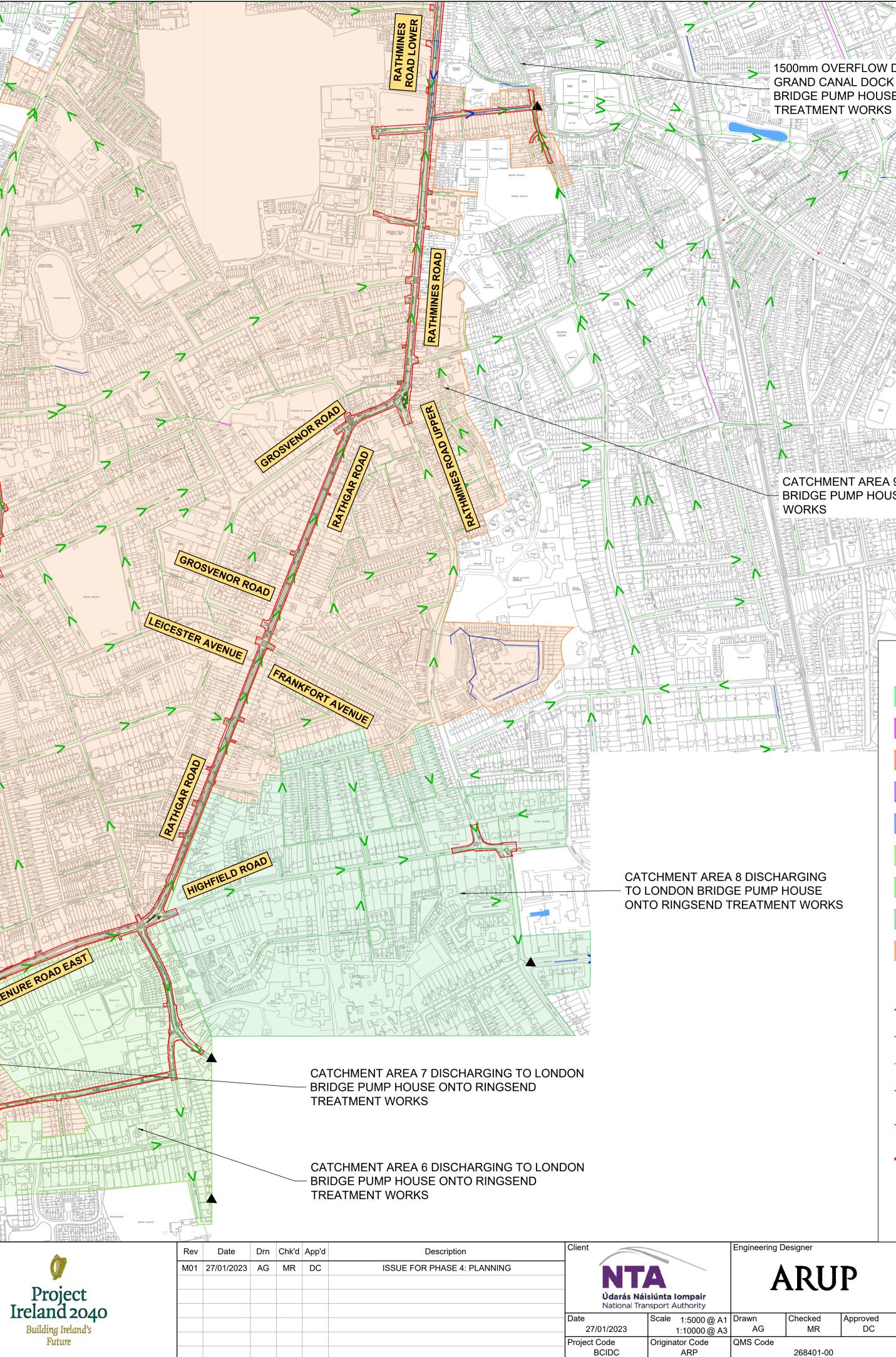
Transverse Mercator Grid (ITM) as defined by OSi active local e.

NTA but does not purport to be comprehensive or final. Recipients should not rely on the information. Neither the NTA nor any of its directors, officers, employees, agents, stakeholders or advisers make any representation or warranty as to, or accept any liability or responsibility in relation to, the adequacy, accuracy, reasonableness or completeness of the information provided as part of this document or any matter on which the information is based (including but not limited to loss or damage arising as a result of reliance by recipients on the information or any part of it). Any liabilities are hereby expressly disclaimed.

The information contained herein has been provided by the

R0

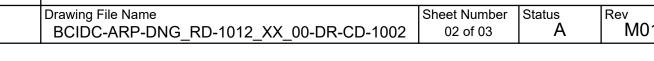
TERENURE ROAD WEST



268401-00 ARP DO NOT SCALE USE FIGURED DIMENSIONS ONLY

		/ht/L f men.					
	9 DISCHARG						
	SE ONTO RI						
		-					
		//					
	LEGEND:				CATCHME	NT	
		CATCHMENT AREA 1	-		AREA 10		
		CATCHMENT AREA 2			CATCHME AREA 11	NT	
		CATCHMENT AREA 3	-		CATCHME AREA 12	NT	
		CATCHMENT AREA 4	-		CATCHME AREA 13	NT	
		CATCHMENT AREA 5			CATCHME AREA 14	NT	
		CATCHMENT AREA 6			CATCHME AREA 15	NT	
		CATCHMENT AREA 7			CATCHME AREA 16	NT	
S		CATCHMENT AREA 8			CATCHME AREA 17	NT	
		CATCHMENT AREA 9			CATCHME AREA 18	NT	
		DISCHARGE					
	_ >		EXISTING SU	JRFACE	WATER DR/	AINAGE	
	_ >	>	EXISTING C	OMBINED	DRAINAGE	E	
	_ >	>—	EXISTING O	VERFLOV	V DRAINAG	E	
	>	>	EXISTING FO	OUL DRAI	NAGE		
			TEMPORAR ACQUISITIO				
			SITE BOUNE	DARY LINI	Ξ		
			ADDITIONAL GRASSED A				IG
			EXISTING P	AVED AR	EAS TO BE	COME GF	ASSED
	Programme Title		BUSCON			WORKS	
P	Drawing Title						
Approved DC		EUGUE / RATI	HFARNHAM TO C OVERALL C	ATCHMENT A		NRIDOK SCHE	_IVIC
	Drawing File Nan BCIDC-ARP-)12_XX_00-DR	-CD-1002	Sheet Number 02 of 03	Status A	Rev M01

1500mm OVERFLOW DISCHARGING PARTIALLY TO GRAND CANAL DOCK PARTIALLY TO LONDON BRIDGE PUMP HOUSE ONTO RINGSEND



LEGEND	<u>:</u>			
	CATCHMEN AREA 1	NT		CATCHMENT AREA 10
	CATCHMEN AREA 2	١T		CATCHMENT AREA 11
	CATCHMEN AREA 3	١T		CATCHMENT AREA 12
	CATCHMEN AREA 4	ΝT		CATCHMENT AREA 13
	CATCHMEN AREA 5	ΝT		CATCHMENT AREA 14
	CATCHMEN AREA 6	IT		CATCHMENT AREA 15
	CATCHMEN AREA 7	ІТ		CATCHMENT AREA 16
	CATCHMEN AREA 8	IT		CATCHMENT AREA 17
	CATCHMEN AREA 9	IT		CATCHMENT AREA 18
	DISCHARGI POINT	E		
— >—	- >	EXISTING S	URFACE W	ATER DRAINAGE
_ >_	- >	EXISTING C		DRAINAGE
— >—	- >	EXISTING C	VERFLOW	DRAINAGE
_ >_	- >	EXISTING F	OUL DRAIN	IAGE
		TEMPORAR ACQUISITIC		
		SITE BOUNI	DARY LINE	
		ADDITIONA GRASSED A		ENT AREA (EXISTING BE PAVED)
		EXISTING P	AVED ARE	AS TO BECOME GRASSED

Note: Catchment assessment based on records received from Irish Water. The information outside the boundary of the works is not complete. Detailed catchment boundaries assessment is outside the scope of this project

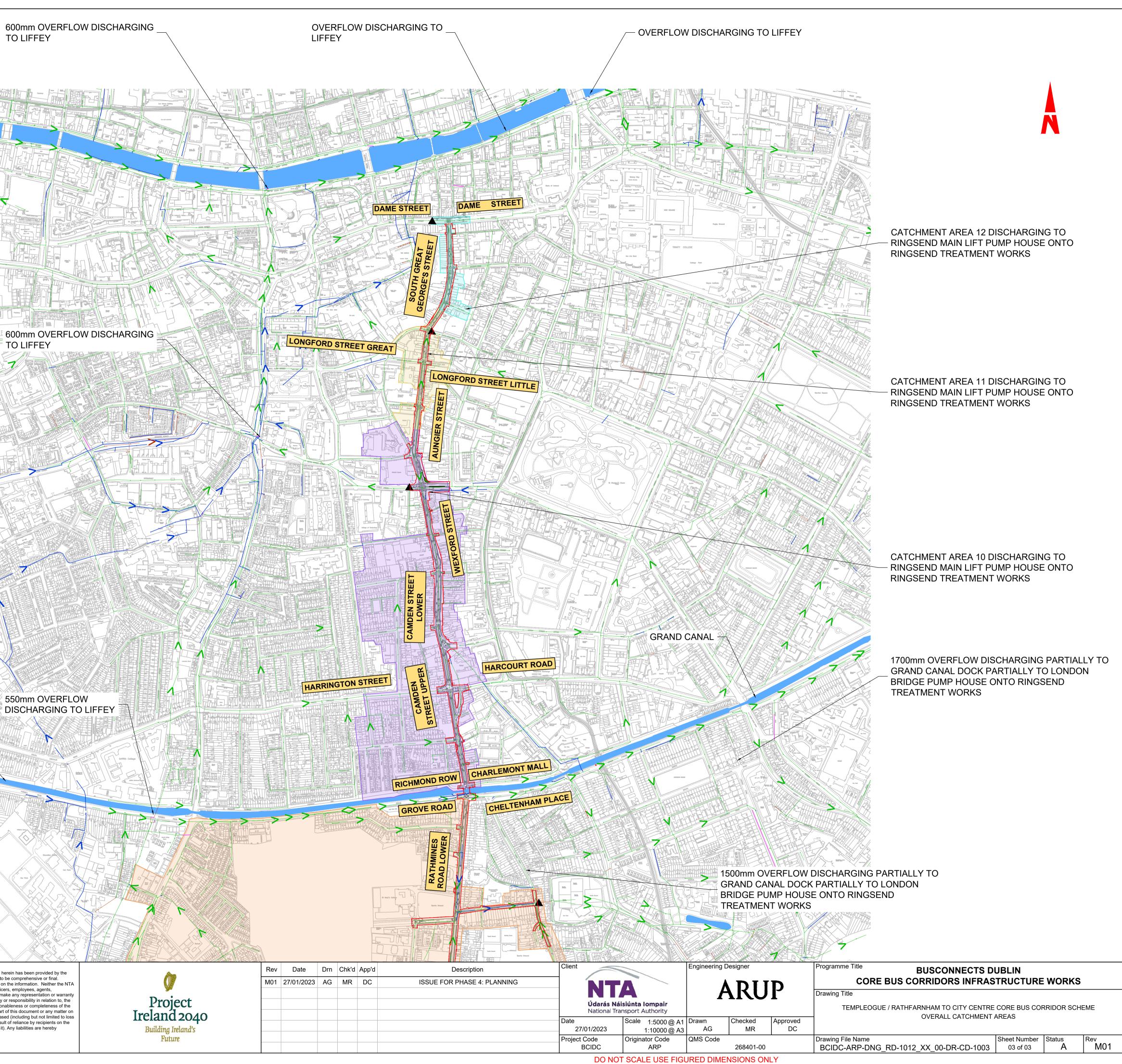
GRAND CANAL -

<u>Disclaimer</u> a. © National Transport Authority (NTA) 2022. This drawing is confidential and the copyright in it is owned by NTA. This drawing must not be either loaned, copied or otherwise reproduced in whole or in part or used for any purpose without the prior permission of NTA.

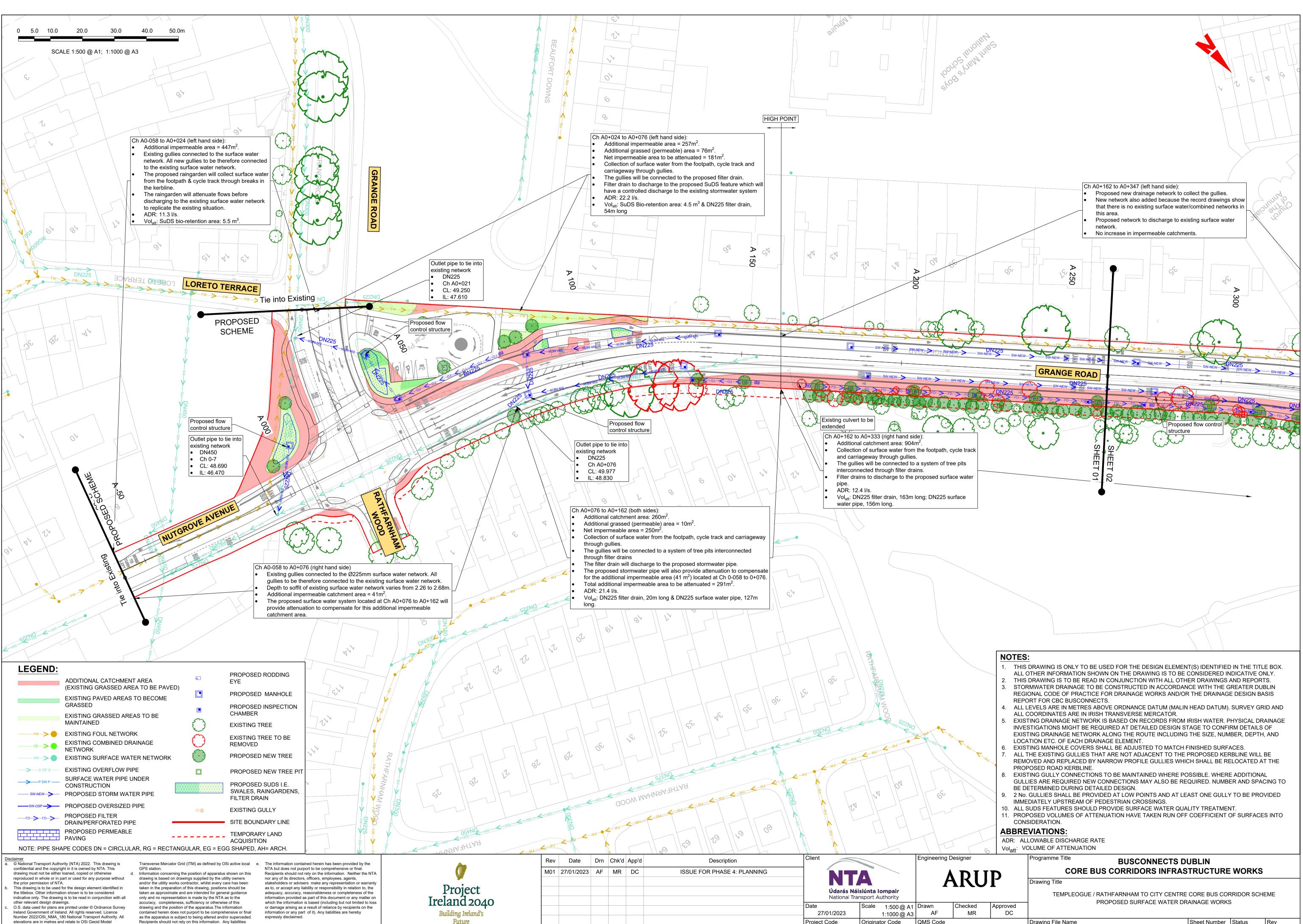
- This drawing is to be used for the design element identified in the titlebox. Other information shown is to be considered indicative only. The drawing is to be read in conjunction with all other relevant design drawings.
- O.S. data used for plans are printed under © Ordnance Survey Ireland Government of Ireland. All rights reserved. Licence Number 2022/OSi_NMA_180 National Transport Authority. All elevations are in metres and relate to OSi Geoid Model (OSGM15) Malin Head. All Co-ordinates are in Irish

Transverse Mercator Grid (ITM) as defined by OSi active local e. GPS station. d. Information concerning the position of apparatus shown on this drawing is based on drawings supplied by the utility owners and/or the utility works contractor, whilst every care has been taken in the preparation of this drawing, positions should be taken as approximate and are intended for general guidance only and no representation is made by the NTA as to the accuracy, completeness, sufficiency or otherwise of this drawing and the position of the apparatus. The information contained herein does not purport to be comprehensive or final as the apparatus is subject to being altered and/or superceded. Recipients should not rely on this information. Any liabilities are hereby expressly disclaimed.

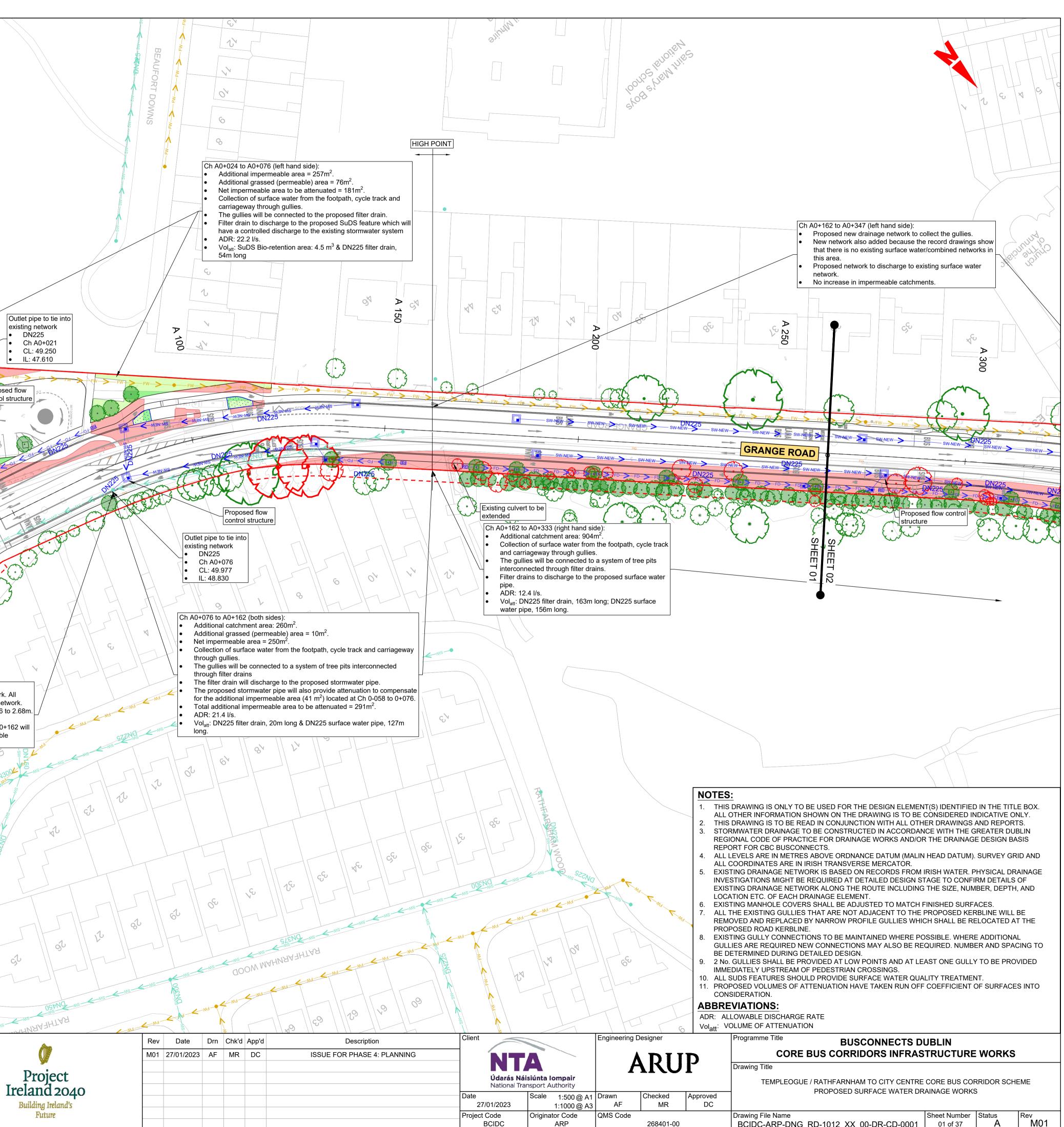
The information contained herein has been provided by the NTA but does not purport to be comprehensive or final. Recipients should not rely on the information. Neither the NTA nor any of its directors, officers, employees, agents, stakeholders or advisers make any representation or warranty as to, or accept any liability or responsibility in relation to, the adequacy, accuracy, reasonableness or completeness of the information provided as part of this document or any matter on which the information is based (including but not limited to loss or damage arising as a result of reliance by recipients on the information or any part of it). Any liabilities are hereby expressly disclaimed.

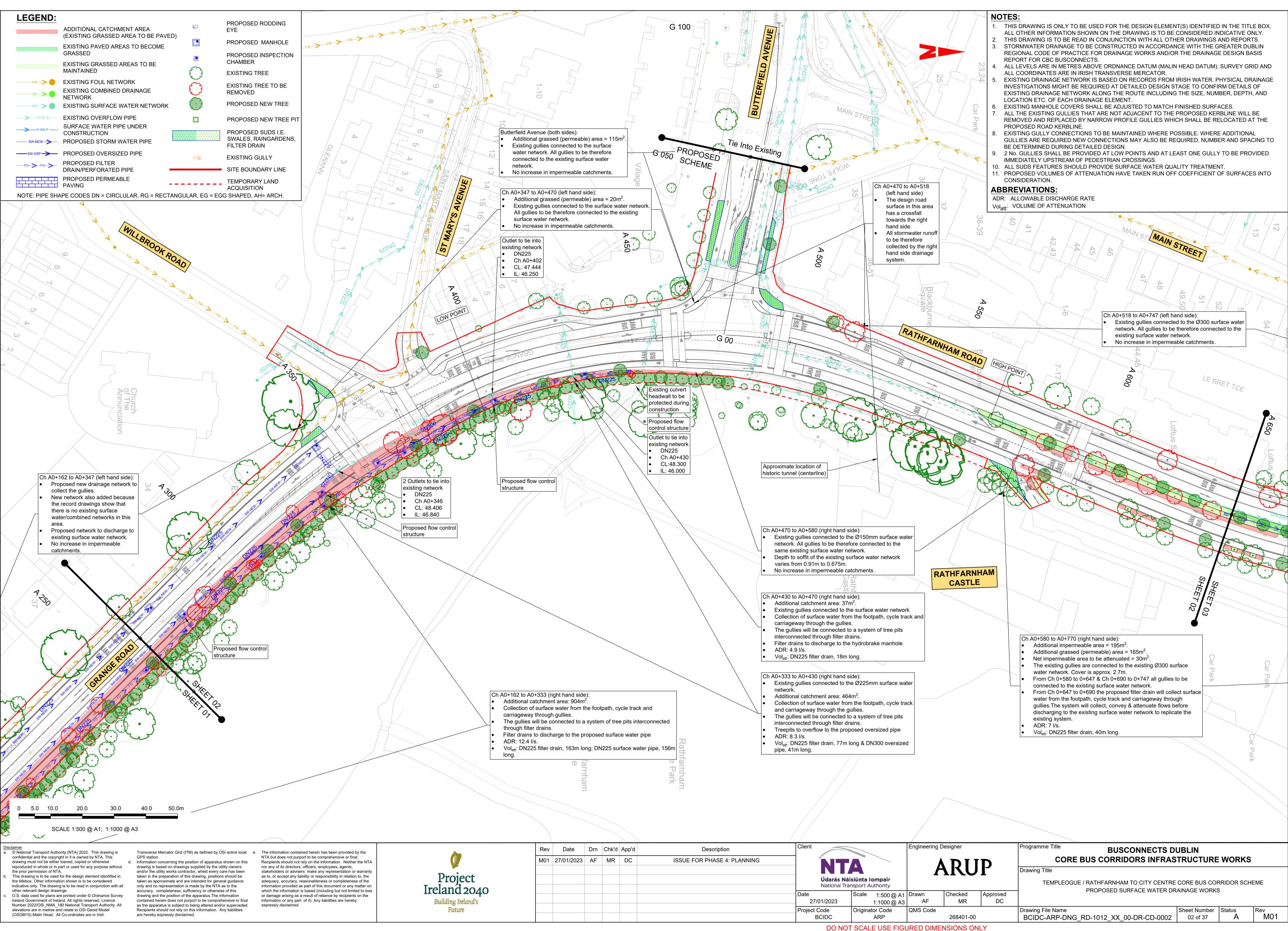


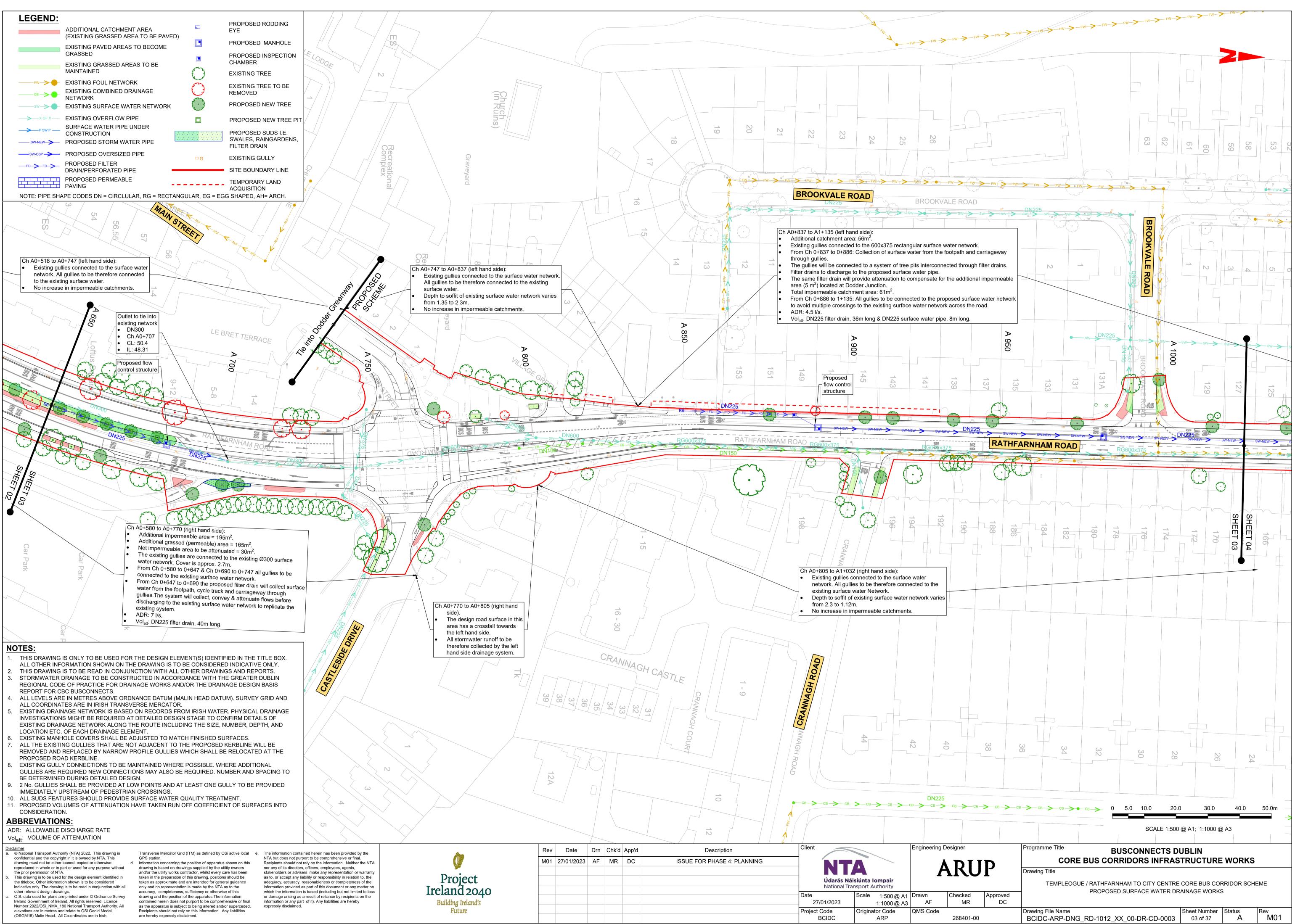
TO LIFFEY 600mm OVERFLOW DISCHARGING TO LIFFEY 550mm OVERFLOW DISCHARGING TO LIFFEY



Recipients should not rely on this information. Any liabilities are hereby expressly disclaimed.

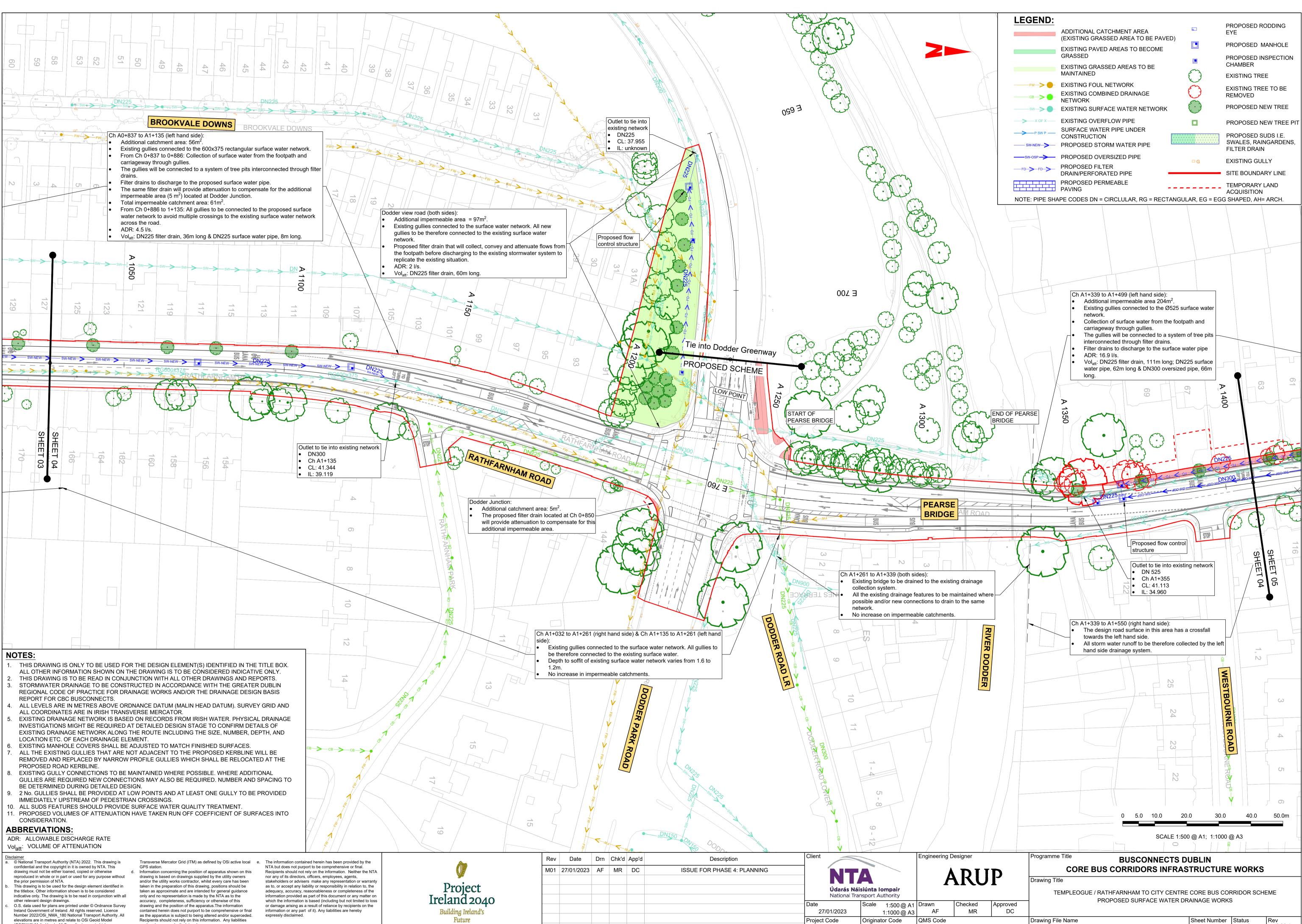


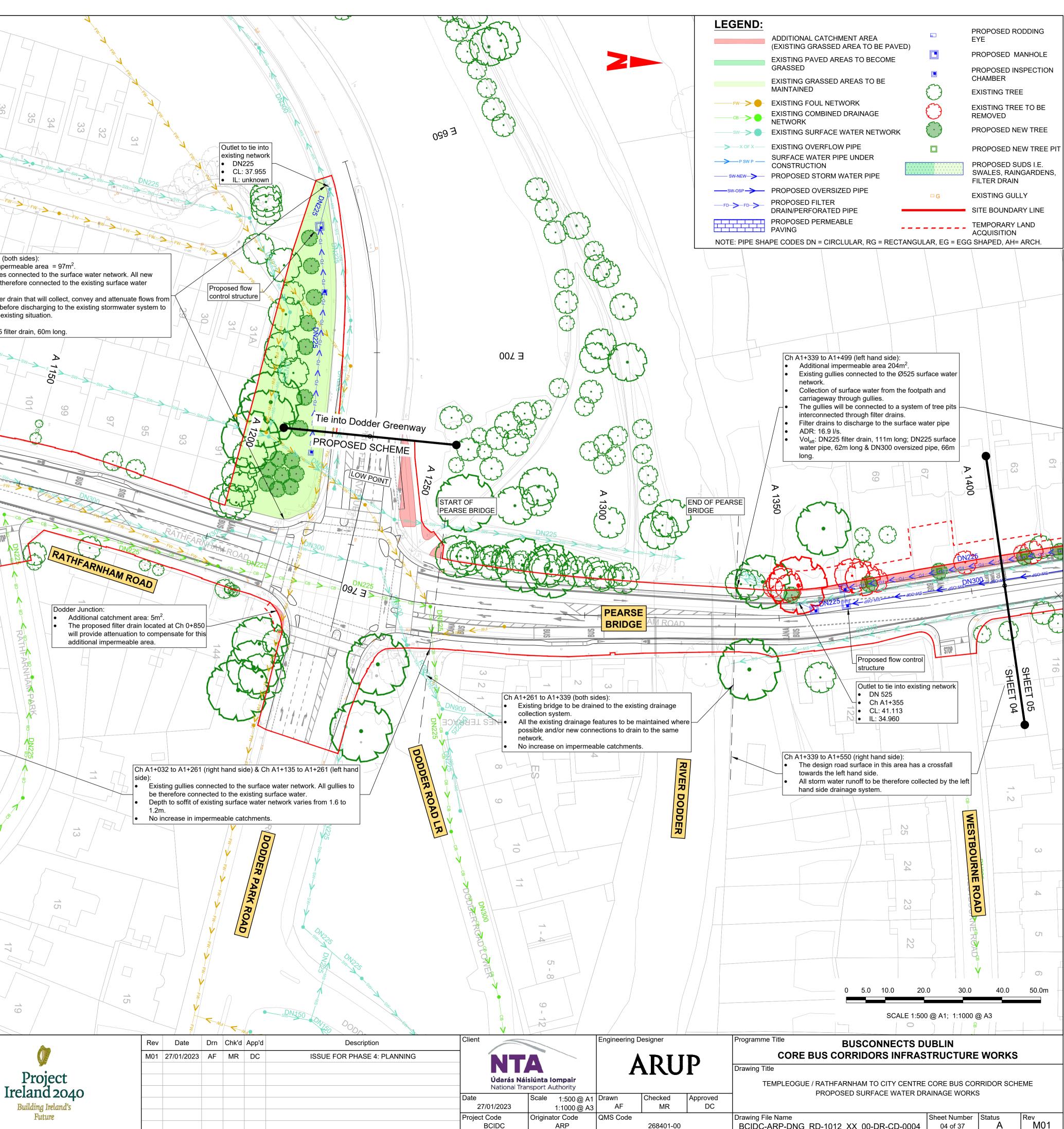


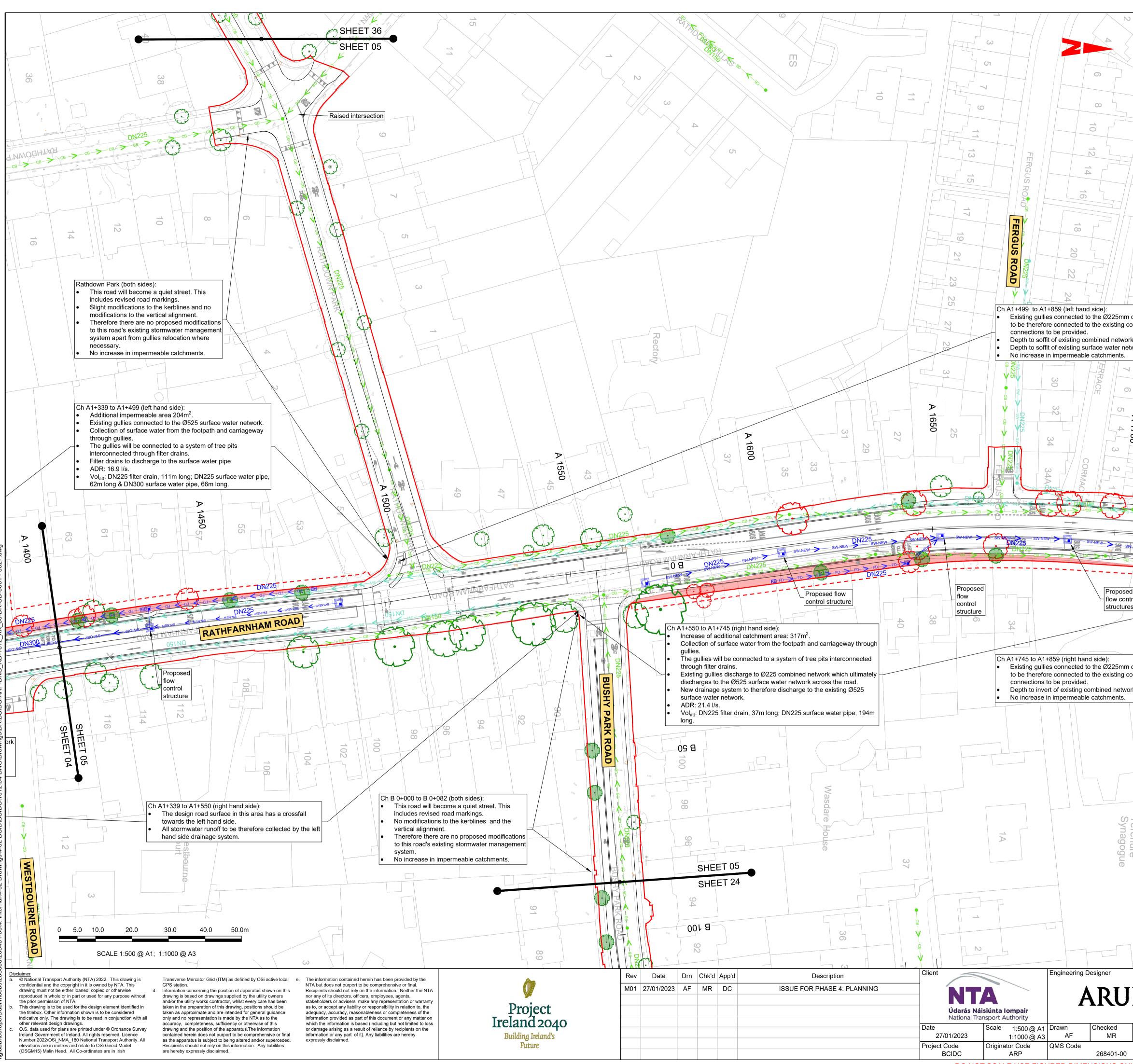




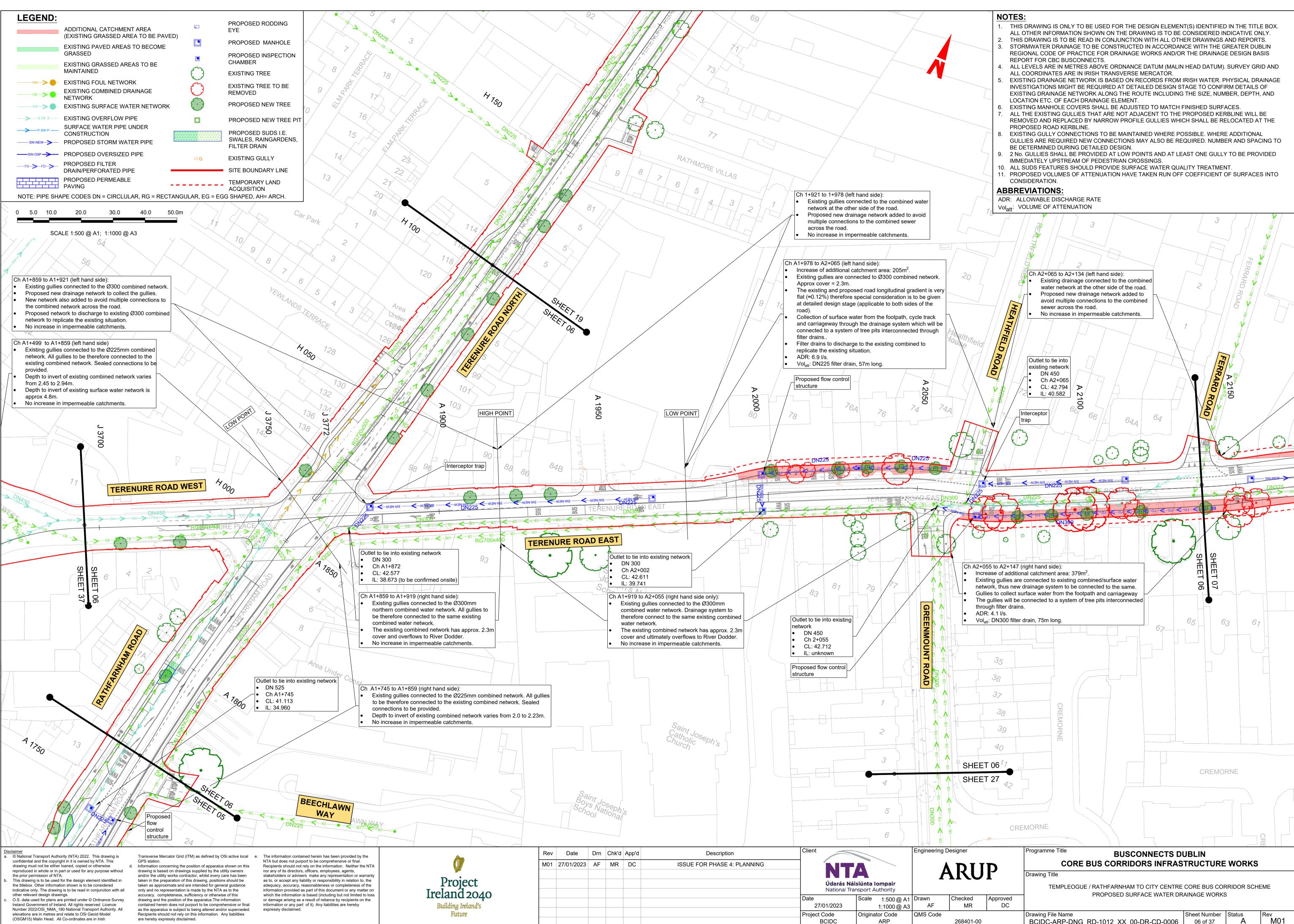
-					Údarás Nái National Trar			F	NKU	r
-					Date 27/01/2023	Scale	1:500@A1 1:1000@A3		Checked MR	Approv D
					Project Code BCIDC	Origina	tor Code ARP	QMS Code	268401-00	





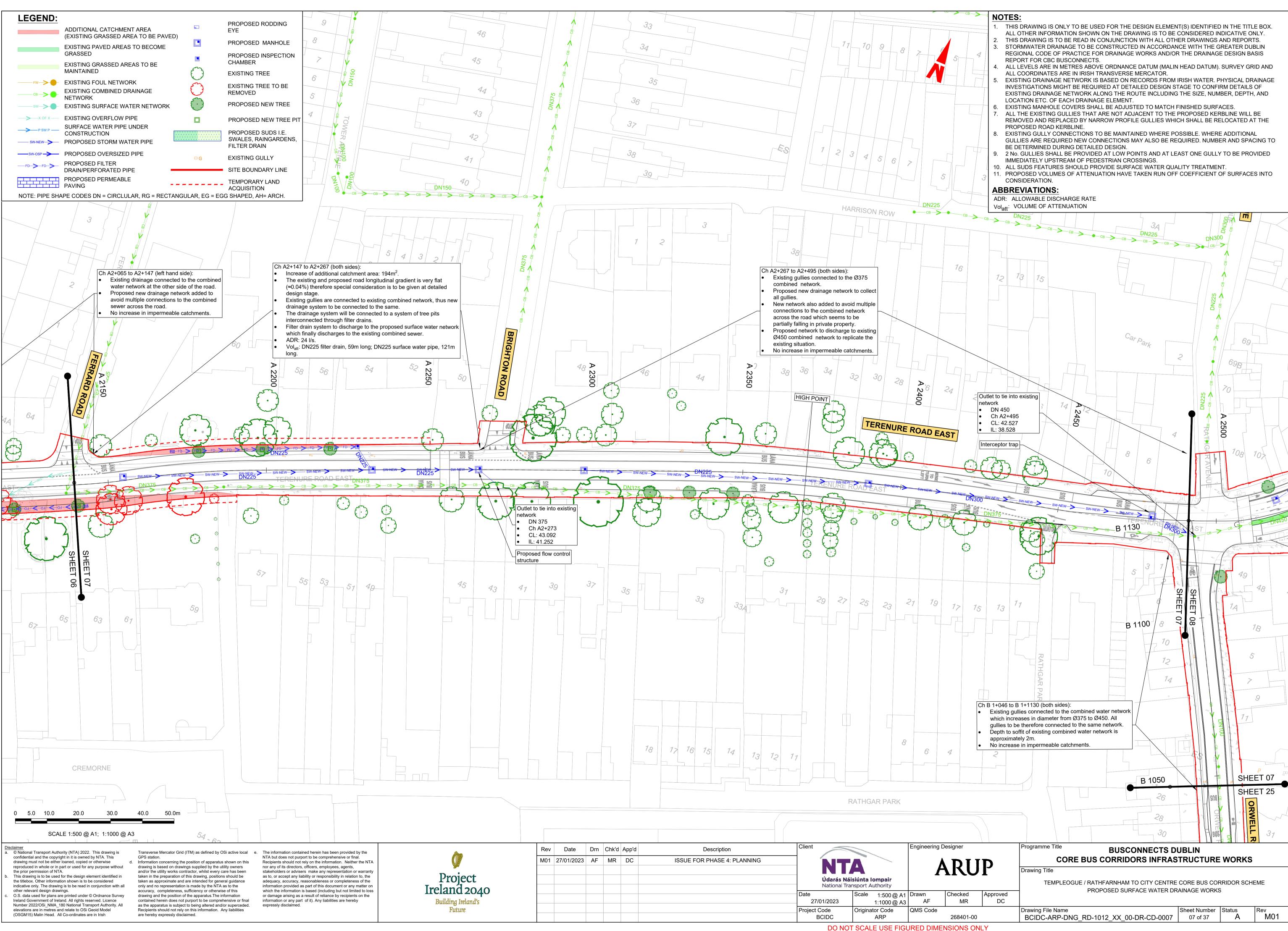


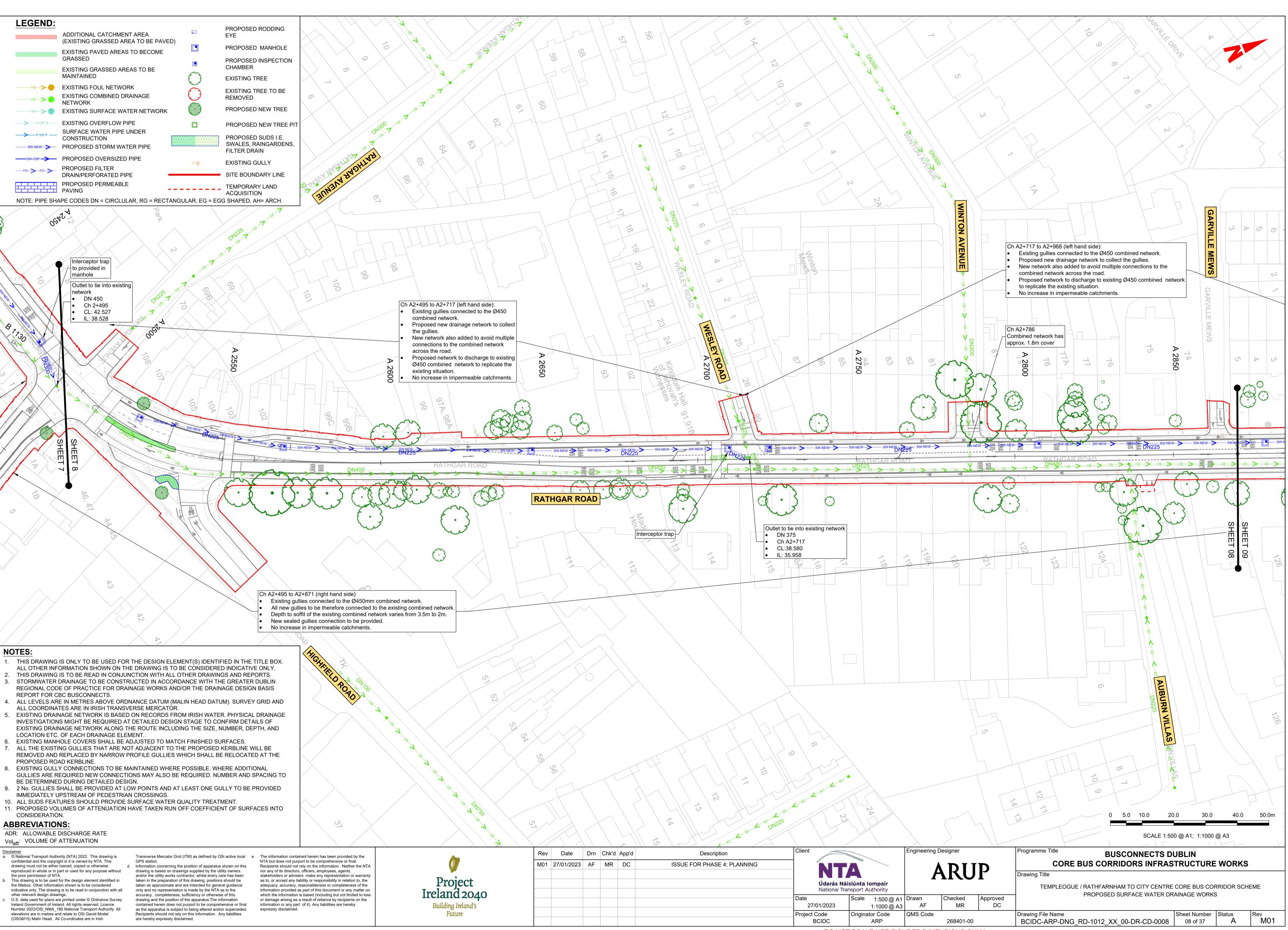
	GEND:	DDITIONAL CATCHMENT AREA		pc l	PROPOSED RO	DDDING
, ,	(1	EXISTING GRASSED AREA TO BE PA	,		PROPOSED M	ANHOLE
		XISTING PAVED AREAS TO BECOM RASSED	E		PROPOSED IN	SPECTION
		XISTING GRASSED AREAS TO BE		5	CHAMBER EXISTING TRE	_
	FW->	XISTING FOUL NETWORK			EXISTING TRE	
	CB	XISTING COMBINED DRAINAGE	1		REMOVED	
		XISTING SURFACE WATER NETWO	RK		PROPOSED NE	EW TREE
	S	XISTING OVERFLOW PIPE			PROPOSED NE	EW TREE PIT
		ONSTRUCTION			PROPOSED SU SWALES, RAIN	IGARDENS,
7/		ROPOSED OVERSIZED PIPE			FILTER DRAIN	
FD		ROPOSED FILTER RAIN/PERFORATED PIPE		□ G	SITE BOUNDAR	
	P	ROPOSED PERMEABLE AVING			TEMPORARY L	
NOTE		E CODES DN = CIRCLULAR, RG = RE	ECTANGUL	AR, EG = EGG	ACQUISITION SHAPED, AH=	ARCH.
4				10	$\bigvee \bigcirc \checkmark$	
					\searrow	ASC CR
12						
						\mathbf{X}
	00			\mathcal{V}	4	
n combined netwo combined networl			\mathcal{V}			
rk varies from 2.1					Y	
etwork is approx 4	+. IM.			//		
RRACE	N					
Outlet	to tie into exist	ing network				
> • DN	N 525 N A1+745					
7 • CL	.: 41.113 34.960		×			
	24		1750			
DN225	± [™] ⁸ CB		13		RATHEADA	
MS		1525			RATHFARM	HAM RO
The state of the s		MS CHARLES CONTRACT	CB	80		(A) A
		A A A A A A A A A A A A A A A A A A A	CR			the second
W-NEW SW-NE	MAZ25 SWAR	RATHFAR			es en en estatution de la companya d	
W-NEW SW-NE 3 CB - CB		BATHFAR AM ROAD				
20 SW-NE		RATHFARM ROAD				
SW-NE	DN225 WW	BATHFARMAM ROAD				
ed htrol	A CONSTRUCTION OF CONSTRUCTUON	AS A				
ed htrol	32	AS AS AS AS AS AS AS AS AS AS				
ed htrol	32	AS AS AS AS AS AS AS AS AS AS				
ed htrol	DIVE DIVE DIVE DIVE DIVE DIVE DIVE DIVE	AS AS AS AS AS AS AS AS AS AS	SHEET			
ed atrol es a combined network	ork. All gullies k. Sealed	AS A	SHEET 06			
ad atrol es	ork. All gullies k. Sealed	AS A	SHEET			
ad atrol es	ork. All gullies k. Sealed	BATHFARMAM ROAD	SHEET			
ed attroles	ork. All gullies k. Sealed .7m to 1.97m.	AS A	SHEET			
ed attrol es combined network combined network pork varies from 1.	Drk. All gullies k. Sealed .7m to 1.97m.	ONLY TO BE USED FOR THE DESIG	SHEET 06	T(S) IDENTIFI		.E BOX.
ad other of the second	DRAWING IS DRAWING IS DRAWING IS	ONLY TO BE USED FOR THE DESIGNATION SHOWN ON THE DRAWING TO BE READ IN CONJUNCTION WIT	N ELEMEN B IS TO BE H ALL OTH	T(S) IDENTIFI CONSIDERED ER DRAWING	ED IN THE TITL INDICATIVE OF S AND REPORT	E BOX. NLY. TS.
ad attrol es combined network combined network ork varies from 1. NOTES 1. THIS ALL C 2. THIS 3. STOR REGIO	DRAWING IS DRAWING IS DRAWING IS DRAWING IS RMWATER DR ONAL CODE (ONLY TO BE USED FOR THE DESIGNATION SHOWN ON THE DRAWING TO BE READ IN CONJUNCTION WIT ANAGE TO BE CONSTRUCTED IN A OF PRACTICE FOR DRAINAGE WOR	SHEET 05 SHEET 06 SIS TO BE H ALL OTH ACCORDAN	T(S) IDENTIFI CONSIDERED ER DRAWING ICE WITH THE	ED IN THE TITL INDICATIVE OF S AND REPORT E GREATER DUE	E BOX. NLY. TS. BLIN
ad atrol es a combined network combined network combined network ork varies from 1. NOTES 1. THIS ALL C 2. THIS 3. STOR REGIO REPC 4. ALL L	DRAWING IS DRAWING IS DRAWING IS DRAWING IS DRAWING IS RMWATER DR ONAL CODE O DRT FOR CBC LEVELS ARE I	ONLY TO BE USED FOR THE DESIGNATION SHOWN ON THE DRAWING TO BE READ IN CONJUNCTION WIT ANAGE TO BE CONSTRUCTED IN A	IN ELEMEN BIS TO BE H ALL OTH CCORDAN KS AND/OF	T(S) IDENTIFI CONSIDERED ER DRAWING ICE WITH THE R THE DRAINA	ED IN THE TITL INDICATIVE OF S AND REPORT GREATER DUI AGE DESIGN BA	E BOX. NLY. TS. BLIN ASIS
ad attrol es combined network combined network ork varies from 1. NOTES 1. THIS ALL C 2. THIS 3. STOR REGIO REPC 4. ALL L ALL C 5. EXIST	DRAWING IS DRAWING IS DRAWING IS DRAWING IS DRAWING IS DRAWING IS RMWATER DR ONAL CODE O DRT FOR CBC EVELS ARE I COORDINATE TING DRAINA	ONLY TO BE USED FOR THE DESIGNATION SHOWN ON THE DRAWING TO BE READ IN CONJUNCTION WIT AINAGE TO BE CONSTRUCTED IN A DF PRACTICE FOR DRAINAGE WOR BUSCONNECTS. N METRES ABOVE ORDNANCE DAT	IN ELEMEN BIS TO BE H ALL OTH ACCORDAN KS AND/OF UM (MALIN CATOR. DS FROM	T(S) IDENTIFI CONSIDERED ER DRAWING ICE WITH THE R THE DRAINA HEAD DATUM	ED IN THE TITL INDICATIVE OF S AND REPORT GREATER DUE GE DESIGN BA M). SURVEY GR . PHYSICAL DR	E BOX. NLY. TS. BLIN ASIS RID AND AINAGE
n combined network combined network ork varies from 1. NOTES 1. THIS ALL C 2. THIS 3. STOR REGIO REPC 4. ALL L ALL C 5. EXIST	DRAWING IS DRAWING IS DRAWING IS DRAWING IS DTHER INFOR DRAWING IS RMWATER DR ONAL CODE (DRT FOR CBC EVELS ARE I COORDINATE TING DRAINA STIGATIONS I TING DRAINA STIGATIONS I TING DRAINA	ONLY TO BE USED FOR THE DESIGNATION SHOWN ON THE DRAWING TO BE READ IN CONJUNCTION WIT AINAGE TO BE CONSTRUCTED IN A DF PRACTICE FOR DRAINAGE WOR BUSCONNECTS. N METRES ABOVE ORDNANCE DAT S ARE IN IRISH TRANSVERSE MERCON GE NETWORK IS BASED ON RECOPNING MIGHT BE REQUIRED AT DETAILED GE NETWORK ALONG THE ROUTE IN F EACH DRAINAGE ELEMENT.	IN ELEMEN BIS TO BE HALL OTH CCORDAN KS AND/OF UM (MALIN CATOR. DESIGN ST NCLUDING	T(S) IDENTIFI CONSIDERED ER DRAWING ICE WITH THE THE DRAINA HEAD DATUM IRISH WATER FAGE TO CON THE SIZE, NU	ED IN THE TITL INDICATIVE OF S AND REPORT GREATER DUE GE DESIGN BA M). SURVEY GR . PHYSICAL DR IFIRM DETAILS JMBER, DEPTH	E BOX. NLY. TS. BLIN ASIS RID AND AINAGE OF
And Combined network combined network combined network ork varies from 1. NOTES 1. THIS ALL C 2. THIS 3. STOR REGIO 4. ALL L ALL C 5. EXIST INVES EXIST LOCA 6. EXIST 7. ALL T	DRAWING IS DRAWING IS DRAWING IS DHER INFOR DRAWING IS DHER INFOR DRAWING IS RMWATER DR ONAL CODE (DRAWING IS DRAWING IS DRAWIN	ONLY TO BE USED FOR THE DESIGNATION SHOWN ON THE DRAWING TO BE READ IN CONJUNCTION WITT AINAGE TO BE CONSTRUCTED IN A OF PRACTICE FOR DRAINAGE WOR BUSCONNECTS. N METRES ABOVE ORDNANCE DAT S ARE IN IRISH TRANSVERSE MERG GE NETWORK IS BASED ON RECOPNING HIGHT BE REQUIRED AT DETAILED GE NETWORK ALONG THE ROUTE IN F EACH DRAINAGE ELEMENT. LE COVERS SHALL BE ADJUSTED T G GULLIES THAT ARE NOT ADJACEN	IN ELEMEN BIS TO BE H ALL OTH ACCORDAN KS AND/OF UM (MALIN CATOR. DESIGN ST NCLUDING O MATCH F IT TO THE	T(S) IDENTIFI CONSIDERED ER DRAWING ICE WITH THE THE DRAINA HEAD DATUM IRISH WATER TAGE TO CON THE SIZE, NU FINISHED SUF PROPOSED K	ED IN THE TITL INDICATIVE OF S AND REPORT GREATER DUE GREATER DUE GE DESIGN BA M). SURVEY GR . PHYSICAL DR IFIRM DETAILS JMBER, DEPTH RFACES. ERBLINE WILL	E BOX. NLY. TS. BLIN ASIS RID AND AINAGE OF , AND BE
A combined network combined network combined network ork varies from 1. NOTES 1. THIS ALL C 2. THIS 3. STOR REGIO 4. ALL L ALL C 5. EXIST INVES EXIST LOCA 6. EXIST 7. ALL T REMO PROF	DRAWING IS DRAWING IS DRAWING IS DRAWING IS DHER INFOR DRAWING IS OTHER INFOR DRAWING IS RIMWATER DR ONAL CODE (DRT FOR CBC) EVELS ARE I COORDINATE TING DRAINA STIGATIONS I TING DRAINA STIGATIONS I TING DRAINA STIGATIONS I TING MANHOI TING MANHOI	ONLY TO BE USED FOR THE DESIGNATION SHOWN ON THE DRAWING TO BE READ IN CONJUNCTION WIT AINAGE TO BE CONSTRUCTED IN A OF PRACTICE FOR DRAINAGE WOR BUSCONNECTS. N METRES ABOVE ORDNANCE DAT S ARE IN IRISH TRANSVERSE MERG GE NETWORK IS BASED ON RECOP MIGHT BE REQUIRED AT DETAILED GE NETWORK ALONG THE ROUTE IN F EACH DRAINAGE ELEMENT. LE COVERS SHALL BE ADJUSTED T GULLIES THAT ARE NOT ADJACEN EPLACED BY NARROW PROFILE GU KERBLINE.	IN ELEMEN IN ELEMEN IS TO BE H ALL OTH ACCORDAN KS AND/OF UM (MALIN CATOR. DESIGN ST NCLUDING O MATCH F IT TO THE I LLIES WHICH	T(S) IDENTIFI CONSIDERED ER DRAWING ICE WITH THE THE DRAINA HEAD DATUM IRISH WATER TAGE TO CON THE SIZE, NU FINISHED SUF PROPOSED K CH SHALL BE	ED IN THE TITL INDICATIVE OF S AND REPORT GREATER DUR GE DESIGN BA M). SURVEY GR . PHYSICAL DR IFIRM DETAILS JMBER, DEPTH RFACES. ERBLINE WILL RELOCATED A	E BOX. NLY. TS. BLIN ASIS RID AND AINAGE OF , AND BE T THE
And Combined network combined network co	DRAWING IS DRAWING IS DRAWING IS DRAWING IS DHER INFOR DRAWING IS DHER INFOR DRAWING IS CONDINATE TOR CBC EVELS ARE I COORDINATE TING DRAINA STIGATIONS I TING DRAINA STIGATIONS I COORDINATE TING DRAINA STIGATIONS I COORDINATE TING DRAINA STIGATION ETC. O TING MANHOI THE EXISTING DVED AND RE POSED ROAD TING GULLY C JES ARE REC	ONLY TO BE USED FOR THE DESIGNATION SHOWN ON THE DRAWING TO BE READ IN CONJUNCTION WIT ANAGE TO BE CONSTRUCTED IN A OF PRACTICE FOR DRAINAGE WOR BUSCONNECTS. N METRES ABOVE ORDNANCE DAT S ARE IN IRISH TRANSVERSE MERCON GE NETWORK IS BASED ON RECOR WIGHT BE REQUIRED AT DETAILED GE NETWORK ALONG THE ROUTE IN F EACH DRAINAGE ELEMENT. LE COVERS SHALL BE ADJUSTED T GULLIES THAT ARE NOT ADJACEN EPLACED BY NARROW PROFILE GU KERBLINE. CONNECTIONS TO BE MAINTAINED DUIRED NEW CONNECTIONS MAY A	SHEFT 05 SHEFT 06 SHEFT 06 SIS TO BE 0 H ALL OTH ACCORDAN KS AND/OF UM (MALIN CATOR. CDS FROM DESIGN ST NCLUDING O MATCH F IT TO THE LLIES WHIC WHERE PC	T(S) IDENTIFI CONSIDERED ER DRAWING ICE WITH THE R THE DRAINA HEAD DATUM IRISH WATER FAGE TO CON THE SIZE, NU FINISHED SUF PROPOSED K CH SHALL BE	ED IN THE TITL INDICATIVE OF S AND REPORT GREATER DUE GE DESIGN BA M). SURVEY GR IFIRM DETAILS JMBER, DEPTH RFACES. ERBLINE WILL RELOCATED A GRE ADDITIONA	E BOX. NLY. TS. BLIN ASIS RID AND AINAGE OF , AND BE T THE L
And Combined network combined network co	DRAWING IS DRAWING IS DRAWING IS DRAWING IS DTHER INFOR DRAWING IS DTHER INFOR DRAWING IS CORDINATE TOR CBC EVELS ARE I COORDINATE TING DRAINA STIGATIONS I TING DRAINA STIGATIONS I COORDINATE TING COLLY COORDINATE TING GULLY COSED ROAD TING GULLY COSED ROAD TING GULLY COSED ROAD TING STICK STIGATIONS I STIGATIONS I STIGATIO	ONLY TO BE USED FOR THE DESIGNATION SHOWN ON THE DRAWING TO BE READ IN CONJUNCTION WIT ANAGE TO BE CONSTRUCTED IN A OF PRACTICE FOR DRAINAGE WOR BUSCONNECTS. N METRES ABOVE ORDNANCE DAT S ARE IN IRISH TRANSVERSE MERCON GE NETWORK IS BASED ON RECOP WIGHT BE REQUIRED AT DETAILED GE NETWORK ALONG THE ROUTE IN F EACH DRAINAGE ELEMENT. LE COVERS SHALL BE ADJUSTED T GULLIES THAT ARE NOT ADJACEN EPLACED BY NARROW PROFILE GU KERBLINE. CONNECTIONS TO BE MAINTAINED	IN ELEMEN IN ELEMEN IS TO BE IS TO BE H ALL OTH ACCORDAN KS AND/OF UM (MALIN CATOR. DESIGN ST NCLUDING O MATCH F IT TO THE LLIES WHICH WHERE PC LSO BE RE AND AT LE	T(S) IDENTIFI CONSIDERED ER DRAWING ICE WITH THE THE DRAINA HEAD DATUM IRISH WATER TAGE TO CON THE SIZE, NU FINISHED SUF PROPOSED K CH SHALL BE DSSIBLE. WHE QUIRED. NUM	ED IN THE TITL INDICATIVE OF S AND REPORT GREATER DUE GE DESIGN BA M). SURVEY GR . PHYSICAL DR IFIRM DETAILS JMBER, DEPTH RFACES. ERBLINE WILL RELOCATED A ERBLINE WILL RELOCATED A ERBLINE WILL RELOCATED A ERBLINE WILL RELOCATED A	E BOX. NLY. TS. BLIN ASIS RID AND AINAGE OF , AND BE T THE L CING TO
And Combined network combined network co	DRAWING IS DRAWING IS DRAWING IS DRAWING IS DRAWING IS DHER INFOR DRAWING IS ONAL CODE (DRAWING IS RMWATER DR ONAL CODE (DRAWING IS DRAWING IS DRAWI	ONLY TO BE USED FOR THE DESIG MATION SHOWN ON THE DRAWING TO BE READ IN CONJUNCTION WIT AINAGE TO BE CONSTRUCTED IN A OF PRACTICE FOR DRAINAGE WOR BUSCONNECTS. N METRES ABOVE ORDNANCE DAT S ARE IN IRISH TRANSVERSE MERG GE NETWORK IS BASED ON RECOF MIGHT BE REQUIRED AT DETAILED GE NETWORK ALONG THE ROUTE IN F EACH DRAINAGE ELEMENT. LE COVERS SHALL BE ADJUSTED T GULLIES THAT ARE NOT ADJACEN EPLACED BY NARROW PROFILE GU KERBLINE. CONNECTIONS TO BE MAINTAINED RUIRED NEW CONNECTIONS MAY A DURING DETAILED DESIGN. ALL BE PROVIDED AT LOW POINTS	IN ELEMEN IN ELEMEN	T(S) IDENTIFI CONSIDERED ER DRAWING ICE WITH THE THE DRAINA HEAD DATUM IRISH WATER TAGE TO CON THE SIZE, NU FINISHED SUF PROPOSED K CH SHALL BE DSSIBLE. WHE QUIRED. NUM AST ONE GUL LITY TREATM	ED IN THE TITL INDICATIVE OF S AND REPORT GREATER DUE GREATER DUE GE DESIGN BA M). SURVEY GR . PHYSICAL DR IFIRM DETAILS JMBER, DEPTH RFACES. ERBLINE WILL RELOCATED A GE ADDITIONA IBER AND SPACE LLY TO BE PRO ENT.	E BOX. NLY. TS. BLIN ASIS RID AND AINAGE OF , AND BE T THE L CING TO VIDED
And the second s	DRAWING IS DRAWING IS DRAWING IS DRAWING IS DHER INFOR DRAWING IS DHER INFOR DRAWING IS CORDINATE TOR CBC EVELS ARE I COORDINATE TING DRAINA STIGATIONS I TING DRAINA STIGATIONS I COORDINATE TING DRAINA STIGATION ETC. O TING MANHOU THE EXISTING DVED AND RE COORDINATE TING DRAINA STIGATIONS I COORDINATE TING DRAINA STIGATION ETC. O TING MANHOU THE EXISTING DVED AND RE COSED ROAD TING GULLY OF SUDS FEATUR COSED VOLUI SIDERATION.	ONLY TO BE USED FOR THE DESIGN MATION SHOWN ON THE DRAWING TO BE READ IN CONJUNCTION WIT AINAGE TO BE CONSTRUCTED IN A OF PRACTICE FOR DRAINAGE WOR BUSCONNECTS. N METRES ABOVE ORDNANCE DAT S ARE IN IRISH TRANSVERSE MERG GE NETWORK IS BASED ON RECOF MIGHT BE REQUIRED AT DETAILED GE NETWORK ALONG THE ROUTE IN F EACH DRAINAGE ELEMENT. LE COVERS SHALL BE ADJUSTED T GULLIES THAT ARE NOT ADJACEN EPLACED BY NARROW PROFILE GU KERBLINE. CONNECTIONS TO BE MAINTAINED QUIRED NEW CONNECTIONS MAY A DURING DETAILED DESIGN. ALL BE PROVIDED AT LOW POINTS STREAM OF PEDESTRIAN CROSSIN RES SHOULD PROVIDE SURFACE W MES OF ATTENUATION HAVE TAKE	IN ELEMEN IN ELEMEN	T(S) IDENTIFI CONSIDERED ER DRAWING ICE WITH THE THE DRAINA HEAD DATUM IRISH WATER TAGE TO CON THE SIZE, NU FINISHED SUF PROPOSED K CH SHALL BE DSSIBLE. WHE QUIRED. NUM AST ONE GUL LITY TREATM	ED IN THE TITL INDICATIVE OF S AND REPORT GREATER DUE GREATER DUE GE DESIGN BA M). SURVEY GR . PHYSICAL DR IFIRM DETAILS JMBER, DEPTH RFACES. ERBLINE WILL RELOCATED A GE ADDITIONA IBER AND SPACE LLY TO BE PRO ENT.	E BOX. NLY. TS. BLIN ASIS RID AND AINAGE OF , AND BE T THE L CING TO VIDED
ALL C A Combined network combined network 1. THIS ALL C 2. THIS 3. STOR REGIN C. EXIST C. EXIST	DRAWING IS DRAWING IS DRAWING IS DRAWING IS DRAWING IS DRAWING IS DRAWING IS DRAWING IS RIMWATER DR ONAL CODE (DRAWING IS RIMWATER DR ONAL CODE (DR ONAL CODE (ONLY TO BE USED FOR THE DESIGN MATION SHOWN ON THE DRAWING TO BE READ IN CONJUNCTION WIT ANAGE TO BE CONSTRUCTED IN A OF PRACTICE FOR DRAINAGE WOR BUSCONNECTS. N METRES ABOVE ORDNANCE DAT S ARE IN IRISH TRANSVERSE MERC GE NETWORK IS BASED ON RECOR- MIGHT BE REQUIRED AT DETAILED GE NETWORK ALONG THE ROUTE IN F EACH DRAINAGE ELEMENT. LE COVERS SHALL BE ADJUSTED T GULLIES THAT ARE NOT ADJACEN EPLACED BY NARROW PROFILE GU KERBLINE. CONNECTIONS TO BE MAINTAINED OURING DETAILED DESIGN. ALL BE PROVIDED AT LOW POINTS STREAM OF PEDESTRIAN CROSSIN RES SHOULD PROVIDE SURFACE WA MES OF ATTENUATION HAVE TAKEN	IN ELEMEN IN ELEMEN	T(S) IDENTIFI CONSIDERED ER DRAWING ICE WITH THE THE DRAINA HEAD DATUM IRISH WATER TAGE TO CON THE SIZE, NU FINISHED SUF PROPOSED K CH SHALL BE DSSIBLE. WHE QUIRED. NUM AST ONE GUL LITY TREATM	ED IN THE TITL INDICATIVE OF S AND REPORT GREATER DUE GREATER DUE GE DESIGN BA M). SURVEY GR . PHYSICAL DR IFIRM DETAILS JMBER, DEPTH RFACES. ERBLINE WILL RELOCATED A GE ADDITIONA IBER AND SPACE LLY TO BE PRO ENT.	E BOX. NLY. TS. BLIN ASIS RID AND AINAGE OF , AND BE T THE L CING TO VIDED
ALL C A Combined network combined network 1. THIS ALL C 2. THIS 3. STOR REGIN C. EXIST C. EXIST	DRAWING IS DRAWING IS DRAWING IS DRAWING IS DRAWING IS DRAWING IS DRAWING IS DRAWING IS RIMWATER DR ONAL CODE (DRAWING IS RIMWATER DR ONAL CODE (DR TO C DI STR ONAL CODE (DR	ONLY TO BE USED FOR THE DESIGNATION SHOWN ON THE DRAWING TO BE READ IN CONJUNCTION WITT AINAGE TO BE CONSTRUCTED IN A DF PRACTICE FOR DRAINAGE WOR BUSCONNECTS. N METRES ABOVE ORDNANCE DAT S ARE IN IRISH TRANSVERSE MERG GE NETWORK IS BASED ON RECOR MIGHT BE REQUIRED AT DETAILED GE NETWORK ALONG THE ROUTE IN F EACH DRAINAGE ELEMENT. LE COVERS SHALL BE ADJUSTED T GULLIES THAT ARE NOT ADJACEN EPLACED BY NARROW PROFILE GU KERBLINE. CONNECTIONS TO BE MAINTAINED DURING DETAILED DESIGN. ALL BE PROVIDED AT LOW POINTS BTREAM OF PEDESTRIAN CROSSIN RES SHOULD PROVIDE SURFACE WI MES OF ATTENUATION HAVE TAKE CONNECTIONS TO BE MAINTAINED DURING DETAILED DESIGN.	IN ELEMEN IN ELEMEN IS TO BE IS TO THE IS TO T	T(S) IDENTIFI CONSIDERED ER DRAWING ICE WITH THE THE DRAINA HEAD DATUM IRISH WATER TAGE TO CON THE SIZE, NU FINISHED SUF PROPOSED K CH SHALL BE OSSIBLE. WHE QUIRED. NUW AST ONE GUL LITY TREATM COEFFICIEN	ED IN THE TITL INDICATIVE OF S AND REPORT GREATER DUE GREATER DUE GE DESIGN BA M). SURVEY GR IFIRM DETAILS JMBER, DEPTH RFACES. ERBLINE WILL RELOCATED A READDITIONA IBER AND SPACE LLY TO BE PRO ENT.	E BOX. NLY. TS. BLIN ASIS RID AND AINAGE OF , AND BE T THE L CING TO VIDED
ALL C A Combined network combined network 1. THIS ALL C 2. THIS 3. STOR REGIN C. EXIST C. EXIST	DRAWING IS DRAWING IS DRAWING IS DRAWING IS DRAWING IS DRAWING IS DRAWING IS DRAWING IS DRAWING IS RIGATIONG IS RIGATIONG IS RIGATION ETC. OF DRAWING IS RIGATION ETC. OF DING DRAINA STIGATION ETC. OF DING BANNO TING DRAINA STIGATION ETC. OF DING BANNO STIGATION ETC	ONLY TO BE USED FOR THE DESIGN MATION SHOWN ON THE DRAWING TO BE READ IN CONJUNCTION WIT AINAGE TO BE CONSTRUCTED IN A DF PRACTICE FOR DRAINAGE WOR BUSCONNECTS. N METRES ABOVE ORDNANCE DAT S ARE IN IRISH TRANSVERSE MERG GE NETWORK IS BASED ON RECOP MIGHT BE REQUIRED AT DETAILED GE NETWORK ALONG THE ROUTE IN F EACH DRAINAGE ELEMENT. LE COVERS SHALL BE ADJUSTED T GULLIES THAT ARE NOT ADJACEN EPLACED BY NARROW PROFILE GU KERBLINE. CONNECTIONS TO BE MAINTAINED QUIRED NEW CONNECTIONS MAY A DURING DETAILED DESIGN. ALL BE PROVIDED AT LOW POINTS STREAM OF PEDESTRIAN CROSSIN RES SHOULD PROVIDE SURFACE W MES OF ATTENUATION HAVE TAKEN	AN ELEMEN S STOBE H ALL OTH ACCORDAN KS AND/OF UM (MALIN CATOR. DESIGN ST NCLUDING O MATCH F IT TO THE LLIES WHIC WHERE PC LSO BE RE AND AT LE GS. ATER QUA N RUN OFF ECTS DI	T(S) IDENTIFI CONSIDERED ER DRAWING ICE WITH THE THE DRAINA HEAD DATUM IRISH WATER TAGE TO CON THE SIZE, NU FINISHED SUF PROPOSED K CH SHALL BE DSSIBLE. WHE QUIRED. NUW AST ONE GUL LITY TREATM COEFFICIEN	ED IN THE TITL INDICATIVE OF S AND REPORT GREATER DUR GE DESIGN BA M). SURVEY GR . PHYSICAL DR IFIRM DETAILS JMBER, DEPTH RFACES. ERBLINE WILL RELOCATED A ERBLINE WILL RELOCATED A ERBLINE WILL RELOCATED A ERBLINE WILL RELOCATED A ERBLINE WILL RELOCATED A ERBLINE WILL RELOCATED A ERBLINE WILL TO BE PRO ENT. T OF SURFACE	E BOX. NLY. TS. BLIN ASIS RID AND AINAGE OF , AND BE T THE L CING TO VIDED
ALL C A Combined network combined network 1. THIS ALL C 2. THIS 3. STOR REGIN C. EXIST C. EXIST	DRAWING IS DRAWING IS DRAWING IS DRAWING IS DRAWING IS DRAWING IS DRAWING IS DRAWING IS DRAWING IS RIGATIONG IS RIGATIONG IS RIGATION ETC. OF DRAWING IS RIGATION ETC. OF DING DRAINA STIGATION ETC. OF DING BANNO TING DRAINA STIGATION ETC. OF DING BANNO STIGATION ETC	ONLY TO BE USED FOR THE DESIG MATION SHOWN ON THE DRAWING TO BE READ IN CONJUNCTION WIT ANAGE TO BE CONSTRUCTED IN A DF PRACTICE FOR DRAINAGE WOR BUSCONNECTS. N METRES ABOVE ORDNANCE DAT S ARE IN IRISH TRANSVERSE MERG GE NETWORK IS BASED ON RECOF MIGHT BE REQUIRED AT DETAILED GE NETWORK ALONG THE ROUTED F EACH DRAINAGE ELEMENT. LE COVERS SHALL BE ADJUSTED T BOULLIES THAT ARE NOT ADJACEN FLACED BY NARROW PROFILE GU KERBLINE. CONNECTIONS TO BE MAINTAINED WIRED NEW CONNECTIONS MAY A DURING DETAILED DESIGN. ALL BE PROVIDED AT LOW POINTS STREAM OF PEDESTRIAN CROSSIN RES SHOULD PROVIDE SURFACE W MES OF ATTENUATION HAVE TAKED CONNECTIONS TO BE MAINTAINED WES OF ATTENUATION HAVE TAKED BENERATE TENUATION	AN ELEMEN S STOBE H ALL OTH ACCORDAN KS AND/OF UM (MALIN CATOR. DESIGN ST NCLUDING O MATCH F IT TO THE LLIES WHIC WHERE PC LSO BE RE AND AT LE GS. ATER QUA N RUN OFF ECTS DI	T(S) IDENTIFI CONSIDERED ER DRAWING ICE WITH THE THE DRAINA HEAD DATUM IRISH WATER TAGE TO CON THE SIZE, NU FINISHED SUF PROPOSED K CH SHALL BE DSSIBLE. WHE QUIRED. NUW AST ONE GUL LITY TREATM COEFFICIEN	ED IN THE TITL INDICATIVE OF S AND REPORT GREATER DUR GE DESIGN BA M). SURVEY GR . PHYSICAL DR IFIRM DETAILS JMBER, DEPTH RFACES. ERBLINE WILL RELOCATED A ERBLINE WILL RELOCATED A ERBLINE WILL RELOCATED A ERBLINE WILL RELOCATED A ERBLINE WILL RELOCATED A ERBLINE WILL RELOCATED A ERBLINE WILL TO BE PRO ENT. T OF SURFACE	E BOX. NLY. TS. BLIN ASIS RID AND AINAGE OF , AND BE T THE L CING TO VIDED
ed atrol es a combined network combined network combined network combined network combined network combined network combined network all all all all all all all al	DRAWING IS DRAWING IS DRAWING IS DRAWING IS DRAWING IS DRAWING IS DRAWING IS DRAWING IS RIGATIONS I CORDINATE DRAWING IS RIGATIONS I CORDINATE TING DRAINA STIGATIONS I TING DRAINA STIGATIONS I CORDINATE DRAWING IS RIGATIONS I CORDINATE DRAWING IS RIGATIONS I CORDINATE DIS ARE REC DISED ROAD TING GULLY OF SUDS FEATUR DISED ROAD TING GULLY OF SUDS FEATUR SUDS FEATUR	ONLY TO BE USED FOR THE DESIG MATION SHOWN ON THE DRAWING TO BE READ IN CONJUNCTION WIT ANAGE TO BE CONSTRUCTED IN A DF PRACTICE FOR DRAINAGE WOR BUSCONNECTS. N METRES ABOVE ORDNANCE DAT S ARE IN IRISH TRANSVERSE MERG GE NETWORK IS BASED ON RECOF MIGHT BE REQUIRED AT DETAILED GE NETWORK ALONG THE ROUTED F EACH DRAINAGE ELEMENT. LE COVERS SHALL BE ADJUSTED T BOULLIES THAT ARE NOT ADJACEN FLACED BY NARROW PROFILE GU KERBLINE. CONNECTIONS TO BE MAINTAINED WIRED NEW CONNECTIONS MAY A DURING DETAILED DESIGN. ALL BE PROVIDED AT LOW POINTS STREAM OF PEDESTRIAN CROSSIN RES SHOULD PROVIDE SURFACE W MES OF ATTENUATION HAVE TAKED CONNECTIONS TO BE MAINTAINED WES OF ATTENUATION HAVE TAKED BENERATE TENUATION	AN ELEMEN S IS TO BE AN ELEMEN S IS TO BE H ALL OTH ACCORDAN KS AND/OF UM (MALIN CATOR. DESIGN ST NCLUDING O MATCH F IT TO THE I LLIES WHICH WHERE PC LSO BE RE AND AT LE GS. ATER QUA N RUN OFF ECTS DI INFRAS Y CENTRE	T(S) IDENTIFI CONSIDERED ER DRAWING CE WITH THE THE DRAINA HEAD DATUM IRISH WATER TAGE TO CON THE SIZE, NU FINISHED SUF PROPOSED K CH SHALL BE DSSIBLE. WHE QUIRED. NUW AST ONE GUL LITY TREATM COEFFICIEN	ED IN THE TITL INDICATIVE OF S AND REPORT GREATER DUE GREATER DUE GREATER DUE M). SURVEY GR . PHYSICAL DR IFIRM DETAILS JMBER, DEPTH RFACES. ERBLINE WILL RELOCATED A BER AND SPACE LY TO BE PRO INT. T OF SURFACE ENT. T OF SURFACE	A BOX. NLY. TS. BLIN ASIS RID AND AINAGE OF , AND BE T THE L CING TO VIDED SS INTO
ALL C A Combined network combined network 1. THIS ALL C 2. THIS 3. STOR REGIN C. EXIST C. EXIST	DRAWING IS DRAWING IS DRAWING IS DRAWING IS DRAWING IS DRAWING IS DRAWING IS DRAWING IS RIGATIONS I CORDINATE DRAWING IS RIGATIONS I CORDINATE TING DRAINA STIGATIONS I TING DRAINA STIGATIONS I CORDINATE DRAWING IS RIGATIONS I CORDINATE DRAWING IS RIGATIONS I CORDINATE DIS ARE REC DISED ROAD TING GULLY OF SUDS FEATUR DISED ROAD TING GULLY OF SUDS FEATUR SUDS FEATUR	ONLY TO BE USED FOR THE DESIGN MATION SHOWN ON THE DRAWING TO BE READ IN CONJUNCTION WIT AINAGE TO BE CONSTRUCTED IN A DF PRACTICE FOR DRAINAGE WOR BUSCONNECTS. N METRES ABOVE ORDNANCE DAT S ARE IN IRISH TRANSVERSE MERG GE NETWORK IS BASED ON RECOF MIGHT BE REQUIRED AT DETAILED GE NETWORK ALONG THE ROUTE IN F EACH DRAINAGE ELEMENT. LE COVERS SHALL BE ADJUSTED T S GULLIES THAT ARE NOT ADJACEN F EACH DRAINAGE ELEMENT. LE COVERS SHALL BE ADJUSTED T S GULLIES THAT ARE NOT ADJACEN F EACH DRAINAGE ELEMENT. LE COVERS SHALL BE ADJUSTED T S GULLIES THAT ARE NOT ADJACEN F EACH DRAINAGE ELEMENT. LE COVERS SHALL BE ADJUSTED T S GULLIES THAT ARE NOT ADJACEN F EACH DRAINAGE ELEMENT. LE COVERS SHALL BE ADJUSTED T S GULLIES THAT ARE NOT ADJACEN F EACH DRAINAGE ELEMENT. LE COVERS SHALL BE ADJUSTED T S GULLIES THAT ARE NOT ADJACEN F EACH DRAINAGE ELEMENT. LE COVERS SHALL BE ADJUSTED T S GULLIES THAT ARE NOT ADJACEN F EACH DRAINAGE ELEMENT. LE COVERS SHALL BE ADJUSTED T S GULLIES THAT ARE NOT ADJACEN F EACH DRAINAGE ELEMENT. LE COVERS SHALL BE ADJUSTED T S GULLIES THAT ARE NOT ADJACEN F EACH DRAINAGE ELEMENT. LE COVERS SHALL BE ADJUSTED T S GULLIES THAT ARE NOT ADJACEN F EACH DRAINAGE ELEMENT. LE COVERS SHALL BE ADJUSTED T S GULLIES THAT ARE NOT ADJACEN F EACH DRAINAGE ELEMENT. LE COVERS SHALL BE ADJUSTED T S GULLIES THAT ARE NOT ADJACEN S TREAM OF PEDESTRIAN CROSSIN RES SHOULD PROVIDE SURFACE WE MES OF ATTENUATION HAVE TAKEN S CORE BUS CORRIDORS INTE INTER BUSCONN CORE BUS CORRIDORS INTER SURFACE INTER SAME AND	AN ELEMEN S IS TO BE AN ELEMEN S IS TO BE H ALL OTH ACCORDAN KS AND/OF UM (MALIN CATOR. DESIGN ST NCLUDING O MATCH F IT TO THE I LLIES WHICH WHERE PC LSO BE RE AND AT LE GS. ATER QUA N RUN OFF ECTS DI INFRAS Y CENTRE	T(S) IDENTIFI CONSIDERED ER DRAWING CE WITH THE THE DRAINA HEAD DATUM IRISH WATER TAGE TO CON THE SIZE, NU FINISHED SUF PROPOSED K CH SHALL BE DSSIBLE. WHE QUIRED. NUW AST ONE GUL LITY TREATM COEFFICIEN	ED IN THE TITL INDICATIVE OF S AND REPORT GREATER DUR GE DESIGN BA M). SURVEY GR IFIRM DETAILS JMBER, DEPTH RFACES. ERBLINE WILL RELOCATED A BER AND SPACE LY TO BE PRO INT. T OF SURFACE ENT. T OF SURFACE	A BOX. NLY. TS. BLIN ASIS RID AND AINAGE OF , AND BE T THE L CING TO VIDED SS INTO



DO NOT SCALE USE FIGURED DIMENSIONS ONLY

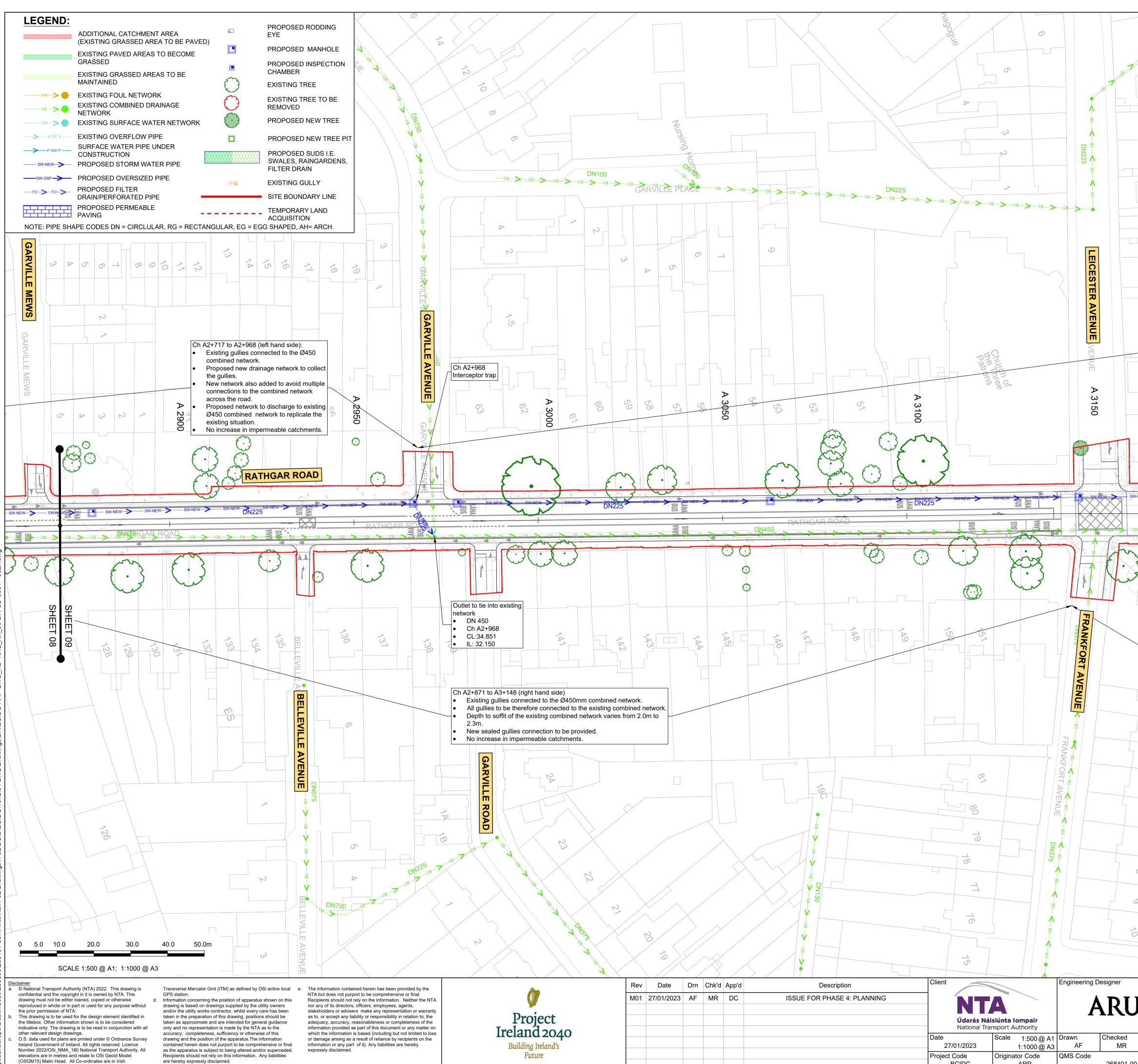
M01 BCIDC-ARP-DNG RD-1012 XX 00-DR-CD-0006 06 of 37 Α



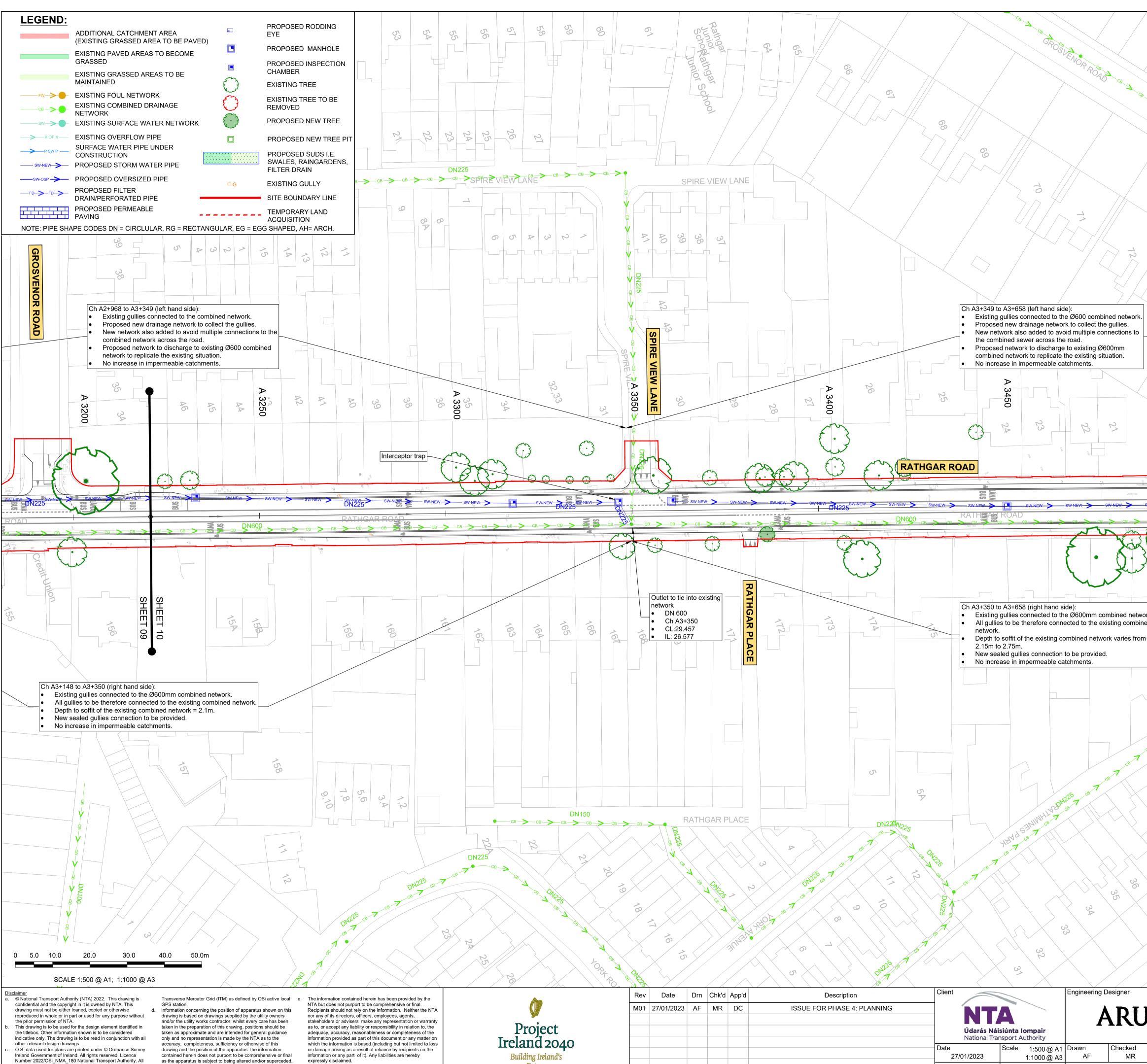




	Rev	Date	Drn	Chk'd	App'd	Description					Engineering [Designer	
	M01	27/01/2023	AF	MR	DC	ISSUE FOR PHASE 4: PLANNING] *				Å	DII	D
							_				F	\KU	ľ
`								Údarás Náis National Trar					
)							Date 27/0)1/2023	Scale	1:500@A1 1:1000@A3		Checked MR	Appr
							Project C B	ode CIDC	Origina	tor Code ARP	QMS Code	268401-00	
								DO NOT	SCAL	E USE FIGU	JRED DIME	NSIONS ONI	LY



					1003134 00 100 100 100 100 100 100 100 100 100	Ch A2+968 to A3+349 (left hand side): Ch A2+968 to A3+349 (left hand side): Eh A2+968 to A3+349 (left hand side): Eh A2+968 to A3+349 (left hand side): Existing guiles connected to the combined network. Proposed network to collect the guilles. Network side solded to avoid multiple connections to the combined network to collect the guilles. Proposed network to resisting globo combined network to replicate the existing globo combined network to replicate the existing globo combined Proposed network to collect the guilles. Proposed network to replicate the existing globo combined Proposed network to replicate the existing
		BUS Sna			****	
			BO FRANKFORT AVENUE BO FRANKFORT AVENUE BO FRANKFORT AVENUE BO BO FRANKFORT AVENUE BO BO BO FRANKFORT AVENUE BO BO FRANKFORT AVENUE BO BO FRANKFORT AVENUE BO BO FRANKFORT AVENUE BO FRANKFORT BO FR		ALL C 2. THIS 3. STOF REGIO REPC 4. ALL L ALL C 5. EXIST LOCA 6. EXIST 7. ALL T REMC 9. 2 No. IMME 10. ALL S 11. PROF CONS ABBRE ADR: ALL	And the second secon
Date Drn Chk'd App'd Description 01/2023 AF MR DC ISSUE FOR PHASE 4: PLANNING	Client		Engineering	Designer		Programme Title BUSCONNECTS DUBLIN CORE BUS CORRIDORS INFRASTRUCTURE WORKS
Image: Constraint of the second sec	Údarás Náis National Trar Date 27/01/2023	Scale 1:500 @ A1 1:1000 @ A3 Originator Code ARP	Drawn	Checked MR 268401-00	Approved DC	Drawing Title TEMPLEOGUE / RATHFARNHAM TO CITY CENTRE CORE BUS CORRIDOR SCHEME PROPOSED SURFACE WATER DRAINAGE WORKS Drawing File Name BCIDC-ARP-DNG_RD-1012_XX_00-DR-CD-0009 09 of 37 A M01



elevations are in metres and relate to OSi Geoid Model

(OSGM15) Malin Head. All Co-ordinates are in Irish

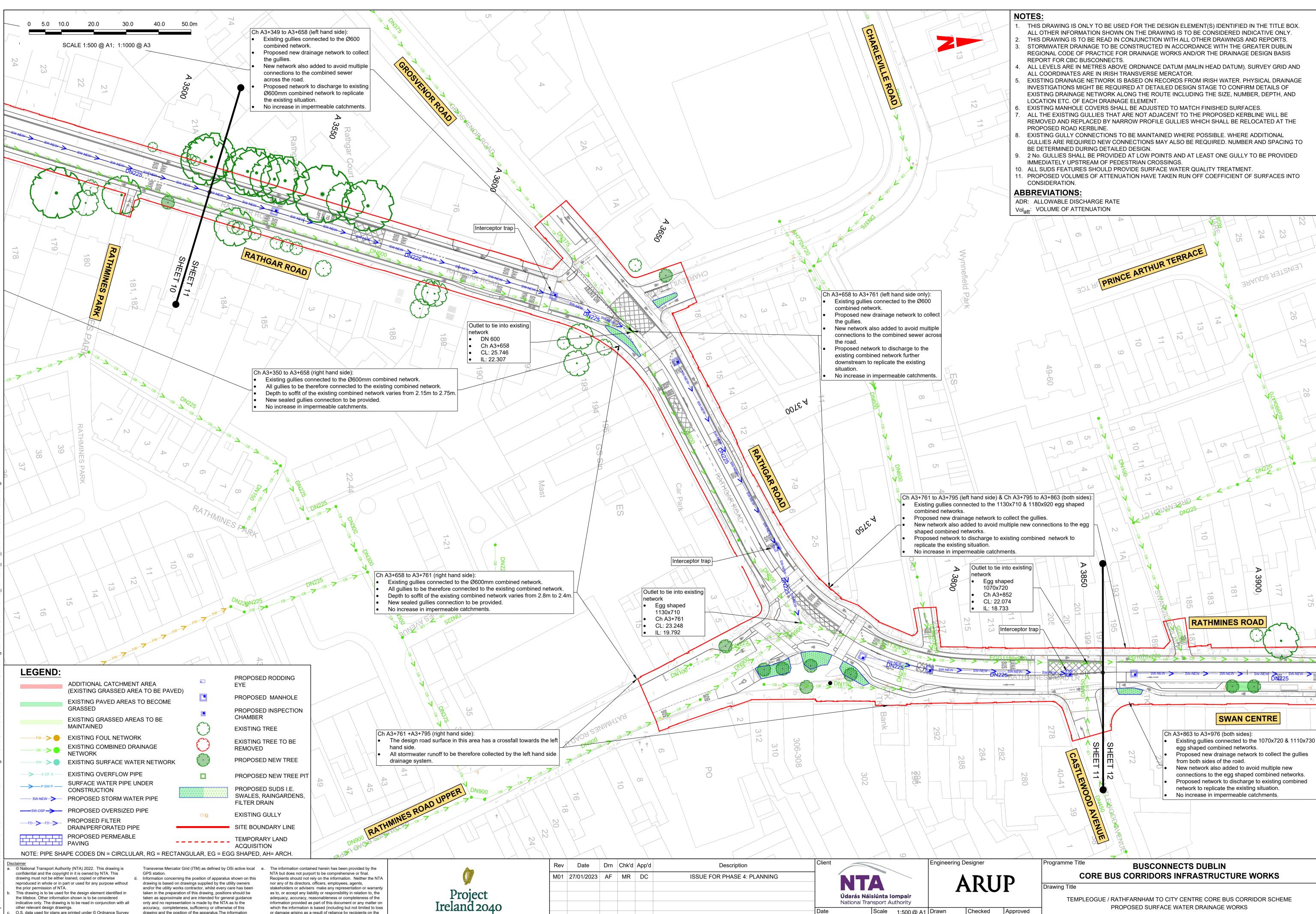
Recipients should not rely on this information. Any liabilities

are hereby expressly disclaimed.

Building Ireland' Future

	Rev	Date	Drn	Chk'd	App'd	Description	Client		Engineering Designer					
	M01	27/01/2023	AF	MR	DC	ISSUE FOR PHASE 4: PLANNING				DIT	n			
								A	F	IKU	ľ			
`								l áisiúnta Iompair ransport Authority						
)							Date 27/01/2023	Scale 1:500@A1 1:1000@A3		Checked MR	Appr			
							Project Code BCIDC	Originator Code ARP	QMS Code	268401-00				
							DO NO	OT SCALE USE FIG	URED DIME	NSIONS ONI	Y			

	/	2		\searrow						
\rightarrow		13								
	/		\Box	>	\nearrow					
				6			\rightarrow	\wedge		
				\checkmark	0	K K		7		
\checkmark	\searrow	_	/		z L			1		
^{C8} 2	DN37	5					p		\neg	
		CB						Z		
		C _B							7	
			C8 2		$\langle \rangle$	/		-		
				^{C8}						
		/			C8					
						C8				5
					\searrow	C8 3				
			/	/			^{C8}			
\mathcal{A}	\ \						C8 2	DN375		
								G	C8 1	
\sim		TA			\searrow				SVEN	OR ROAD
_ /	/	$\langle \rangle$, /~	75		\wedge				RROA
			$\langle \rangle$	······································	$// \setminus$					nor
					$ \rangle$	X				
		₽			$\neg \downarrow$		A 3550			
		3500	\backslash						7	
		0				R	1 ton			
		27				ating		ount	-	
			ANT	~~~~~~~~~~~~~~~~~~~~~~~~~~~~~~~~~~~~~~~	ACK A	La for	$\langle \cdot \rangle$	Mr.		
/	tros	F	257	XY-	.F.R	5.8	5 .	$\langle \langle \rangle$	•	Š.
TAC B	(i)								5	
SW NEW >								W NEW		
	25	SNB	RCR=	RA	HIGAR R					600 свсв
			-					<u>-CB</u> <u>CB</u>		
			2		(6) (<u>св</u> свсв	écož d ^é	
	P	20. ()	-0						≴®≊ p [±]	
	P	«o. ()				RATHGA	R ROAD		\$00 [%] 0 [%]	
			S	S		RATHGA	R ROAD		500 2 0 ²	
			SHEE	SHEE	F	RATHGA	R ROAD		2 >	
rk.	DATH		EET		F					
rk.	BATHMINI	100	Щ. П	ÉЩ			R ROAD		2 1	
	ES	181,182	EET							
	ES P	181, 182	EET						2 1	
	ES	181, 182	EET							
	ES PARK	187 182	EET						\$m ² 0 ⁵	
	ES PARK ES PAR		EET						2 1	
	ES PARK ES PAR		EET		18				2 1	
CB 7 CB	ES PARK ES PARK		EET 10	ET 11					2 1 2	
CB CB	ES PARK ES PARK		S ONLY TO		DN225	DESIGN EL	EMENT(S) ID		I THE TITL	
08 NO 1. 2.	ES PARK CS PARK	DRAWING IS DRAWING IS DRAWING IS	S ONLY TO PRMATION S TO BE R	D BE USEI SHOWN C	DN225 D FOR THE DN THE DR DNJUNCTIC	DESIGN EL AWING IS T DN WITH ALI	EMENT(S) IDI O BE CONSIE - OTHER DRA		THE TITL CATIVE OI D REPOR	NLY. TS.
CB CB NO 1. 2. 3.	ES PARK IS PARK TES THIS ALL C THIS STOR REGIO	DRAWING IS DRAWING IS DTHER INFO DRAWING IS MWATER D DNAL CODE	S ONLY TO RMATION S TO BE RI RAINAGE	DBE USEE SHOWN C EAD IN CO TO BE CC TICE FOR	DN225 DFOR THE DN THE DR DNJUNCTIC DNSTRUCTE	DESIGN EL AWING IS T DN WITH ALI ED IN ACCO	EMENT(S) IDI O BE CONSIL	ENTIFIED IN DERED INDI AWINGS AN TH THE GRE	THE TITL CATIVE O D REPOR EATER DU	NLY. TS. BLIN
CB CB NO 1. 2. 3. 4.	ES PARK ES PAR	DRAWING IS DRAWING IS DRAWING IS DRAWING IS MWATER D DNAL CODE RT FOR CB EVELS ARE	S ONLY TO RMATION S TO BE RI RAINAGE OF PRAC C BUSCON IN METRE	DBE USEE SHOWN C EAD IN CO TO BE CO TICE FOR NNECTS. ES ABOVE	DN225 DFOR THE DNJUNCTIC DNSTRUCTE DRAINAGE ORDNANC	DESIGN EL AWING IS T DN WITH ALI ED IN ACCO E WORKS AI CE DATUM (I	EMENT(S) ID O BE CONSIL O THER DRA RDANCE WIT ND/OR THE D	ENTIFIED IN DERED INDI AWINGS AN TH THE GRE PRAINAGE I	N THE TITL CATIVE OI D REPOR EATER DU DESIGN BA	NLY. TS. BLIN ASIS
08 NO 1. 2. 3. 4. 5.	ES PARK ES PAR	DRAWING IS DRAWING IS DRAWING IS DRAWING IS MWATER D DNAL CODE RT FOR CB EVELS ARE OORDINAT ING DRAIN	S ONLY TO PRMATION S TO BE RI RAINAGE OF PRAC C BUSCON IN METRE ES ARE IN AGE NETV	D BE USEL SHOWN C EAD IN CO TO BE CC TICE FOR NECTS. ES ABOVE IRISH TR VORK IS B	DN225 DFOR THE DNJUNCTIO DNSTRUCTE DRAINAGE ORDNANC ANSVERSE BASED ON F	DESIGN EL AWING IS T DN WITH ALI ED IN ACCO E WORKS AI CE DATUM (I E MERCATO RECORDS F	EMENT(S) IDI O BE CONSIE O THER DRA RDANCE WIT ND/OR THE D WALIN HEAD R. ROM IRISH V	ENTIFIED IN DERED INDI AWINGS AN TH THE GRE PRAINAGE I DATUM). SI JATER. PHY	N THE TITL CATIVE OI D REPOR EATER DUI DESIGN BA JRVEY GR (SICAL DR	NLY. TS. BLIN ASIS RID AND AINAGE
NO 1. 2. 3. 4. 5.	ES PARK ES PAR	DRAWING IS DRAWING IS DTHER INFO DRAWING IS MWATER D DNAL CODE RT FOR CB EVELS ARE OORDINAT ING DRAIN/ STIGATIONS ING DRAIN/	S ONLY TO RMATION S TO BE RI RAINAGE OF PRAC C BUSCOM IN METRE ES ARE IN AGE NETW S MIGHT BE AGE NETW	D BE USEE SHOWN C EAD IN CO TO BE CC TICE FOR NECTS. ES ABOVE IRISH TR VORK IS B E REQUIR VORK ALC	DN225 DFOR THE DN THE DR DNJUNCTIC DNSTRUCTE DRAINAGE CORDNANCE ANSVERSE DASED ON F ED AT DET DNG THE RC	DESIGN EL AWING IS T DN WITH ALI ED IN ACCO E WORKS AI CE DATUM (I E MERCATO RECORDS F TAILED DESI OUTE INCLU	EMENT(S) ID O BE CONSIL O THER DRA RDANCE WIT ND/OR THE D MALIN HEAD R.	ENTIFIED IN DERED INDI AWINGS AN TH THE GRE DRAINAGE D DATUM). SU JATER. PHY D CONFIRM	A THE TITL CATIVE OI D REPOR EATER DUI DESIGN BA JRVEY GR YSICAL DR 1 DETAILS	NLY. TS. BLIN ASIS RID AND AINAGE OF
CR NO 1. 2. 3. 4. 5. 6.	ES PARK ES PAR	DRAWING IS DRAWING IS DRAWING IS DRAWING IS MWATER D DNAL CODE RT FOR CB EVELS ARE OORDINAT ING DRAIN/ STIGATIONS TING DRAIN/ TION ETC. (ING MANHO	S ONLY TO RMATION S TO BE RI RAINAGE OF PRAC C BUSCOM IN METRE ES ARE IN AGE NETW S MIGHT BE AGE NETW DF EACH I DLE COVE	D BE USEI SHOWN C EAD IN CC TO BE CC TICE FOR NNECTS. ES ABOVE IRISH TR VORK IS B E REQUIR VORK ALC DRAINAGE RS SHALL	DN225 DFOR THE DNJUNCTIC DNJUNCTIC DNJUNCTIC DNSTRUCTE DRAINAGE ASED ON F ED AT DET DIG THE RO ELEMENT BE ADJUS	DESIGN EL AWING IS T DN WITH ALI ED IN ACCO E WORKS AI CE DATUM (I E MERCATO RECORDS F AILED DESI OUTE INCLU STED TO MA	EMENT(S) IDI O BE CONSIL O THER DRA RDANCE WIT ND/OR THE D MALIN HEAD R. ROM IRISH V GN STAGE T	ENTIFIED IN DERED INDI AWINGS AN TH THE GRE PRAINAGE I DATUM). SI O CONFIRM ZE, NUMBE ED SURFAC	N THE TITL CATIVE OI D REPOR EATER DUI DESIGN BA JRVEY GR VSICAL DR VSICAL DR M DETAILS ER, DEPTH ES.	NLY. TS. BLIN ASIS RID AND AINAGE OF , AND
NO 1. 2. 3. 4. 5. 6 . 7.	ES PARK ES PAR	B DRAWING IS DRAWING IS DTHER INFO DRAWING IS MWATER D DNAL CODE RT FOR CB EVELS ARE OORDINAT ING DRAINA TIGATIONS	S ONLY TO PRMATION S TO BE RI RAINAGE OF PRAC C BUSCOM IN METRE ES ARE IN AGE NETW DF EACH ID DIE COVE IG GULLIES REPLACED D KERBLIN	D BE USEL SHOWN C EAD IN CO TO BE CC TICE FOR NECTS. ES ABOVE IRISH TR VORK IS B E REQUIR VORK ALC DRAINAGE RS SHALL S THAT AL D BY NARE VE.	DN225 DFOR THE DNJUNCTIC DNSTRUCTE DRAINAGE CORDNANC ANSVERSE CORDNANCE CASED ON F ED AT DET DNG THE RO E ELEMENT BE ADJUS RE NOT AD ROW PROFI	DESIGN EL AWING IS T DN WITH ALI ED IN ACCO E WORKS AI CE DATUM (I E MERCATO RECORDS F AILED DESI OUTE INCLU STED TO MA DIACENT TO ILE GULLIES	EMENT(S) IDI O BE CONSIL O DHER DRA RDANCE WIT ND/OR THE D MALIN HEAD R. ROM IRISH V GN STAGE T JDING THE S TCH FINISHE THE PROPO S WHICH SHA	ENTIFIED IN DERED INDI AWINGS AN TH THE GRE DATUM). SU VATER. PHY O CONFIRM ZE, NUMBE ED SURFAC SED KERBI LL BE RELO	A THE TITL CATIVE OI D REPOR EATER DUI DESIGN BA JRVEY GR SICAL DR METAILS ER, DEPTH ES. LINE WILL DCATED A	NLY. TS. BLIN ASIS RID AND AINAGE OF , AND BE T THE
NO NO 1 . 2 . 3 . 4 . 5 . 6 . 7 . 8 .	ES PARK ES PAR	DRAWING IS DRAWING IS DHER INFO DRAWING IS MWATER D DNAL CODE RT FOR CB EVELS ARE OORDINAT ING DRAIN/ TION ETC. O ING MANHO HE EXISTIN OVED AND F OSED ROA ING GULLY IES ARE RE	S ONLY TO RMATION S TO BE RI RAINAGE OF PRAC C BUSCOM IN METRE ES ARE IN AGE NETW OF EACH ID DIE COVE IG GULLIES REPLACED D KERBLIN CONNECT QUIRED N	OBE USEE SHOWN C EAD IN CO TO BE CC TICE FOR NECTS. ES ABOVE IRISH TR VORK IS BE REQUIR VORK ALC DRAINAGE RS SHALL S THAT AL DY NARF NE. TIONS TO IEW CONN	DN225 DFOR THE DN THE DR DNJUNCTIC DN THE DR DNJUNCTIC DNSTRUCTE DRAINAGE CASED ON F ED AT DET DNG THE RC E LEMENT DRG THE RC E LEMENT	DESIGN EL AWING IS T DN WITH ALI ED IN ACCO E WORKS AI CE DATUM (I E MERCATO RECORDS F AILED DESI OUTE INCLU STED TO MA DJACENT TO ILE GULLIES AINED WHEI	EMENT(S) ID O BE CONSIL O THER DRA RDANCE WIT ND/OR THE D MALIN HEAD R. ROM IRISH V GN STAGE T JDING THE S JTCH FINISHE THE PROPO	ENTIFIED IN DERED INDI AWINGS AN TH THE GRE DATUM). SU VATER. PHY O CONFIRM ZE, NUMBE SED SURFAC SED KERBI LL BE RELO E. WHERE A	A THE TITL CATIVE OI D REPOR EATER DUI DESIGN BA JRVEY GR SICAL DR METAILS ER, DEPTH ES. INE WILL DCATED A ADDITIONA	NLY. TS. BLIN ASIS RID AND AINAGE OF , AND BE T THE
NO NO 1 . 2 . 3 . 4 . 5 . 6 . 7 . 8 . 9 .	ES PARK ES PAR	DRAWING IS DRAWING IS DRAWING IS DRAWING IS DRAWING IS MWATER D DNAL CODE RT FOR CB EVELS ARE OORDINAT ING DRAIN/ TION ETC. (ING MANHO HE EXISTIN DVED AND F OSED ROA ING GULLY IES ARE RE TERMINED GULLIES SH	S ONLY TO RMATION S TO BE RI RAINAGE OF PRAC C BUSCON IN METRE ES ARE IN AGE NETW S MIGHT BE AGE NETW DE EACH IN CONNECT QUIRED N DURING I HALL BE P	D BE USEI SHOWN C EAD IN CC TO BE CC TO BE CC TICE FOR NNECTS. ES ABOVE IRISH TR VORK ALC DRAINAGE RS SHALL S THAT AI DRAINAGE RS SHALL S THAT AI DEW CONN DETAILED ROVIDED	DN225 DFOR THE DNJUNCTIC DNJUNCTIC DNJUNCTIC DNJUNCTIC DNSTRUCTE DRAINAGE ASED ON F ED AT DET DED AT DET DE ADJUS RE NOT AD ROW PROFI BE MAINTA DESIGN. AT LOW PO	DESIGN EL AWING IS T DN WITH ALI ED IN ACCO E WORKS AI CE DATUM (I E MERCATO RECORDS F AILED DESI OUTE INCLU STED TO MA DJACENT TO ILE GULLIES AINED WHEI MAY ALSO E DINTS AND	EMENT(S) IDI O BE CONSIL O THER DRA RDANCE WIT ND/OR THE D MALIN HEAD R. ROM IRISH V GN STAGE T JDING THE SI TCH FINISHE THE PROPO S WHICH SHA RE POSSIBLE	ENTIFIED IN DERED INDI AWINGS AN TH THE GRE PRAINAGE I DATUM). SI VATER. PHY O CONFIRM ZE, NUMBE CD SURFAC SED KERBI LL BE RELO E. WHERE A D. NUMBER	N THE TITL CATIVE OI D REPOR EATER DUI DESIGN BA JRVEY GR (SICAL DR M DETAILS ER, DEPTH ES. INE WILL DCATED A ADDITIONA AND SPACE	NLY. TS. BLIN ASIS RID AND AINAGE OF , AND BE T THE L CING TO
NO NO 1 . 2 . 3 . 4 . 5 . 6 . 7 . 8 . 9 . 10 .	ES PARK TES: THIS ALL C THIS ALL C THIS STOR REGIO ALL L ALL C EXIST INVES EXIST ALL T REMC PROP EXIST GULL BE DE 2 No. IMMEI ALL S	DRAWING IS DRAWING IS DRAWING IS DRAWING IS DRAWING IS DNAL CODE RT FOR CB EVELS ARE OORDINAT ING DRAIN/ TION ETC. O ING MANHO HE EXISTIN DVED AND F OSED ROA ING GULLY IES ARE RE TERMINED GULLIES SH DIATELY UF UDS FEATU	S ONLY TO RMATION S TO BE RI RAINAGE OF PRAC C BUSCON IN METRE ES ARE IN AGE NETW S MIGHT BE AGE NETW OF EACH I DUE COVE IG GULLIES REPLACED D KERBLIN CONNECT QUIRED N DURING I FALL BE PI STREAM O JRES SHO	D BE USEL SHOWN C EAD IN CO TO BE CC TICE FOR NECTS. ES ABOVE IRISH TR VORK IS BE REQUIR VORK ALC DRAINAGE RS SHALL S THAT AI DE NARF VORK ALC DRAINAGE RS SHALL S THAT AI DE NARF VORK ALC DRAINAGE RS SHALL S THAT AI DE NARF VORK ALC DRAINAGE S COM DE NARF	DN225 DFOR THE DNJUNCTIO DNSTRUCTE DNJUNCTIO DNSTRUCTE DRAINAGE CORDNANC E DRAINAGE CORDNANC E DRAINAGE E DR	DESIGN EL AWING IS T DN WITH ALI ED IN ACCO E WORKS AI CE DATUM (I E MERCATO RECORDS F AILED DESI OUTE INCLU STED TO MA JACENT TO ILE GULLIES AINED WHEI MAY ALSO E OINTS AND OSSINGS. ACE WATEF	EMENT(S) IDI O BE CONSIL O DE CONSIL O THER DRA RDANCE WIT ND/OR THE D MALIN HEAD R. ROM IRISH V GN STAGE T JDING THE S TCH FINISHE THE PROPO S WHICH SHA RE POSSIBLE BE REQUIRED AT LEAST ON R QUALITY TE	ENTIFIED IN DERED INDI AWINGS AN TH THE GRE PRAINAGE I DATUM). SI VATER. PHY O CONFIRM ZE, NUMBE CONFIRM ZE, NUMBE CONFIRM ZE, NUMBE CONFIRM ZE, NUMBE CONFIRM ZE, NUMBE CONFIRM ZE, NUMBE CONFIRM ZE, NUMBE CONFIRM ZE, NUMBE CONFIRM ZE, NUMBER IE GULLY T REATMENT.	A THE TITL CATIVE OI D REPOR EATER DUI DESIGN BA JRVEY GR (SICAL DR (SICAL D	NLY. TS. BLIN ASIS ID AND AINAGE OF , AND BE T THE L CING TO VIDED
NO NO 1 2 3 4 5 6 7 8 9 10 11	ES PARK TES THIS ALL C THIS ALL C THIS ALL C EXIST LOCA EXIST LOCA EXIST CONS	DRAWING IS DRAWING IS DTHER INFO DRAWING IS MWATER D DNAL CODE RT FOR CB EVELS ARE OORDINAT ING DRAIN/ TION ETC. (ING DRAIN/ TION ETC. (ING MANHO HE EXISTIN OVED AND F OSED ROA ING GULLY IES ARE RE TERMINED GULLIES SH DIATELY UF UDS FEATL OSED VOLU SIDERATION	S ONLY TO RMATION S TO BE RI RAINAGE OF PRAC C BUSCON IN METRE ES ARE IN AGE NETW S MIGHT BE AGE NETW D EACH IN CONNECT QUIRED N DURING I ALL BE PI PSTREAM O JRES SHOU JMES OF A	D BE USEL SHOWN C EAD IN CO TO BE CC TICE FOR NECTS. ES ABOVE IRISH TR VORK IS BE REQUIR VORK ALC DRAINAGE RS SHALL S THAT AI DE NARF VORK ALC DRAINAGE RS SHALL S THAT AI DE NARF VORK ALC DRAINAGE RS SHALL S THAT AI DE NARF VORK ALC DRAINAGE S COM DE NARF	DN225 DFOR THE DNJUNCTIO DNSTRUCTE DNJUNCTIO DNSTRUCTE DRAINAGE CORDNANC E DRAINAGE CORDNANC E DRAINAGE E DR	DESIGN EL AWING IS T DN WITH ALI ED IN ACCO E WORKS AI CE DATUM (I E MERCATO RECORDS F AILED DESI OUTE INCLU STED TO MA JACENT TO ILE GULLIES AINED WHEI MAY ALSO E OINTS AND OSSINGS. ACE WATEF	EMENT(S) IDI O BE CONSIE L OTHER DRA RDANCE WIT ND/OR THE D MALIN HEAD R. ROM IRISH V GN STAGE T JDING THE SI TCH FINISHE THE PROPO S WHICH SHA RE POSSIBLE BE REQUIRE BE REQUIRE AT LEAST ON	ENTIFIED IN DERED INDI AWINGS AN TH THE GRE PRAINAGE I DATUM). SI VATER. PHY O CONFIRM ZE, NUMBE CONFIRM ZE, NUMBE CONFIRM ZE, NUMBE CONFIRM ZE, NUMBE CONFIRM ZE, NUMBE CONFIRM ZE, NUMBE CONFIRM ZE, NUMBE CONFIRM ZE, NUMBE CONFIRM ZE, NUMBER IE GULLY T REATMENT.	A THE TITL CATIVE OI D REPOR EATER DUI DESIGN BA JRVEY GR (SICAL DR (SICAL D	NLY. TS. BLIN ASIS ID AND AINAGE OF , AND BE T THE L CING TO VIDED
NO NO 1 2 3 4 5 6 7 8 9 10 11 AB	ES PARK TES THIS ALL C STOR REGIO ALL L ALL C EXIST LOCA EXIST LOCA EXIST ALL T REMC PROP EXIST GULL BE DE 2 No. IMMEI ALL S PROP CONS BRE	DRAWING IS DRAWING IS DIAL CODE RT FOR CB EVELS ARE OORDINAT ING DRAINA TION ETC. (TING MANHO HE EXISTIN DVED AND F OSED ROAL TING GULLY IES ARE RE TERMINED GULLIES SH DIATELY UF UDS FEATU OSED VOLU	S ONLY TO PRMATION S TO BE RI RAINAGE OF PRAC C BUSCOM IN METRE ES ARE IN AGE NETW DE COVE IS GULLIES AGE NETW DIE COVE IS GULLIES CONNECT QUIRED N DURING I HALL BE PI PSTREAM O JMES OF A I. S:	D BE USEI SHOWN C EAD IN CO TO BE CC TICE FOR NNECTS. ES ABOVE IRISH TR VORK IS B E REQUIR VORK ALC DRAINAGE RS SHALL S THAT AI D BY NARF NE. TIONS TO IEW CONN DETAILED ROVIDED OF PEDES ULD PROVA	DN225 DFOR THE DNJUNCTIO DNSTRUCTE DNJUNCTIO DNSTRUCTE DRAINAGE CORDNANC E DRAINAGE CORDNANC E DRAINAGE E DR	DESIGN EL AWING IS T DN WITH ALI ED IN ACCO E WORKS AI CE DATUM (I E MERCATO RECORDS F AILED DESI OUTE INCLU STED TO MA JACENT TO ILE GULLIES AINED WHEI MAY ALSO E OINTS AND OSSINGS. ACE WATEF	EMENT(S) IDI O BE CONSIL O DE CONSIL O THER DRA RDANCE WIT ND/OR THE D MALIN HEAD R. ROM IRISH V GN STAGE T JDING THE S TCH FINISHE THE PROPO S WHICH SHA RE POSSIBLE BE REQUIRED AT LEAST ON R QUALITY TE	ENTIFIED IN DERED INDI AWINGS AN TH THE GRE PRAINAGE I DATUM). SI VATER. PHY O CONFIRM ZE, NUMBE CONFIRM ZE, NUMBE CONFIRM ZE, NUMBE CONFIRM ZE, NUMBE CONFIRM ZE, NUMBE CONFIRM ZE, NUMBE CONFIRM ZE, NUMBE CONFIRM ZE, NUMBE CONFIRM ZE, NUMBER IE GULLY T REATMENT.	A THE TITL CATIVE OI D REPOR EATER DUI DESIGN BA JRVEY GR (SICAL DR (SICAL D	NLY. TS. BLIN ASIS ID AND AINAGE OF , AND BE T THE L CING TO VIDED
NO 1. 2. 3. 4. 5. 6. 7. 8. 9. 10. 11. AB ADF	ES PARK TES THIS ALL C STOR REGIO ALL L ALL C EXIST ALL C EXIST	DRAWING IS DRAWING IS DRAWING IS DHER INFO DRAWING IS MWATER D DNAL CODE RT FOR CB EVELS ARE OORDINAT ING DRAIN/ TION ETC. O ING MANHO HE EXISTIN OVED AND F OSED ROAL ING GULLY IES ARE RE TERMINED GULLIES SH DIATELY UF UDS FEATLO SED VOLUS IDERATION VIATION OWABLE D DUME OF A	S ONLY TO PRMATION S TO BE RI RAINAGE OF PRAC C BUSCOM IN METRE ES ARE IN AGE NETW OF EACH ID DIE COVE IG GULLIES AGE NETW OF EACH ID DIE COVE IG GULLIES AGE NETW OF EACH ID DIE COVE IG GULLIES CONNECT QUIRED N DURING I HALL BE PI PSTREAM O JMES OF A I. SI ISCHARGE ITENUAT	D BE USEI SHOWN C EAD IN CO TO BE CC TICE FOR NNECTS. S ABOVE IRISH TR VORK IS B E REQUIR VORK ALC DRAINAGE RS SHALL S THAT AI D BY NARF NE. TIONS TO IEW CONN DETAILED ROVIDED OF PEDES ULD PROV ATTENUAT	DN225 DFOR THE DNJUNCTIO DNSTRUCTE DNJUNCTIO DNSTRUCTE DRAINAGE CORDNANC E DRAINAGE CORDNANC E DRAINAGE E DR	DESIGN EL AWING IS T DN WITH ALI ED IN ACCO E WORKS AI CE DATUM (I E MERCATO RECORDS F AILED DESI OUTE INCLU STED TO MA JACENT TO ILE GULLIES AINED WHEI MAY ALSO E OINTS AND OSSINGS. ACE WATEF	EMENT(S) IDI O BE CONSIL O DE CONSIL O THER DRA RDANCE WIT ND/OR THE D MALIN HEAD R. ROM IRISH V GN STAGE T JDING THE S TCH FINISHE THE PROPO S WHICH SHA RE POSSIBLE BE REQUIRED AT LEAST ON R QUALITY TE	ENTIFIED IN DERED INDI AWINGS AN TH THE GRE PRAINAGE I DATUM). SI VATER. PHY O CONFIRM ZE, NUMBE CONFIRM ZE, NUMBER CONFIRM ZE, NUMBER CONFIRM ZE, NUMBER CONFIRM ZE, NUMBER CONFIRM ZE, NUMBER CONFIRM ZE, NUMBER CONFIRM ZE, NUMBER CONFIRM CONFIRM ZE, NUMBER CONFIRM CON	A THE TITL CATIVE OI D REPOR EATER DUI DESIGN BA JRVEY GR (SICAL DR (SICAL D	NLY. TS. BLIN ASIS ID AND AINAGE OF , AND BE T THE L CING TO VIDED
NO 1. 2. 3. 4. 5. 6. 7. 8. 9. 10. 11. AB ADF	ES PARK TES THIS ALL C STOR REGIO ALL L ALL C EXIST ALL C EXIST	DRAWING IS DRAWING IS DRAWING IS DRAWING IS DRAWING IS DRAWING IS MWATER D DNAL CODE RT FOR CB EVELS ARE OORDINAT ING DRAIN/ TION ETC. O ING MANHO HE EXISTIN OVED AND F OSED ROAD ING GULLY IES ARE RE TERMINED GULLIES SH DIATELY UF UDS FEATLO SED VOLU SIDERATION VIATION OWABLE D	S ONLY TO PRMATION S TO BE RI RAINAGE OF PRAC C BUSCOM IN METRE ES ARE IN AGE NETW OF EACH ID OF EACH ID	D BE USEI SHOWN C EAD IN CO TO BE CC TICE FOR NNECTS. S ABOVE IRISH TR VORK IS B E REQUIR VORK ALC DRAINAGE RS SHALL S THAT AI D BY NARF NE. TIONS TO IEW CONN DETAILED ROVIDED OF PEDES ULD PROVA TTENUA	DN225 DFOR THE DN THE DR DNJUNCTIC DNSTRUCTE DRAINAGE CORDNANCE CO	DESIGN EL AWING IS T DN WITH ALL ED IN ACCO E WORKS AL CE DATUM (I E MERCATO E MERCAT	EMENT(S) IDI O BE CONSIL O BE CONSIL O DHER DRA RDANCE WIT ND/OR THE D MALIN HEAD R. ROM IRISH V GN STAGE T JDING THE S TCH FINISHE THE PROPO S WHICH SHA RE POSSIBLE SE REQUIRED AT LEAST ON R QUALITY TF N OFF COEFF	ENTIFIED IN DERED INDI AWINGS AN THE GRE PRAINAGE I DATUM). SU VATER. PHY D CONFIRM ZE, NUMBE ID SURFAC SED KERBI LL BE RELO E. WHERE A D. NUMBER IE GULLY T REATMENT. FICIENT OF	N THE TITL CATIVE OF D REPOR EATER DUID DESIGN BA JRVEY GR (SICAL DR O DE TAILS ER, DEPTH ES. JNE WILL DCATED A AND SPACE O BE PRO SURFACE	NLY. TS. BLIN ASIS RID AND AINAGE OF , AND BE T THE L CING TO VIDED SS INTO
NO 1. 2. 3. 4. 5. 6. 7. 8. 9. 10. 11. AB ADF	ES PARK TES THIS ALL C STOR REGIO ALL L ALL C EXIST ALL C EXIST	DRAWING IS DRAWING IS DRAWING IS DHER INFO DRAWING IS MWATER D DNAL CODE RT FOR CB EVELS ARE OORDINAT ING DRAIN/ TION ETC. O ING MANHO HE EXISTIN OVED AND F OSED ROA ING GULLY IES ARE RE TERMINED GULLIES SH DIATELY UF UDS FEATLO SED VOLUS IDERATION VIATION OWABLE D DUME OF A	S ONLY TO PRMATION S TO BE RI RAINAGE OF PRAC C BUSCOM IN METRE ES ARE IN AGE NETW OF EACH ID DIE COVE IS GULLIES AGE NETW OF EACH ID DIE COVE IS CONNECT QUIRED N DURING I HALL BE PI PSTREAM O JMES OF A I ISCHARGE ISCHARGE ITENUAT Title CORE	D BE USEI SHOWN C EAD IN CO TO BE CC TICE FOR NNECTS. S ABOVE IRISH TR VORK IS B E REQUIR VORK ALC DRAINAGE RS SHALL S THAT AI D BY NARF NE. TIONS TO IEW CONN DETAILED ROVIDED OF PEDES ULD PROVA TTENUA	DN225 DFOR THE DN THE DR DNJUNCTIC DNSTRUCTE DRAINAGE CORDNANCE CO	DESIGN EL AWING IS T DN WITH ALL ED IN ACCO E WORKS AL CE DATUM (I E MERCATO E MERCAT	EMENT(S) IDI O BE CONSIL O THER DRA RDANCE WIT ND/OR THE D MALIN HEAD R. ROM IRISH V GN STAGE T JDING THE S TCH FINISHE THE PROPO S WHICH SHA RE POSSIBLE BE REQUIRE AT LEAST ON R QUALITY TF N OFF COEFF	ENTIFIED IN DERED INDI AWINGS AN THE GRE PRAINAGE I DATUM). SU VATER. PHY D CONFIRM ZE, NUMBE ID SURFAC SED KERBI LL BE RELO E. WHERE A D. NUMBER IE GULLY T REATMENT. FICIENT OF	N THE TITL CATIVE OF D REPOR EATER DUID DESIGN BA JRVEY GR (SICAL DR O DE TAILS ER, DEPTH ES. JNE WILL DCATED A AND SPACE O BE PRO SURFACE	NLY. TS. BLIN ASIS RID AND AINAGE OF , AND BE T THE L CING TO VIDED SS INTO
NO 1. 2. 3. 4. 5. 6. 7. 8. 9. 10. 11. AB ADF	ES PARK TES THIS ALL C STOR REGIO ALL L ALL C EXIST ALL C EXIST	DRAWING IS DRAWING IS DRAWING IS DRAWING IS DRAWING IS DRAWING IS MWATER D DNAL CODE RT FOR CB EVELS ARE OORDINAT ING DRAIN/ TION ETC. (ING MANHO HE EXISTIN DVED AND F OSED ROAD ING GULLY IES ARE RE TERMINED GULLIES SH DIATELY UF UDS FEATL OSED VOLU SIDERATION VIATION OVABLE D DUME OF A Programme Drawing Title	S ONLY TO RMATION S TO BE RI RAINAGE OF PRAC C BUSCOM IN METRE ES ARE IN AGE NETW OF EACH ID OF EACH ID	D BE USEI SHOWN O EAD IN CO TO BE CC TICE FOR NECTS. S ABOVE IRISH TR VORK ALCO DRAINAGE RS SHALL S THAT AL DRAINAGE RS SHALL S THAT AL DE V CONN DETAILED ROVIDED OF PEDES ULD PROVA ATTENUA E RATE ION	DN225 DFOR THE DNJUNCTIO DNJUNCTIO DNJUNCTIO DNJUNCTIO DNSTRUCTE DRAINAGE ASED ON F ED AT DET DE ADJUS RE NOT AD ROW PROFI BE MAINTA DESIGN. AT LOW PO STRIAN CRO VIDE SURF. TION HAVE	DESIGN EL AWING IS T DN WITH ALI ED IN ACCO E WORKS AI CE DATUM (I E MERCATO RECORDS F AILED DESI OUTE INCLU STED TO MA JACENT TO ILE GULLIES AINED WHEI MAY ALSO F OINTS AND OSSINGS. ACE WATEF TAKEN RUI	EMENT(S) IDI O BE CONSIL O BE CONSIL O DHER DRA RDANCE WIT ND/OR THE D MALIN HEAD R. ROM IRISH V GN STAGE T JDING THE S TCH FINISHE THE PROPO S WHICH SHA RE POSSIBLE SE REQUIRED AT LEAST ON R QUALITY TF N OFF COEFF	ENTIFIED IN DERED INDI AWINGS AN THE GRE PRAINAGE I DATUM). SI VATER. PHY O CONFIRM ZE, NUMBER ID SURFAC SED KERBI LL BE RELO E. WHERE A D. NUMBER IE GULLY T REATMENT. FICIENT OF	N THE TITL CATIVE OI D REPOR EATER DUI DESIGN BA JRVEY GR (SICAL DR (SICAL D	NLY. TS. BLIN ASIS RID AND AINAGE OF , AND BE T THE L CING TO VIDED S INTO



O.S. data used for plans are printed under © Ordnance Survey Ireland Government of Ireland. All rights reserved. Licence Number 2022/OSi_NMA_180 National Transport Authority. All elevations are in metres and relate to OSi Geoid Model (OSGM15) Malin Head. All Co-ordinates are in Irish

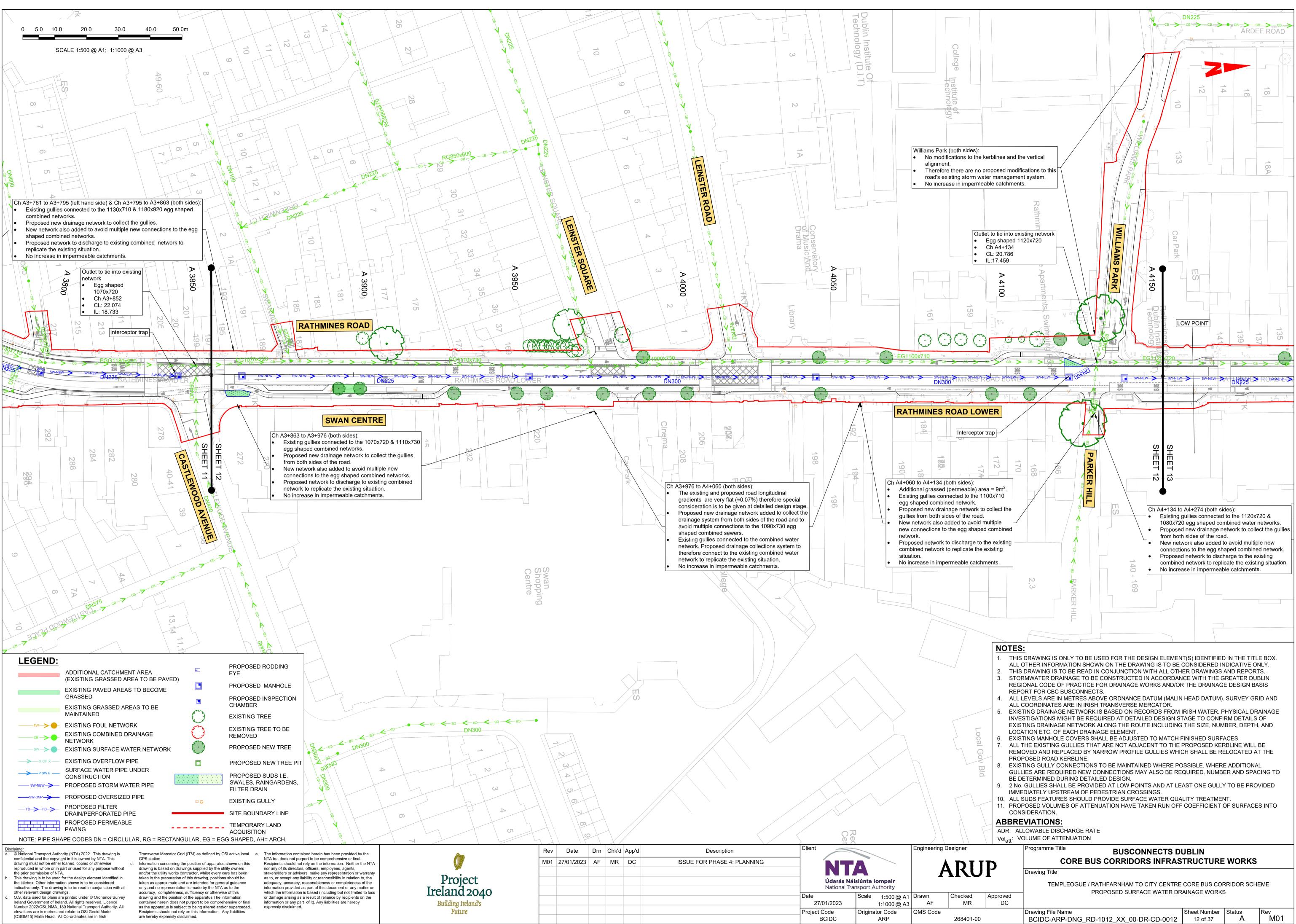
drawing and the position of the apparatus. The information contained herein does not purport to be comprehensive or final as the apparatus is subject to being altered and/or superceded. Recipients should not rely on this information. Any liabilities are hereby expressly disclaimed.

or damage arising as a result of reliance by recipients on the information or any part of it). Any liabilities are hereby expressly disclaimed.

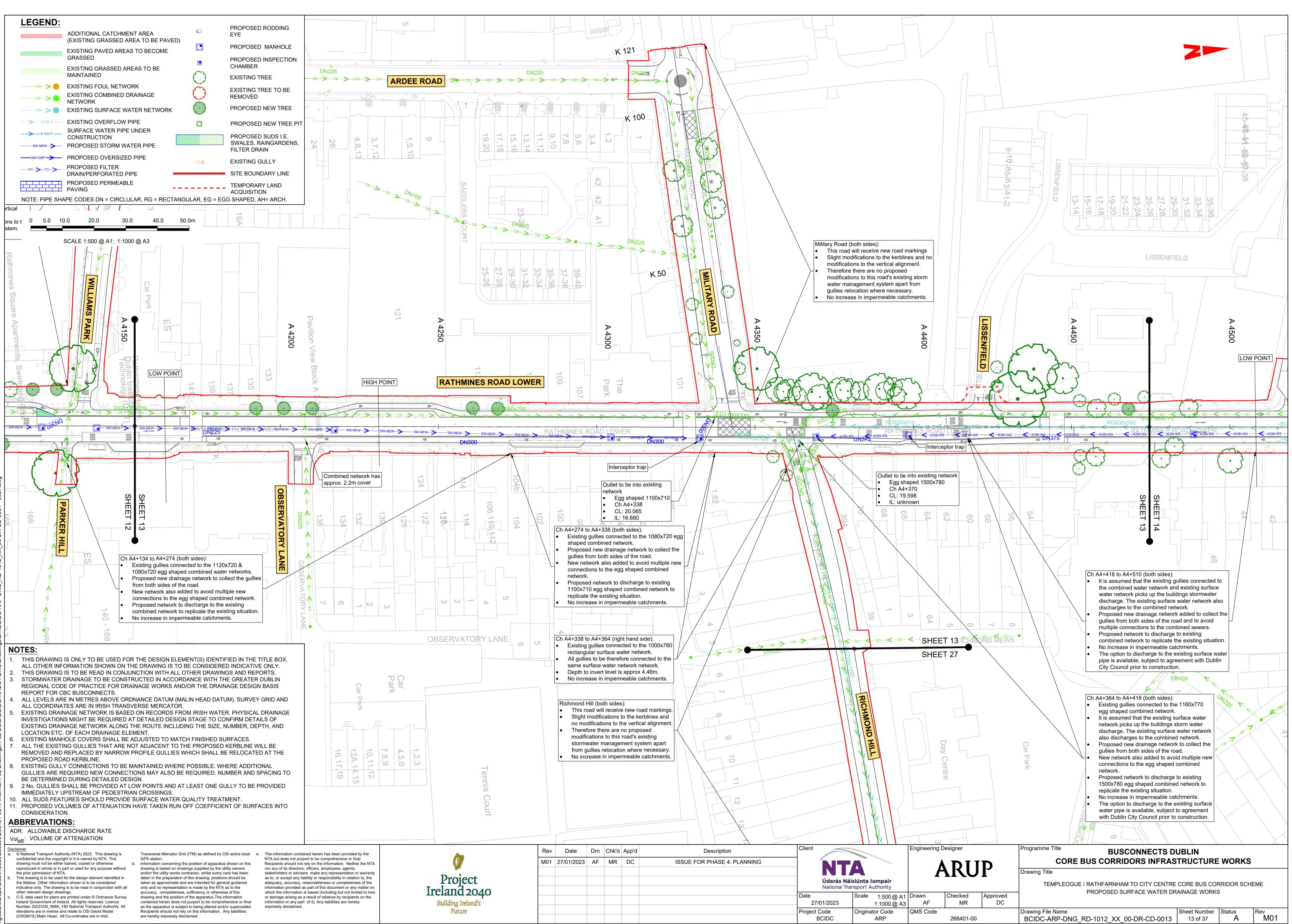
Building Ireland's

Future

	Rev	Date	Drn	Chk'd	App'd	Description	Client		Engineering D	esigner		Programme Title BUSCONNECTS D	UBLIN	
	M01	27/01/2023	AF	MR	DC	ISSUE FOR PHASE 4: PLANNING	ÍNT			DII	D	CORE BUS CORRIDORS INFRAS	STRUCTURE WORKS	6
							Údarás Ná	isiúnta lompair nsport Authority		IKU	ſ	Drawing Title TEMPLEOGUE / RATHFARNHAM TO CITY CENTRI		HEME
)							Date 27/01/2023	Scale 1:500@A1 1:1000@A3	Drawn AF	Checked MR	Approved DC	PROPOSED SURFACE WATER D	RAINAGE WORKS	
							Project Code BCIDC	Originator Code ARP	QMS Code	268401-00	•	Drawing File Name BCIDC-ARP-DNG RD-1012 XX 00-DR-CD-0011	Sheet Number Status 11 of 37 A	Rev M01



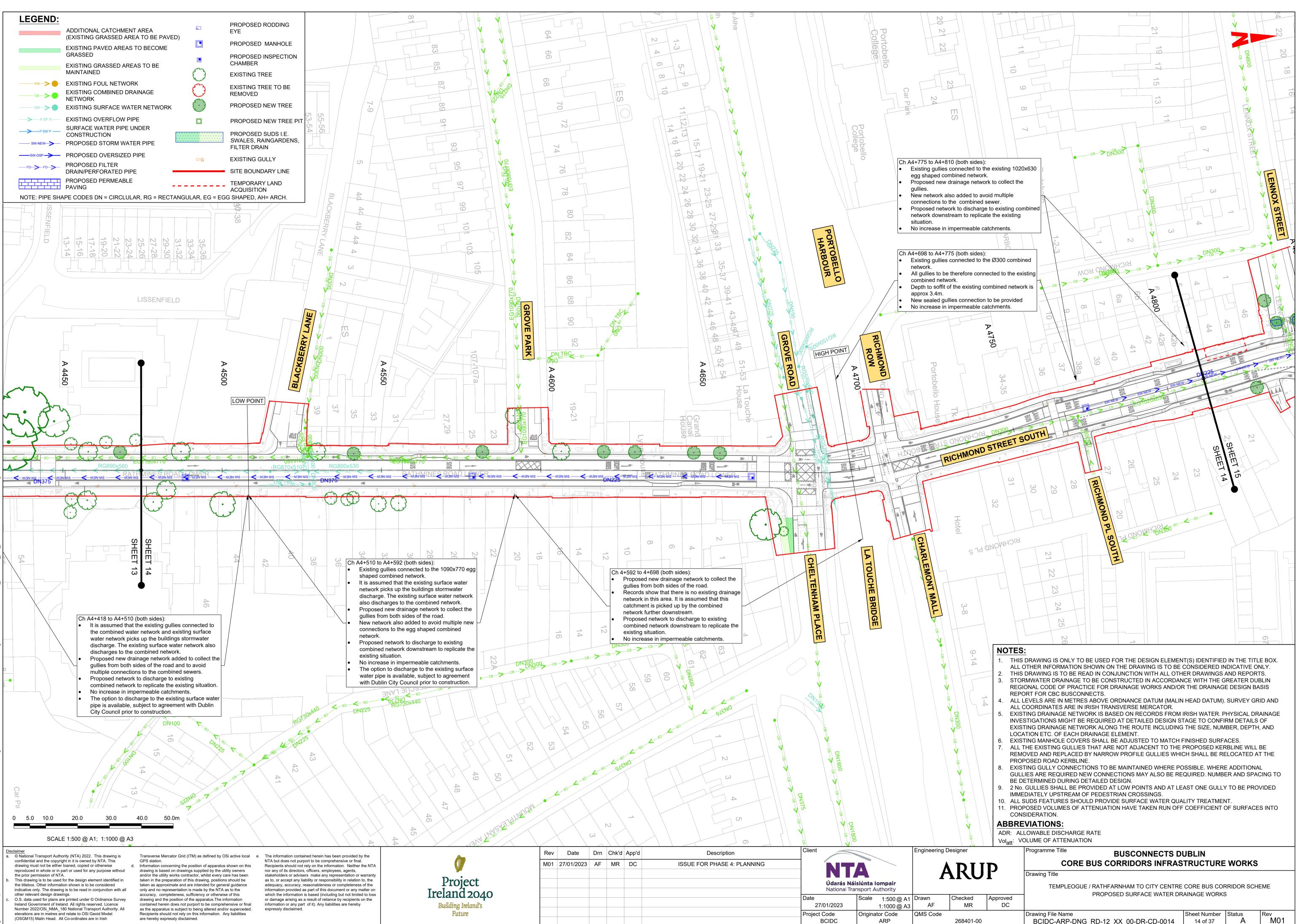
DO NOT SCALE USE FIGURED DIMENSIONS ONLY

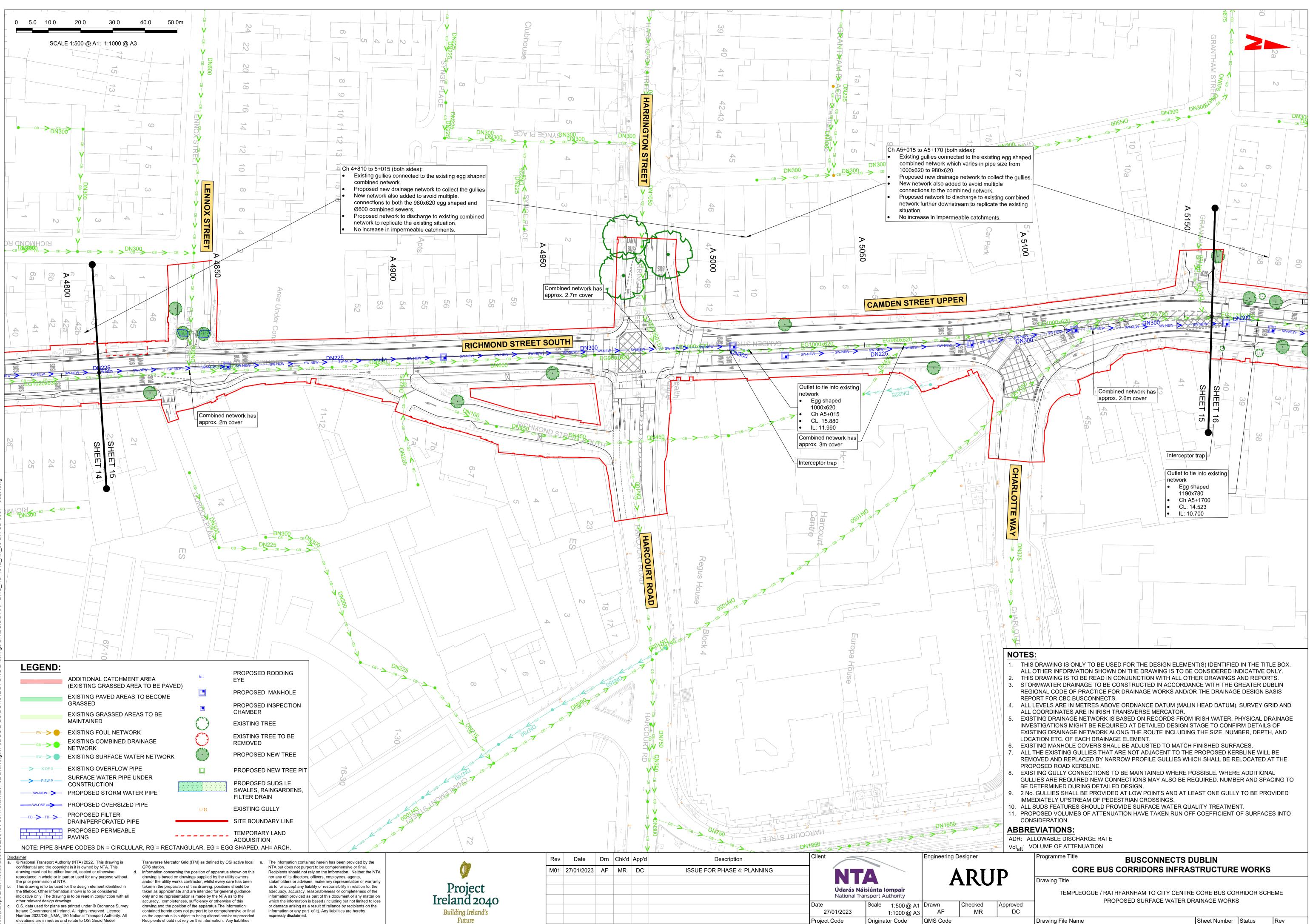


al\europe\Dublin\Jobs\268000\268401-00\4. Internal\4-02 Drawings\4-02 BCID\BCIDC\1012\04 DNG\Drawings\DR\BCIDC-ARP-DNG_RD-1012_X_

BCIDC	ARP	2684
DO NOT	SCALE USE FIGU	JRED DIMENSION

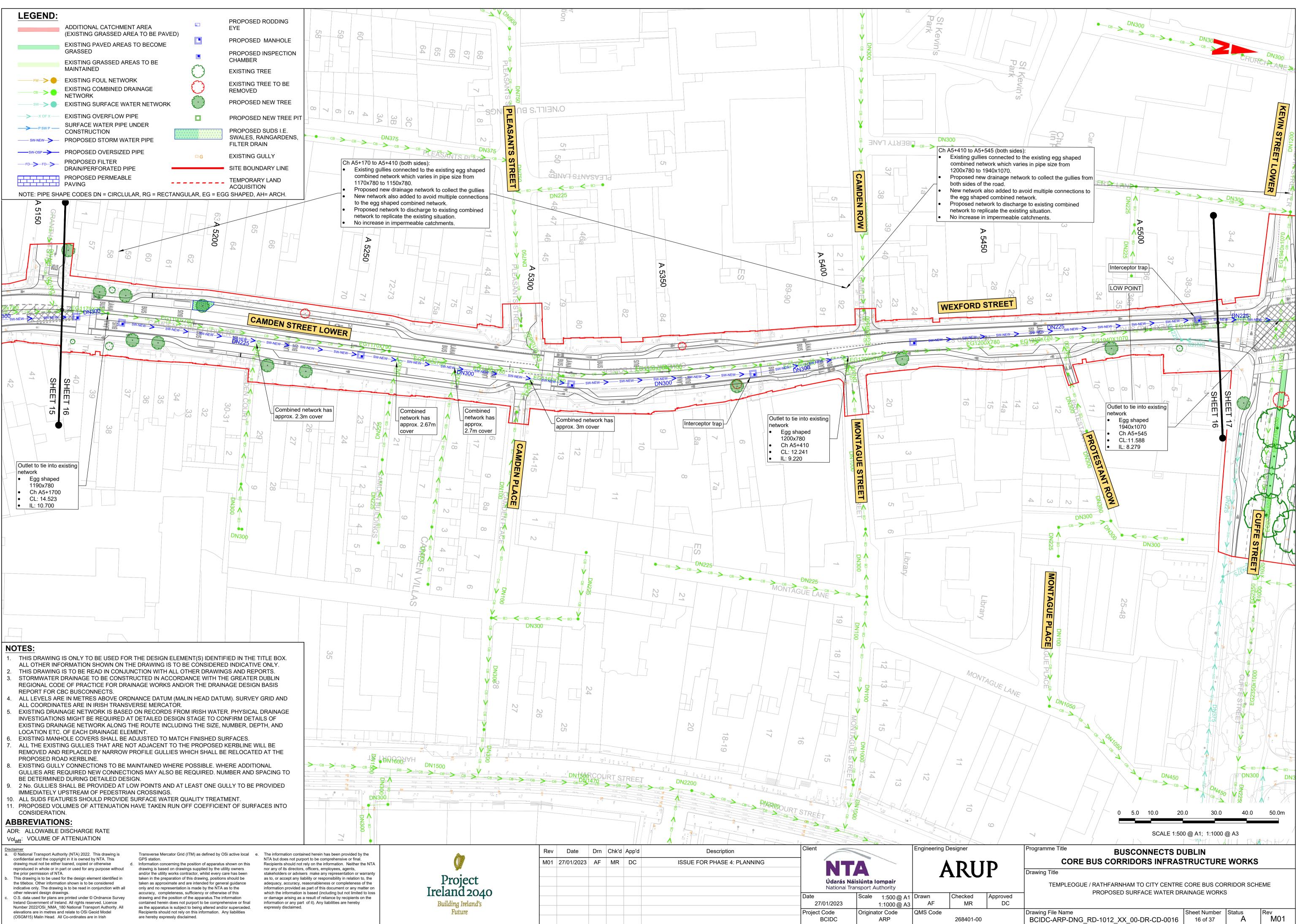
DO NOT



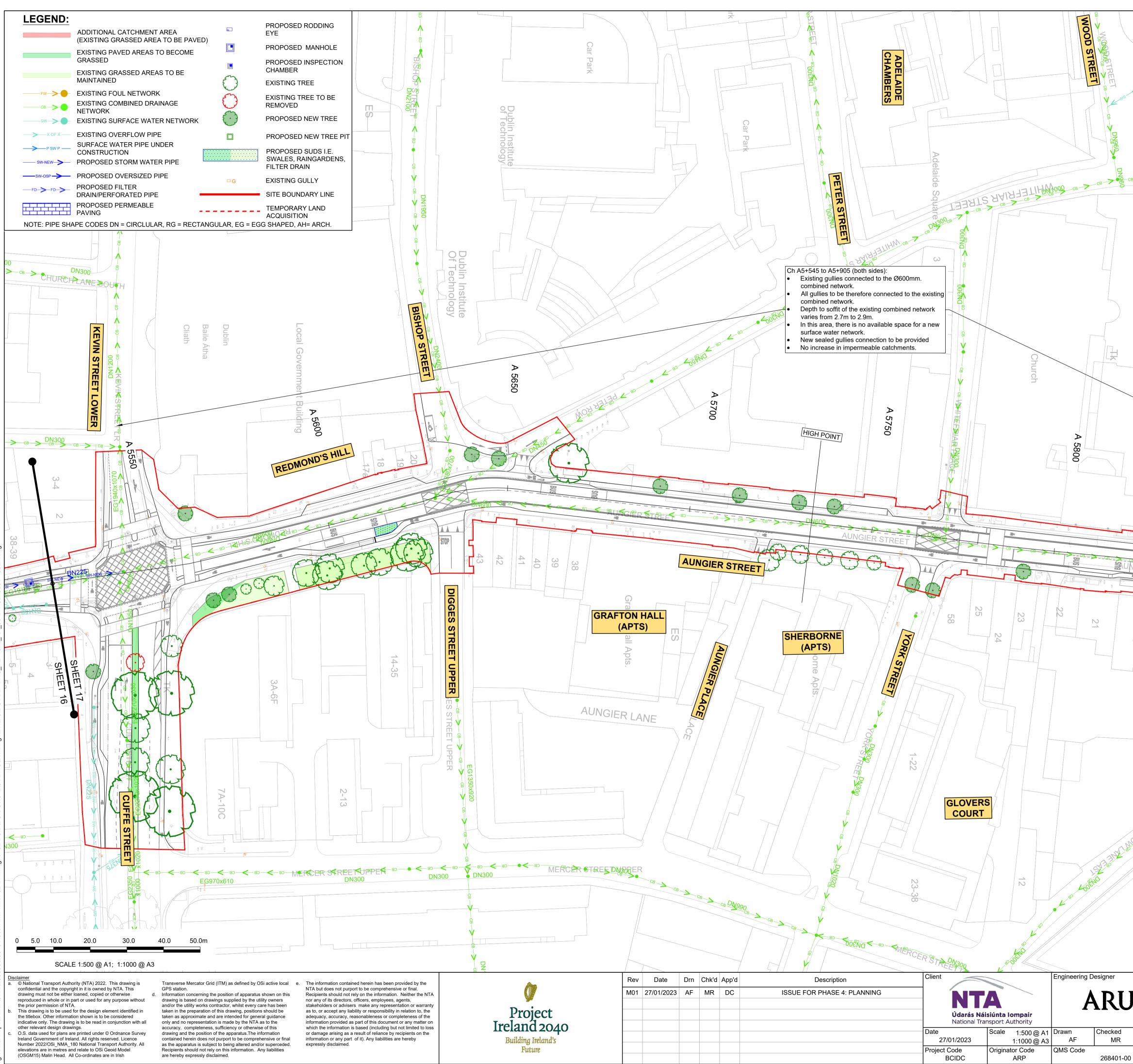


are hereby expressly disclaimed.

ARP



DO NOT SCALE USE FIGURED DIMENSIONS ONLY



		00
	Arr Garden Flats Saint Enda's School Car Park	
	A 5850 93 04 05 93 05 94 05 95 05	
20a	NOTES:	
08	 THIS DRAWING IS ONLY TO BE USED FOR THE DESIGN ELEMENT(S) IDENTIFIED IN THE TITLE BOX. ALL OTHER INFORMATION SHOWN ON THE DRAWING IS TO BE CONSIDERED INDICATIVE ONLY. THIS DRAWING IS TO BE READ IN CONJUNCTION WITH ALL OTHER DRAWINGS AND REPORTS. STORMWATER DRAINAGE TO BE CONSTRUCTED IN ACCORDANCE WITH THE GREATER DUBLIN REGIONAL CODE OF PRACTICE FOR DRAINAGE WORKS AND/OR THE DRAINAGE DESIGN BASIS REPORT FOR CBC BUSCONNECTS. ALL LEVELS ARE IN METRES ABOVE ORDNANCE DATUM (MALIN HEAD DATUM). SURVEY GRID AND ALL COORDINATES ARE IN INISH TRANSVERSE MERCATOR. EXISTING DRAINAGE NETWORK IS BASED ON RECORDS FROM IRISH WATER. PHYSICAL DRAINAGE INVESTIGATIONS MIGHT BE REQUIRED AT DETAILED DESIGN STAGE TO CONFIRM DETAILS OF EXISTING DRAINAGE NETWORK ALONG THE ROUTE INCLUDING THE SIZE, NUMBER, DEPTH, AND LOCATION ETC. OF EACH DRAINAGE ELEMENT. EXISTING MANHOLE COVERS SHALL BE ADJUSTED TO MATCH FINISHED SURFACES. ALL THE EXISTING GULLIES THAT ARE NOT ADJACENT TO THE PROPOSED KERBLINE WILL BE REMOVED AND REPLACED BY NARROW PROFILE GULLIES WHICH SHALL BE RELOCATED AT THE PROPOSED ROAD KERBLINE. EXISTING GULLY CONNECTIONS TO BE MAINTAINED WHERE POSSIBLE. WHERE ADDITIONAL GULLIES ARE REQUIRED NEW CONNECTIONS MAY ALSO BE REQUIRED. NUMBER AND SPACING TO BE DETERMINED DURING DETAILED DESIGN. 2 No. GULLIES SHALL BE PROVIDED AT LOW POINTS AND AT LEAST ONE GULLY TO BE PROVIDED IMMEDIATELY UPSTREAM OF PEDESTRIAN CROSSINGS. ALL SUDS FEATURES SHOULD PROVIDE SURFACE WATER QUALITY TREATMENT. PROPOSED VOLUMES OF ATTENUATION HAVE TAKEN RUN OFF COEFFICIENT OF SURFACES INTO CONSIDERATION. ADR: ALLOWABLE DISCHARGE RATE Vol_{att}: VOLUME OF ATTENUATION 	

JP		BUSCONNECTS DUBLIN CORE BUS CORRIDORS INFRASTRUCTURE WORKS
J	r	Drawing Title
		TEMPLEOGUE / RATHFARNHAM TO CITY CENTRE CORE BUS CORRIDOR SCHEME PROPOSED SURFACE WATER DRAINAGE WORKS
	Approved DC	FROFUSED SURFACE WATER DRAINAGE WORKS

BCIDC-ARP-DNG RD-1012 XX 00-DR-CD-0017 17 of 37

Sheet Number Status

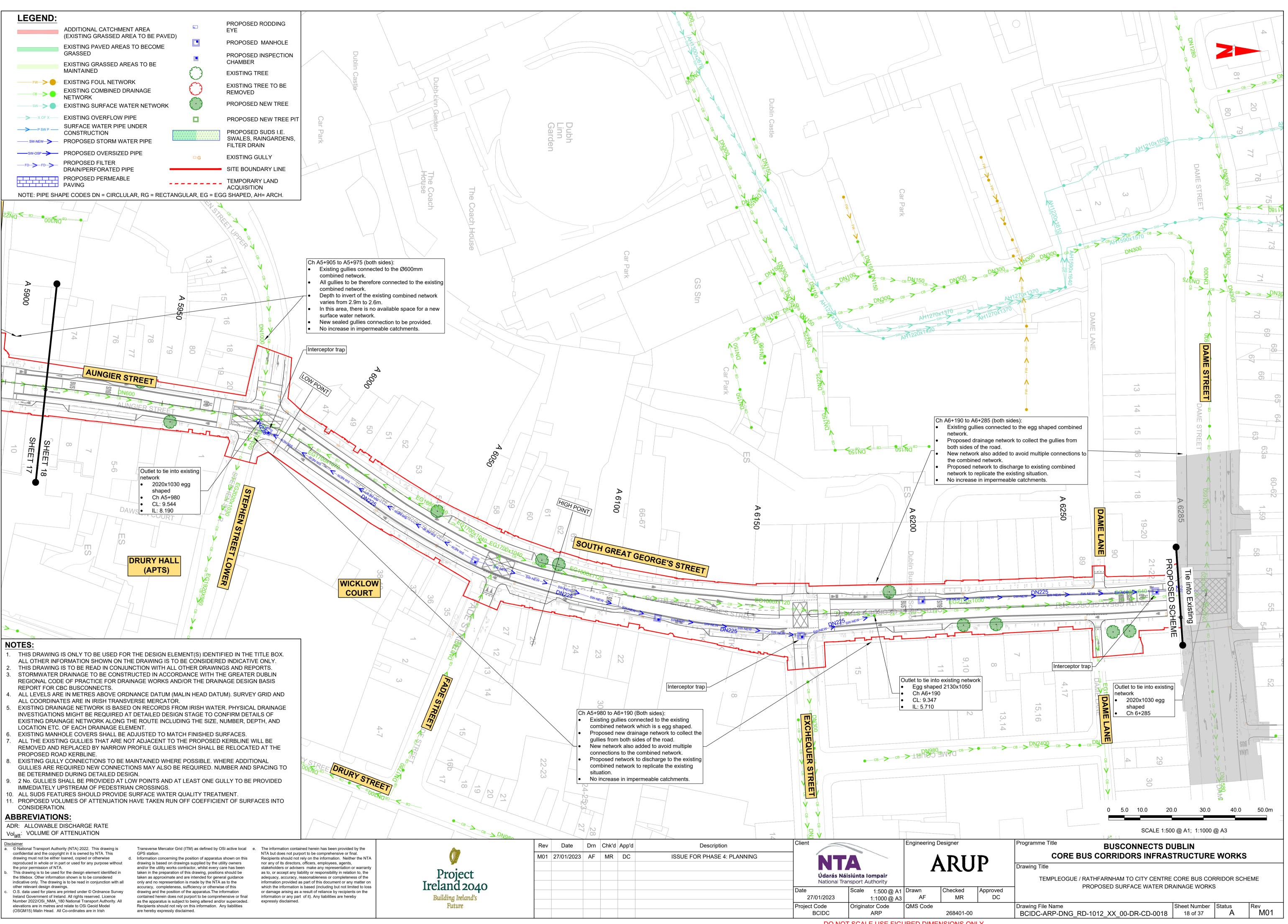
Rev

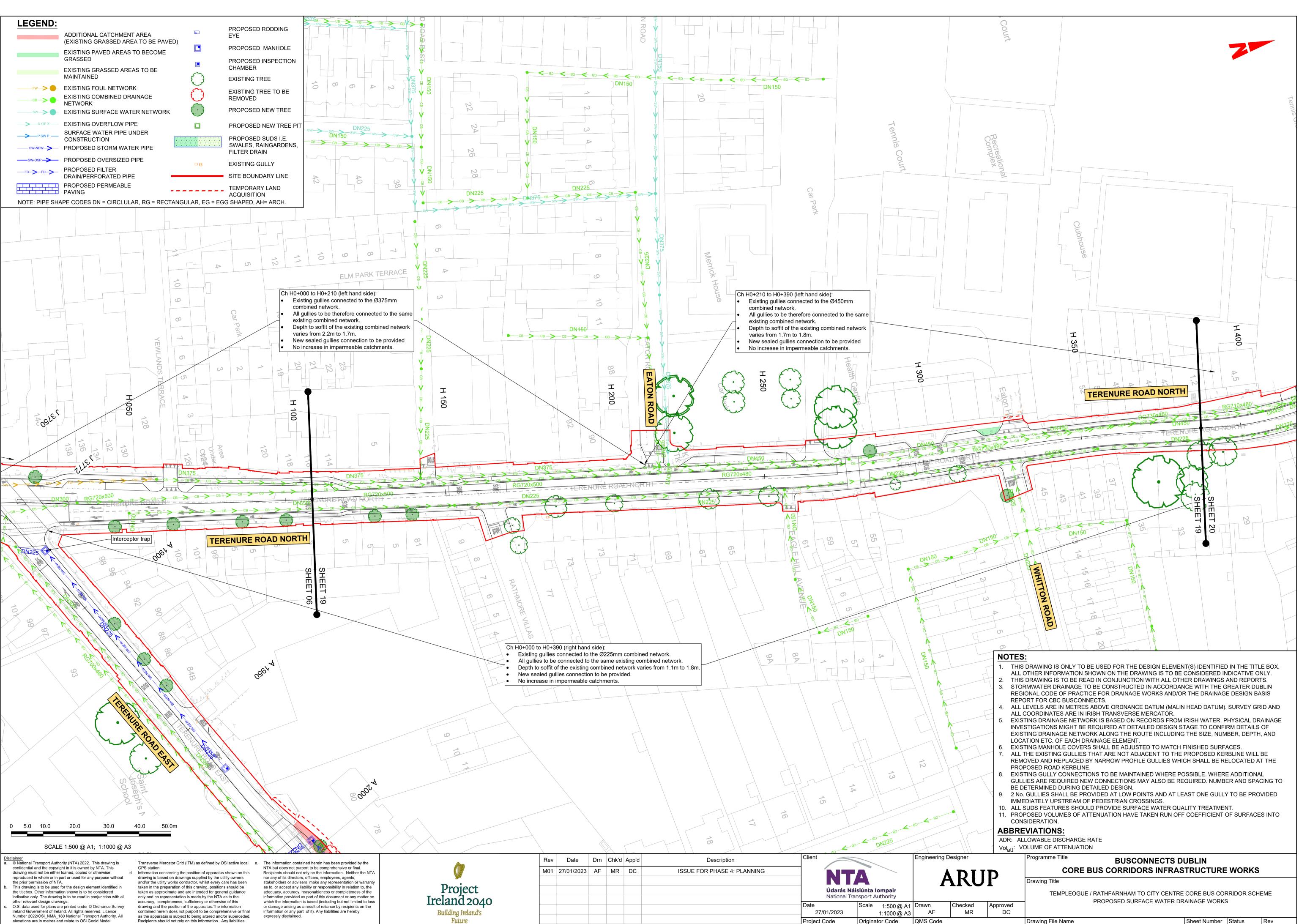
Α

M01

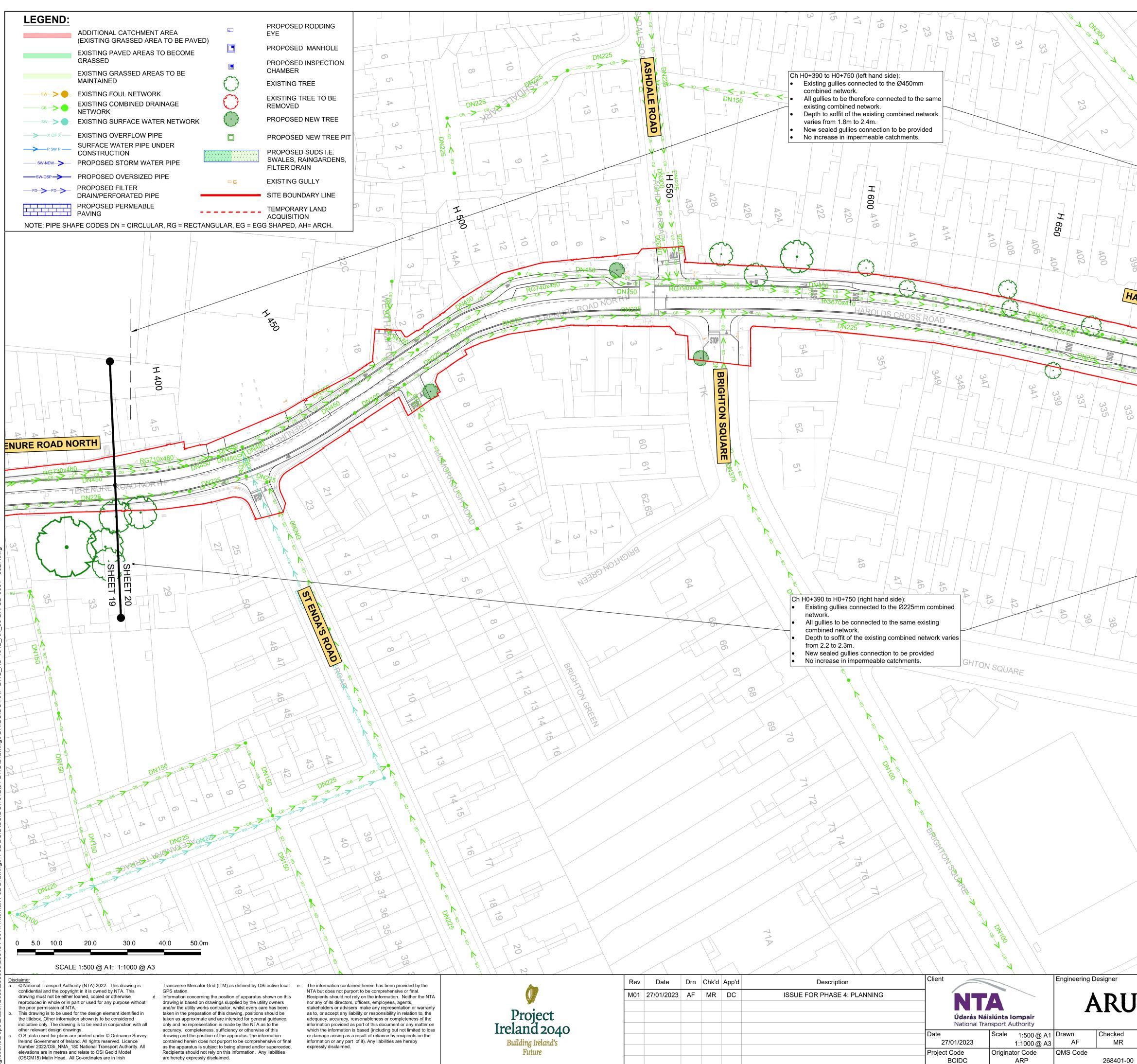
Programme Title

Drawing File Name



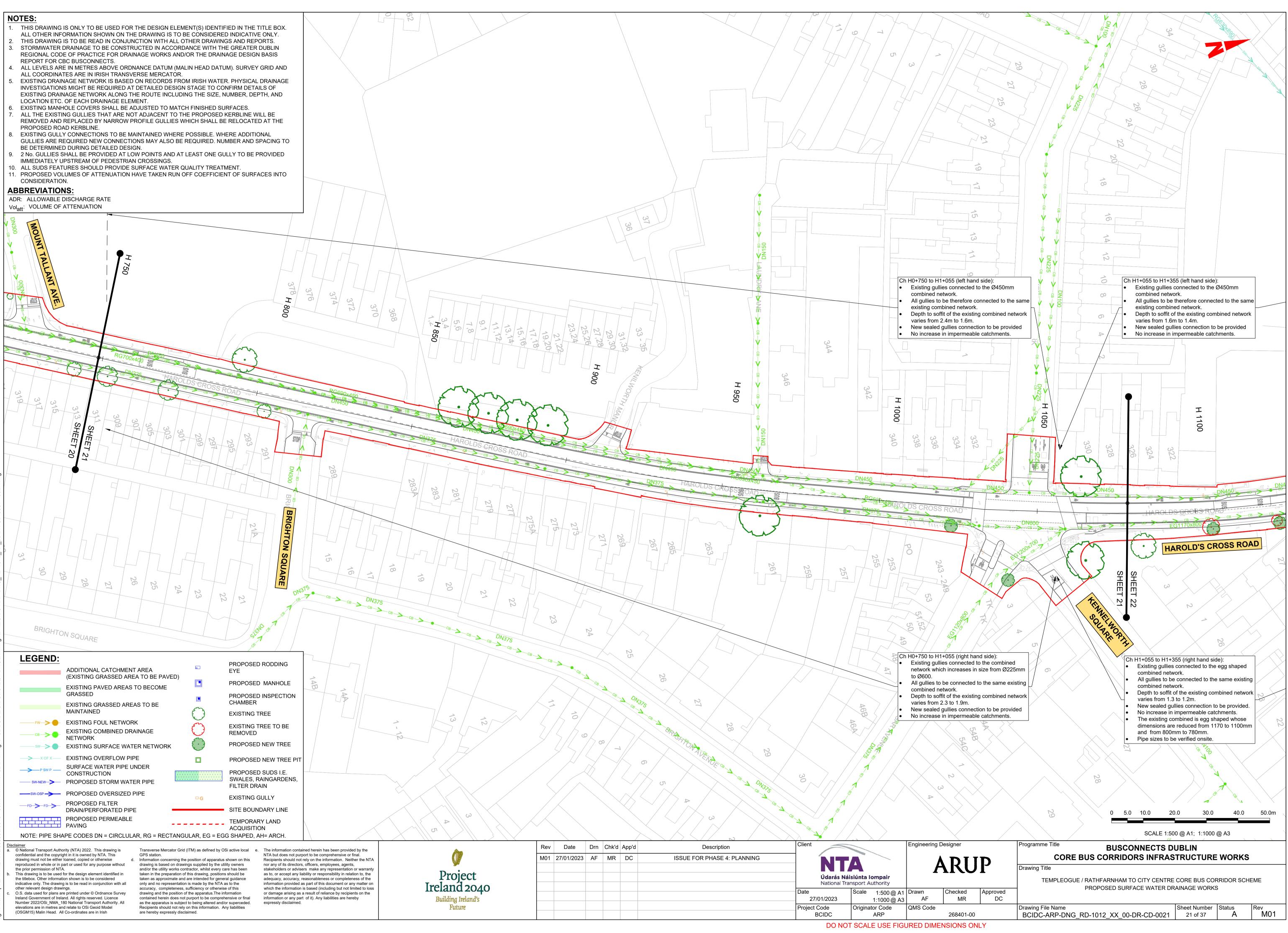


M0 ²	27/01/2023	3 AF	DC	ISSUE FOR PHASE 4: PLANNING			וות		CORE BUS CORRIDORS INFRASTRUCTURE WORKS						
					Údarás Na National Tr	ARUP			Drawing Title TEMPLEOGUE / RATHFARNHAM TO CITY CENTRE CORE BUS CORRIDOR SCHEME						
					Date 27/01/2023	Scale 1:500@A1 1:1000@A3		Checked MR	Approved DC	PROPOSED SURFACE WATER DRAINAGE WORKS					
					Project Code BCIDC	Originator Code ARP	QMS Code	268401-00		Drawing File Name Sheet Number Status Rev BCIDC-ARP-DNG_RD-1012_XX_00-DR-CD-0019 19 of 37 A M0	1				



\langle		tion
°s		
<i>¥</i> , ∕		5
	8	ω ν
	13 A	
	ZIS ON	
	A CLILLAS A CONSOL	ES
00 390		
APO	394 397 TP	
NOLD'S CI	ROSS ROAD .	H 750
		H 750
3 or st	Co VE JOLS	No.
LIA	CR MATSO	
HAROLDS	CROSS POLICE	
	CB C	
		RG700x400
329	32 3	
	325 323	CO C
		315 31 3
		St S - 20 30 30 30
		SHEET SHEET
37		
36		
	30	29 28 2 26 22
		27 6 25 2A
	BRIG	HTON SQUARE
NOTES	<u>:</u>	
ALL C	DRAWING IS ONLY TO BE USED FOR THE DESI OTHER INFORMATION SHOWN ON THE DRAWIN DRAWING IS TO BE READ IN CONJUNCTION WI	
3. STOP	RMWATER DRAINAGE TO BE CONSTRUCTED IN ONAL CODE OF PRACTICE FOR DRAINAGE WO	ACCORDANCE WITH THE GREATER DUBLIN
REPO	ORT FOR CBC BUSCONNECTS.	TUM (MALIN HEAD DATUM). SURVEY GRID AND
ALL C	COORDINATES ARE IN IRISH TRANSVERSE MER	
EXIS	STIGATIONS MIGHT BE REQUIRED AT DETAILE TING DRAINAGE NETWORK ALONG THE ROUTE	
6. EXIS	ATION ETC. OF EACH DRAINAGE ELEMENT. TING MANHOLE COVERS SHALL BE ADJUSTED	
REMO	THE EXISTING GULLIES THAT ARE NOT ADJACE OVED AND REPLACED BY NARROW PROFILE G POSED ROAD KERBLINE.	
8. EXIS	TING GULLY CONNECTIONS TO BE MAINTAINED	O WHERE POSSIBLE. WHERE ADDITIONAL ALSO BE REQUIRED. NUMBER AND SPACING TO
BE DI	ETERMINED DURING DETAILED DESIGN. GULLIES SHALL BE PROVIDED AT LOW POINTS	
IMME 10. ALL S	EDIATELY UPSTREAM OF PEDESTRIAN CROSSI SUDS FEATURES SHOULD PROVIDE SURFACE	NGS. WATER QUALITY TREATMENT.
11. PROF		EN RUN OFF COEFFICIENT OF SURFACES INTO
	VIATIONS: LOWABLE DISCHARGE RATE	
	OLUME OF ATTENUATION	
IP	CORE BUS CORRIDORS	SINFRASTRUCTURE WORKS
-	TEMPLEOGUE / RATHFARNHAM TO C	ITY CENTRE CORE BUS CORRIDOR SCHEME
Approved DC	PROPOSED SURFACE	E WATER DRAINAGE WORKS

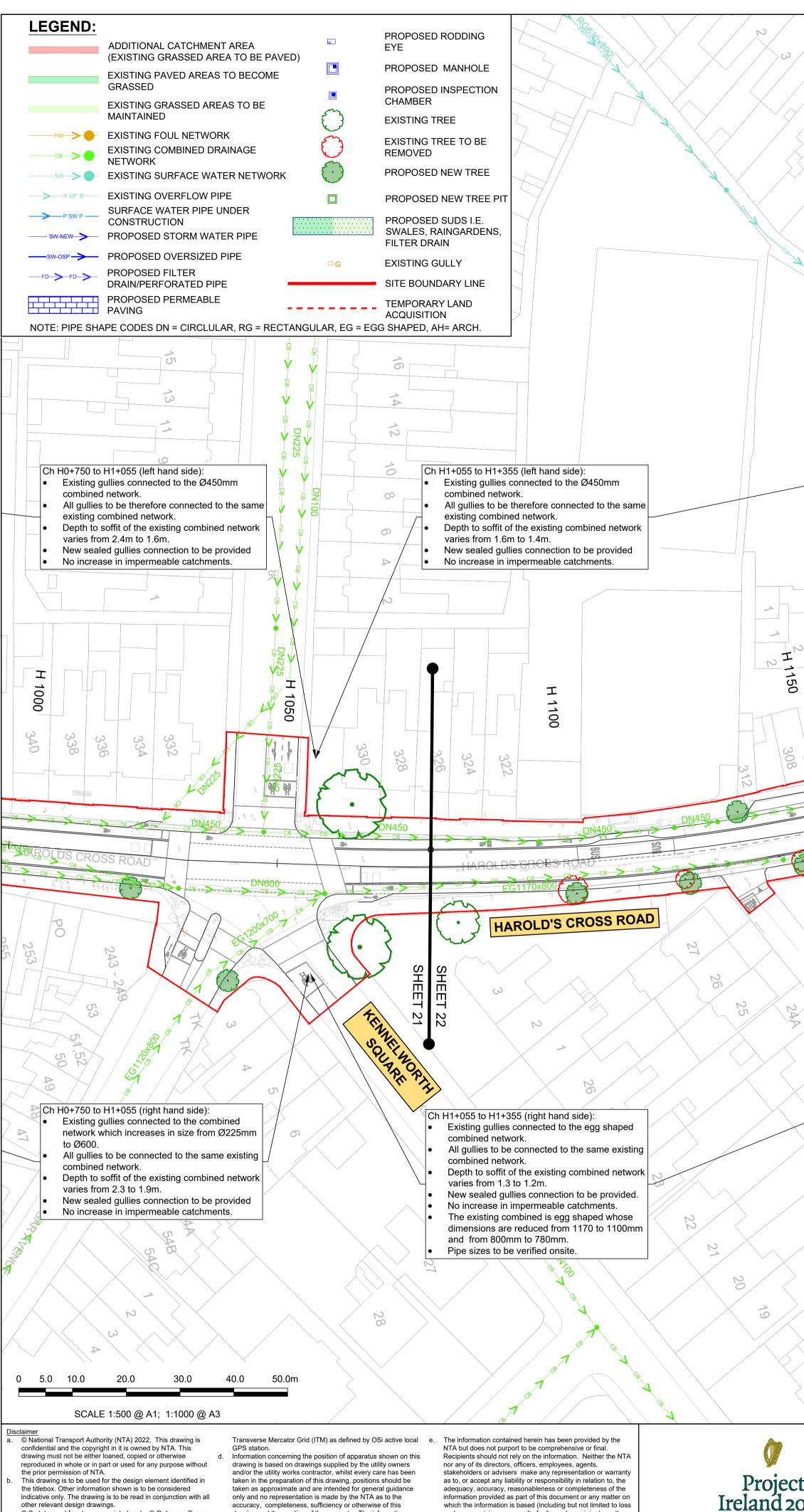
- 2. THIS DRAWING IS TO BE READ IN CONJUNCTION WITH ALL OTHER DRAWINGS AND REPORTS.
- REPORT FOR CBC BUSCONNECTS.
- ALL COORDINATES ARE IN IRISH TRANSVERSE MERCATOR.
- INVESTIGATIONS MIGHT BE REQUIRED AT DETAILED DESIGN STAGE TO CONFIRM DETAILS OF EXISTING DRAINAGE NETWORK ALONG THE ROUTE INCLUDING THE SIZE, NUMBER, DEPTH, AND LOCATION ETC. OF EACH DRAINAGE ELEMENT.
- ALL THE EXISTING GULLIES THAT ARE NOT ADJACENT TO THE PROPOSED KERBLINE WILL BE PROPOSED ROAD KERBLINE
- BE DETERMINED DURING DETAILED DESIGN.
- IMMEDIATELY UPSTREAM OF PEDESTRIAN CROSSINGS.
- CONSIDERATION.



<u>EGEND:</u>		
	ADDITIONAL CATCHMENT AREA (EXISTING GRASSED AREA TO BE PAVED)	
	EXISTING PAVED AREAS TO BECOME GRASSED	
	EXISTING GRASSED AREAS TO BE MAINTAINED	f
	EXISTING FOUL NETWORK	X
—св —>-	EXISTING COMBINED DRAINAGE NETWORK	Ę
	EXISTING SURFACE WATER NETWORK	Ę
> P SW P	EXISTING OVERFLOW PIPE SURFACE WATER PIPE UNDER CONSTRUCTION PROPOSED STORM WATER PIPE	
-SW-OSP>	PROPOSED OVERSIZED PIPE	
FD	PROPOSED FILTER	
	PROPOSED PERMEABLE PAVING	-
TE: PIPE SHA	PE CODES DN = CIRCLULAR, RG = RECTANGUL	A



BCIDC	ARP	268401-
	SCALE USE FIGU	JRED DIMENSIONS



O.S. data used for plans are printed under © Ordnance Survey Ireland Government of Ireland. All rights reserved. Licence Number 2022/OSi_NMA_180 National Transport Authority. All elevations are in metres and relate to OSi Geoid Model (OSGM15) Malin Head. All Co-ordinates are in Irish

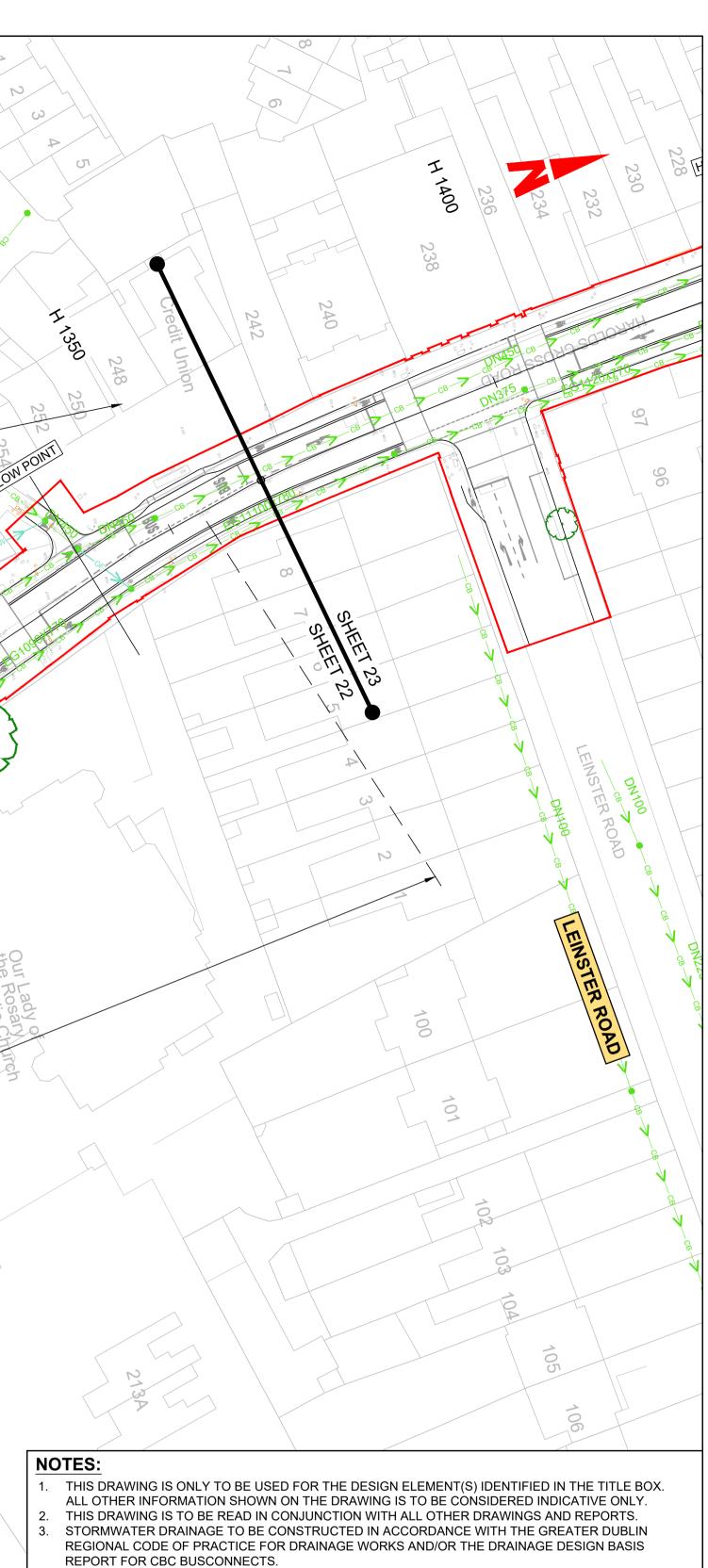
drawing and the position of the apparatus. The information contained herein does not purport to be comprehensive or final as the apparatus is subject to being altered and/or superceded. Recipients should not rely on this information. Any liabilities are hereby expressly disclaimed.

or damage arising as a result of reliance by recipients on the information or any part of it). Any liabilities are hereby expressly disclaimed.



C	
040	
d's	

Údarás Nái s National Trar	siúnta l				1
Date 27/01/2023	Scale	1:500@A1 1:1000@A3		Checked MR	Ар
Project Code BCIDC	Origina	tor Code ARP	QMS Code	268401-00	
DO NOT	SCAL	.E USE FIGI	JRED DIMEN	NSIONS ONL	∟Y



4. ALL LEVELS ARE IN METRES ABOVE ORDNANCE DATUM (MALIN HEAD DATUM). SURVEY GRID AND ALL COORDINATES ARE IN IRISH TRANSVERSE MERCATOR. EXISTING DRAINAGE NETWORK IS BASED ON RECORDS FROM IRISH WATER. PHYSICAL DRAINAGE

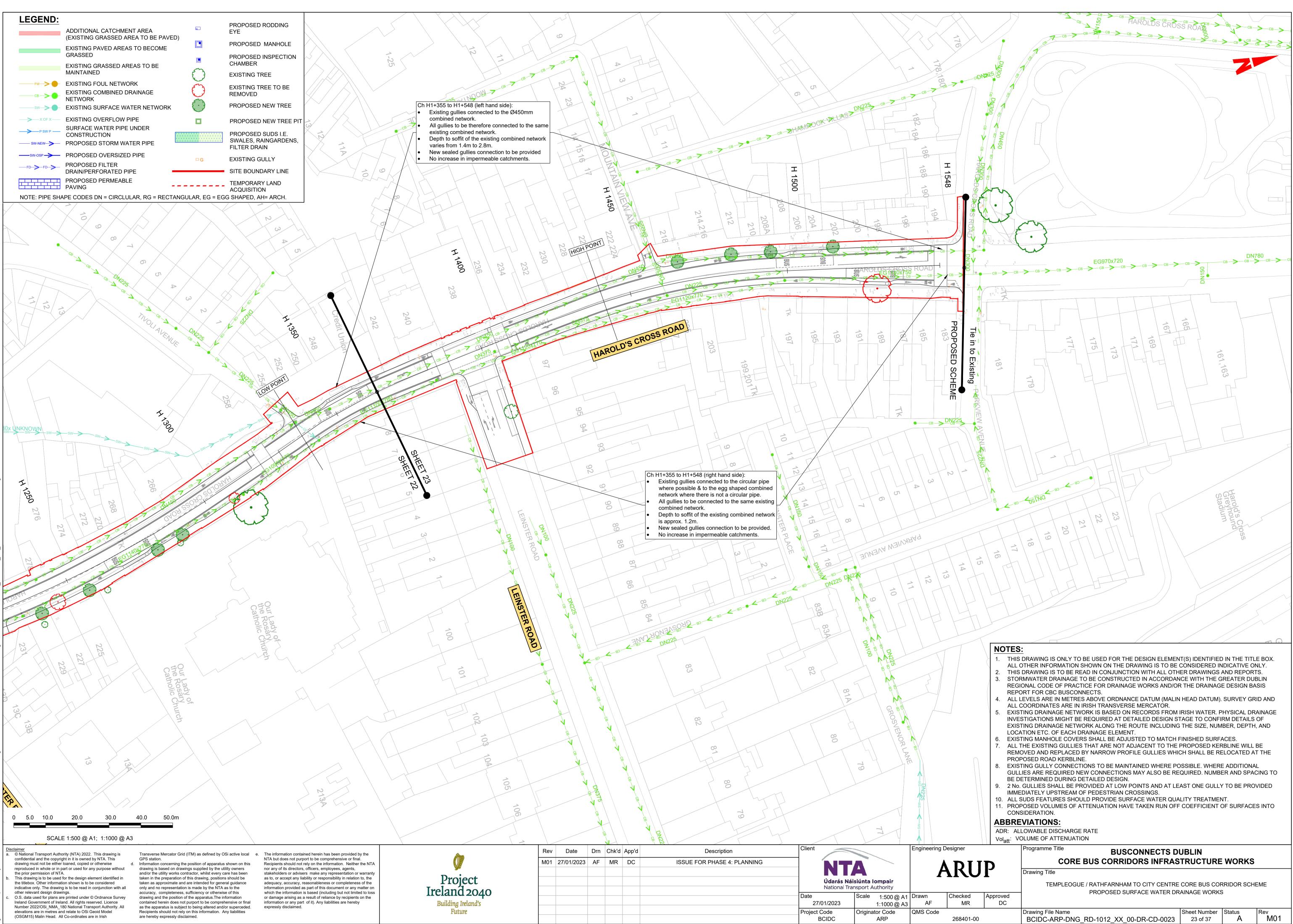
- INVESTIGATIONS MIGHT BE REQUIRED AT DETAILED DESIGN STAGE TO CONFIRM DETAILS OF EXISTING DRAINAGE NETWORK ALONG THE ROUTE INCLUDING THE SIZE, NUMBER, DEPTH, AND LOCATION ETC. OF EACH DRAINAGE ELEMENT.
- EXISTING MANHOLE COVERS SHALL BE ADJUSTED TO MATCH FINISHED SURFACES. ALL THE EXISTING GULLIES THAT ARE NOT ADJACENT TO THE PROPOSED KERBLINE WILL BE REMOVED AND REPLACED BY NARROW PROFILE GULLIES WHICH SHALL BE RELOCATED AT THE PROPOSED ROAD KERBLINE.
- EXISTING GULLY CONNECTIONS TO BE MAINTAINED WHERE POSSIBLE. WHERE ADDITIONAL GULLIES ARE REQUIRED NEW CONNECTIONS MAY ALSO BE REQUIRED. NUMBER AND SPACING TO BE DETERMINED DURING DETAILED DESIGN.
- 9. 2 No. GULLIES SHALL BE PROVIDED AT LOW POINTS AND AT LEAST ONE GULLY TO BE PROVIDED IMMEDIATELY UPSTREAM OF PEDESTRIAN CROSSINGS. 10. ALL SUDS FEATURES SHOULD PROVIDE SURFACE WATER QUALITY TREATMENT.
- 11. PROPOSED VOLUMES OF ATTENUATION HAVE TAKEN RUN OFF COEFFICIENT OF SURFACES INTO CONSIDERATION.

ABBREVIATIONS:

ADR: ALLOWABLE DISCHARGE RATE Volatt: VOLUME OF ATTENUATION

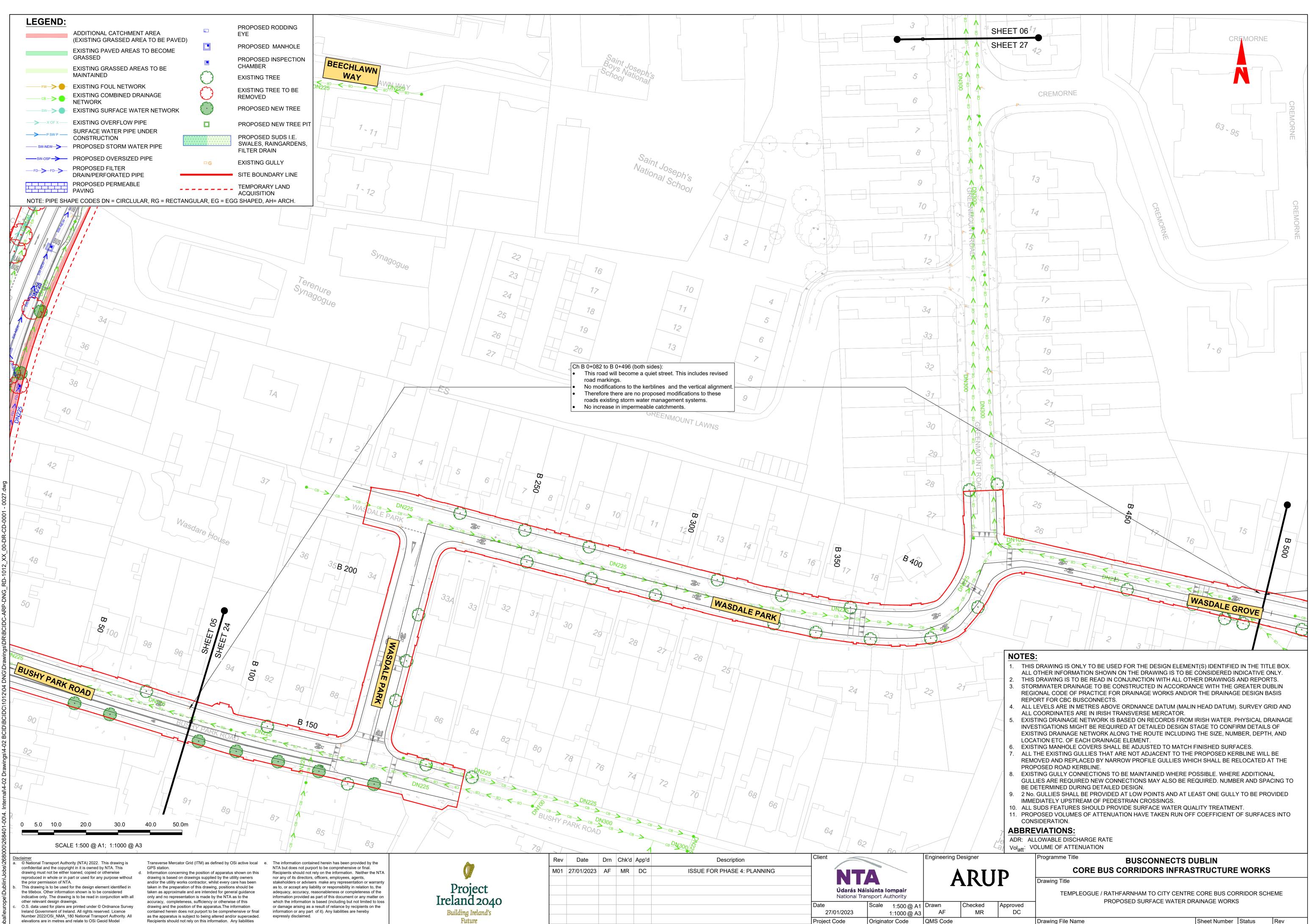
Programme Title **BUSCONNECTS DUBLIN** CORE BUS CORRIDORS INFRASTRUCTURE WORKS

J	r	Drawing Title									
		TEMPLEOGUE / RATHFARNHAM TO CITY CENTRE CORE BUS CORRIDOR SCHE PROPOSED SURFACE WATER DRAINAGE WORKS									
	Approved DC										
)		Drawing File Name BCIDC-ARP-DNG_RD-1012_XX_00-DR-CD-0022	Sheet Number 22 of 37	Status A	^{Rev} M01						
	V										



BCIDC	ARP	268401-
DO NOT	SCALE USE FIGU	JRED DIMENSIONS

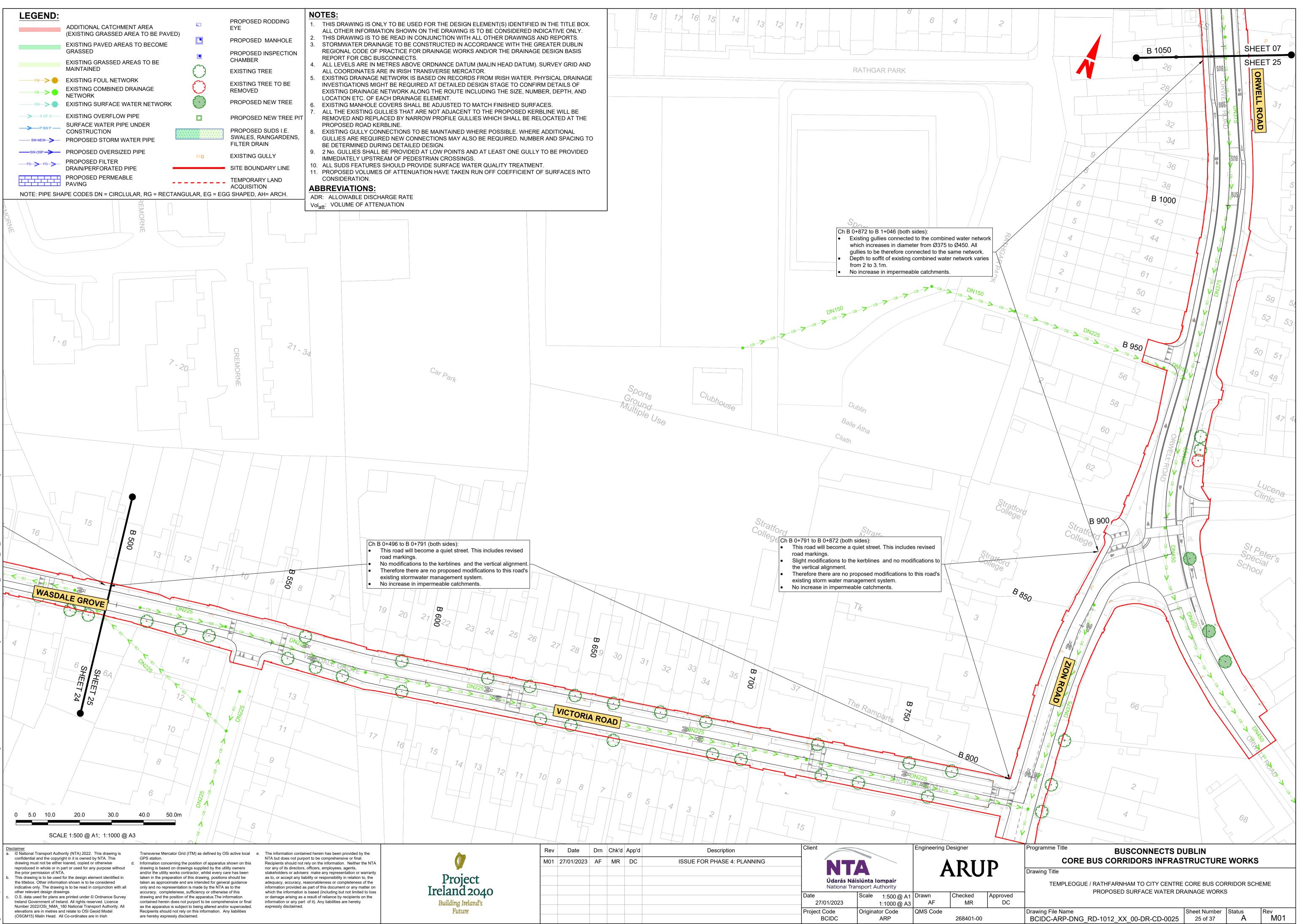
Drawing File Name	Sheet Number	Status	Rev
BCIDC-ARP-DNG_RD-1012_XX_00-DR-CD-0023	23 of 37	A	M01



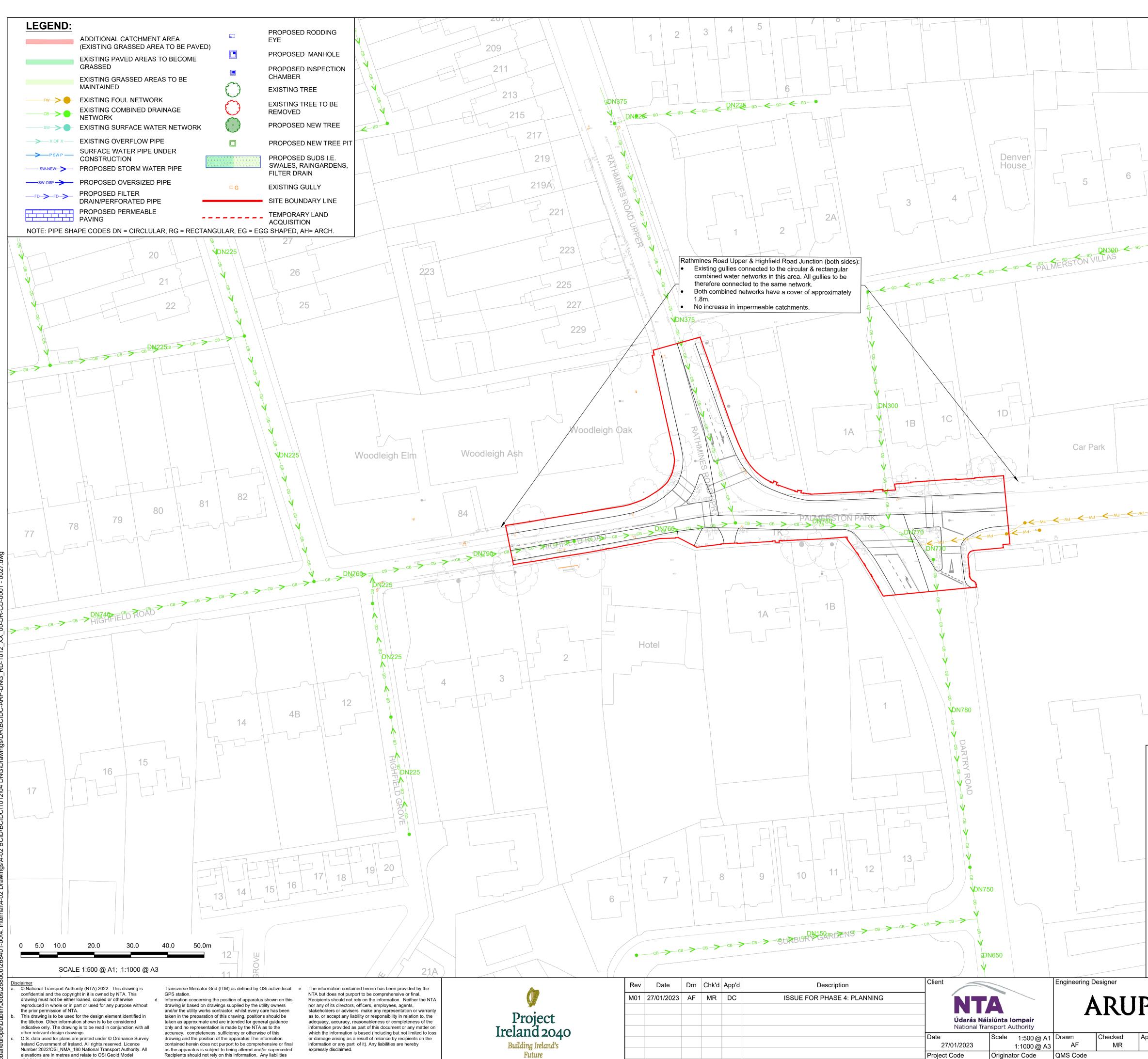
Recipients should not rely on this information. Any liabilities



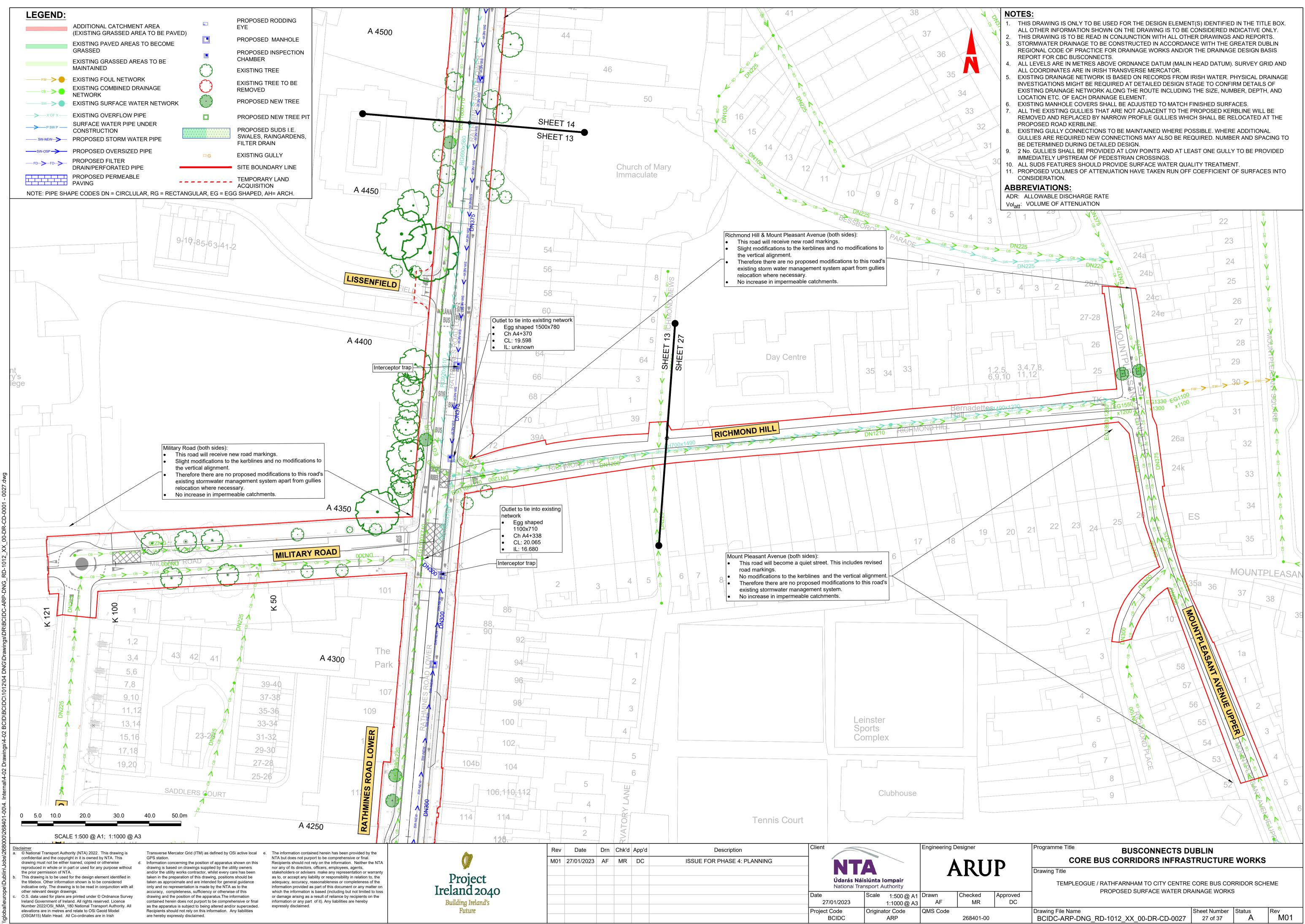
M01	27/01/2023	AF	MR	DC	ISSUE FOR PHASE 4: PLANNING					CORE BUS CORRIDORS INFRASTRUCTURE WORKS					
							Údarás Náisiúnta Iompair National Transport Authority			ľ	Drawing Title TEMPLEOGUE / RATHFARNHAM TO CITY CENTRE	E CORE BUS CORRIDOR S	SCHEME		
						Date 27/01/2023	Scale 1:500 @ A1 1:1000 @ A3	Drawn AF	Checked MR	Approved DC	PROPOSED SURFACE WATER DI	RAINAGE WORKS			
						Project Code BCIDC	Originator Code ARP	QMS Code	268401-00		Drawing File Name BCIDC-ARP-DNG_RD-1012_XX_00-DR-CD-0024	Sheet Number 24 of 37 A	Rev M01		

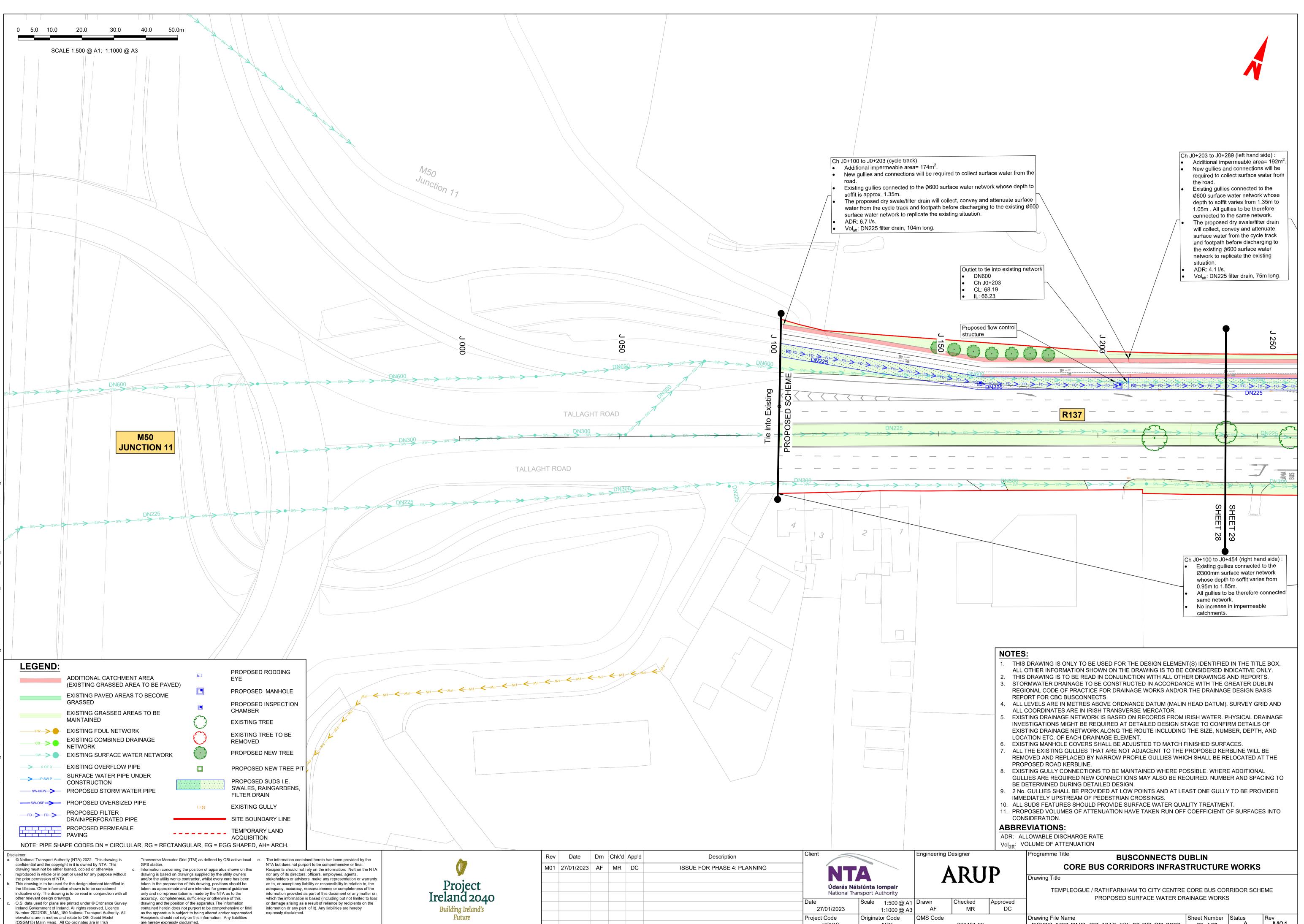


	Rev	Date	Drn	Chk'd	App'd	Description	Client				Engineering D	esigner
	M01	27/01/2023	AF	MR	DC	ISSUE FOR PHASE 4: PLANNING		NT	ARU			
`							_	Údarás Nái National Trai				
)							Date 27/	01/2023	Scale	1:500 @ A1 1:1000 @ A3	Drawn AF	Checked MR
							Project (E	Code 3CIDC	Originat	or Code ARP	QMS Code	268401-00



	Tennis Court Brookfield Tennis Club Car ERSTON PARK	Park	BALMERSTON GARDENS	
ALL C 2. THIS 3. STOF REGI REPC 4. ALL L ALL C 5. EXIST INVES EXIST LOCA 6. EXIST 7. ALL T REMC PROF 8. EXIST GULL BE DI 9. 2 No. IMME 10. ALL S 11. PROF CONS ABBRE ADR: AL	DRAWING IS ONLY TO BE USED FOR THE DESIGN ELEMEN DTHER INFORMATION SHOWN ON THE DRAWING IS TO BE DRAWING IS TO BE READ IN CONJUNCTION WITH ALL OTH MWATER DRAINAGE TO BE CONSTRUCTED IN ACCORDAN DNAL CODE OF PRACTICE FOR DRAINAGE WORKS AND/OF IRT FOR CBC BUSCONNECTS. EVELS ARE IN METRES ABOVE ORDNANCE DATUM (MALIN CORDINATES ARE IN IRISH TRANSVERSE MERCATOR. 'ING DRAINAGE NETWORK IS BASED ON RECORDS FROM I STIGATIONS MIGHT BE REQUIRED AT DETAILED DESIGN ST 'ING DRAINAGE NETWORK ALONG THE ROUTE INCLUDING TION ETC. OF EACH DRAINAGE ELEMENT. 'ING MANHOLE COVERS SHALL BE ADJUSTED TO MATCH F HE EXISTING GULLIES THAT ARE NOT ADJACENT TO THE I OVED AND REPLACED BY NARROW PROFILE GULLIES WHIC 'OSED ROAD KERBLINE. 'ING GULLY CONNECTIONS TO BE MAINTAINED WHERE PC IES ARE REQUIRED NEW CONNECTIONS MAY ALSO BE RE ETERMINED DURING DETAILED DESIGN. GULLIES SHALL BE PROVIDED AT LOW POINTS AND AT LE. DIATELY UPSTREAM OF PEDESTRIAN CROSSINGS. 'UDS FEATURES SHOULD PROVIDE SURFACE WATER QUA 'OSED VOLUMES OF ATTENUATION HAVE TAKEN RUN OFF SIDERATION. VIATIONS: OWABLE DISCHARGE RATE DUUME OF ATTENUATION Programme Title DRAWING TITLE TEMPLEOGUE / RATHFARNHAM TO CITY CENTRE PROPOSED SURFACE WATER DR Drawing File Name	CONSIDERED IN ER DRAWINGS / ICE WITH THE G THE DRAINAGI HEAD DATUM). IRISH WATER. P TAGE TO CONFIL THE SIZE, NUM FINISHED SURF/ PROPOSED KEF CH SHALL BE RE QUIRED. NUMBE AST ONE GULLY LITY TREATMEN COEFFICIENT O	IDICATIVE OI AND REPOR REATER DUI E DESIGN BA SURVEY GR PHYSICAL DR RM DETAILS IBER, DEPTH ACES. RBLINE WILL ELOCATED A E ADDITIONA ER AND SPACE TO BE PRO NT. DF SURFACE	NLY. TS. BLIN ASIS AID AND AINAGE OF OF AND BE T THE L CING TO VIDED SS INTO
I	BCIDC-ARP-DNG_RD-1012_XX_00-DR-CD-0026	26 of 37	A	M01





are hereby expressly disclaimed.

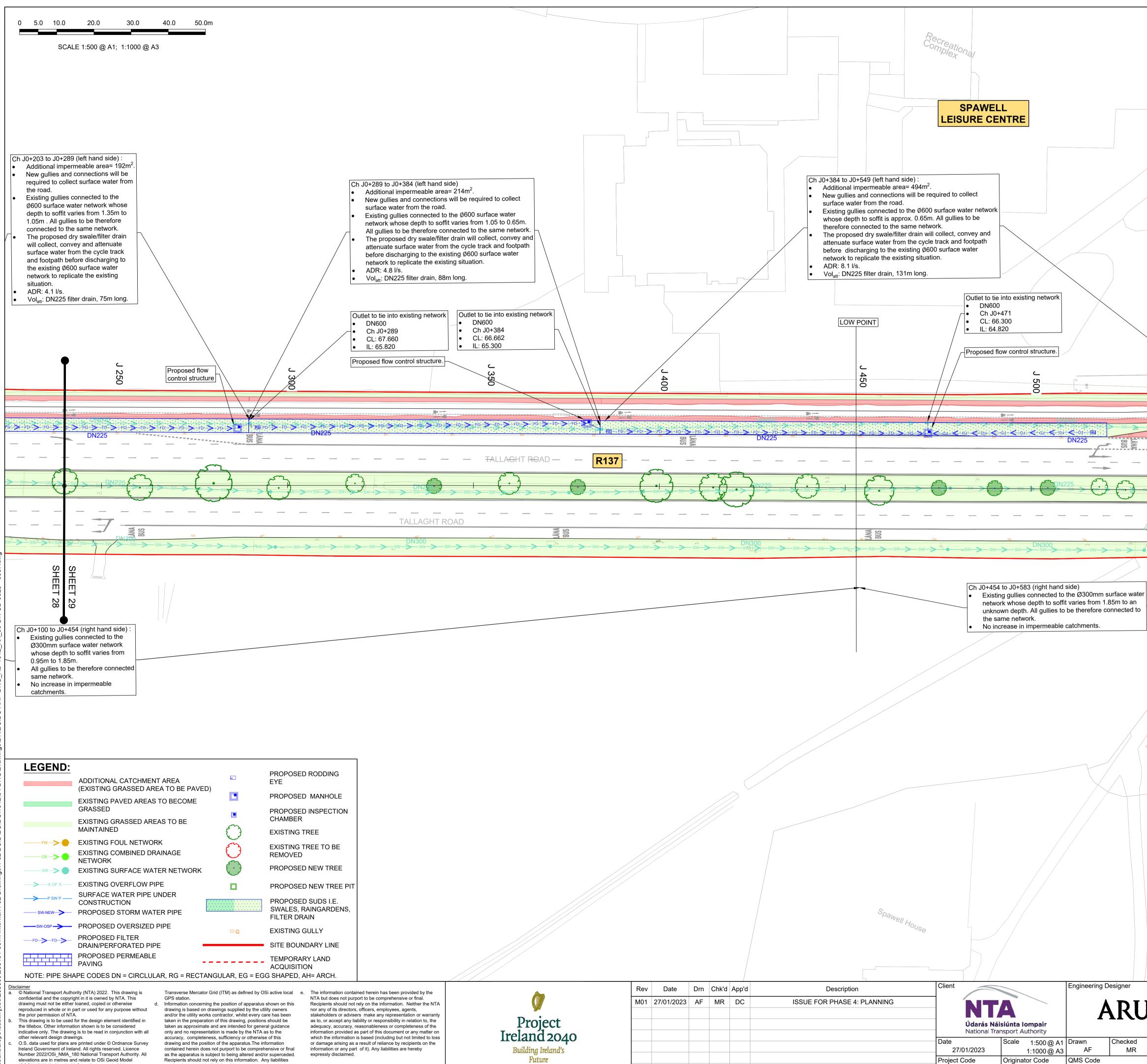
BCIDC	ARP	268401-00
DO NOT	SCALE USE FIGU	JRED DIMENSIONS ON

BCIDC-ARP-DNG_RD-1012_XX_00-DR-CD-0028

M01

Α

28 of 37



are hereby expressly disclaimed.

DO NOT	SCALE I	JSE FIGL	ENSIONS O

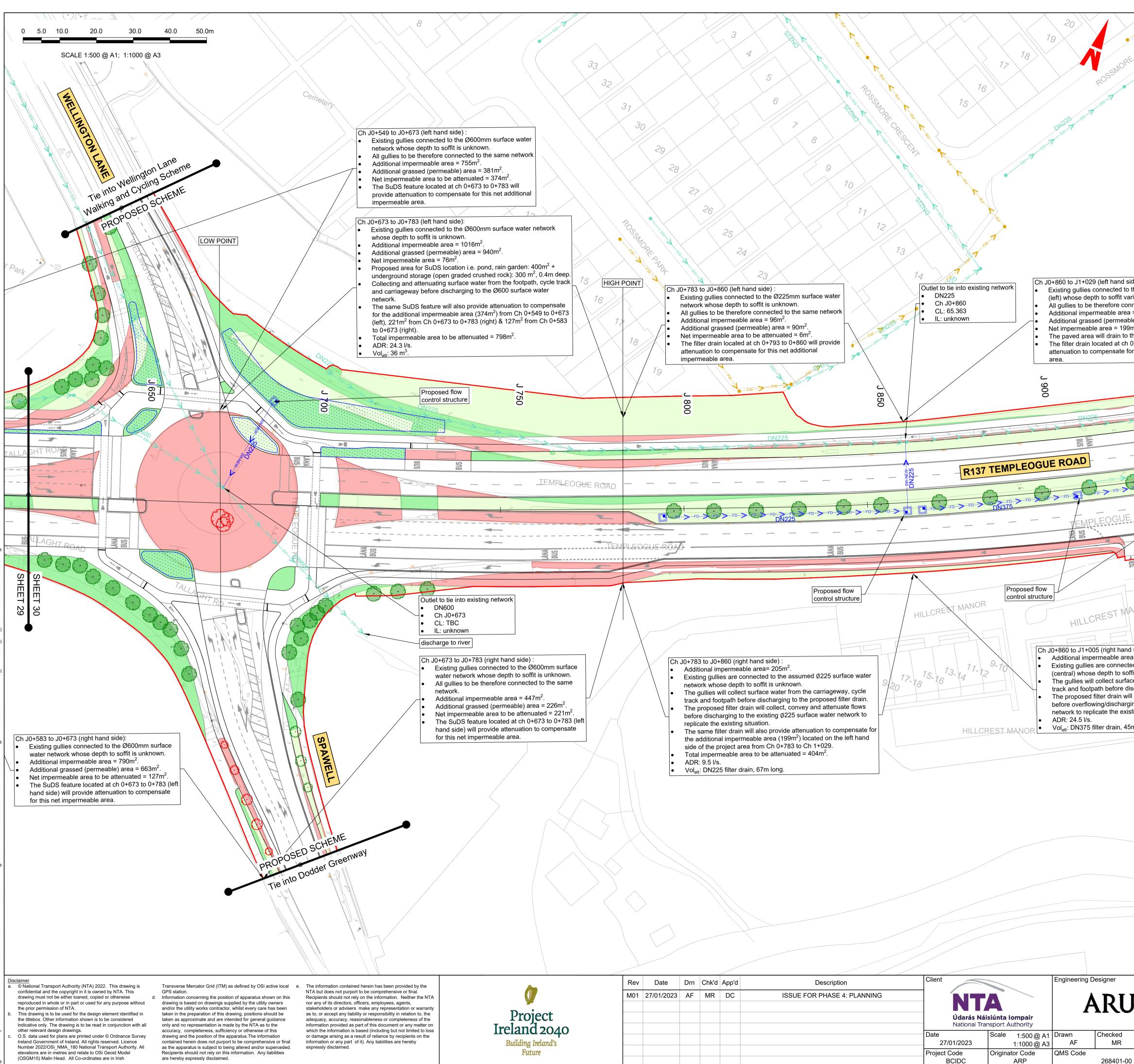
ARP

BCIDC

		Start A DIMASS	A W
	P	Car ark	
HIC	network whose depth to All gullies to be therefore Additional impermeable Additional grassed (perr Net impermeable area to The SuDS feature locate	ed to the Ø600mm surface water soffit is unknown. e connected to the same network area = $755m^2$.	
		Car Park	MH [
Car Park			
•	ر _ ° 550		the second se
	SHS9 sw-> 36W-3	SW,	
SW-ST			
		TALLA GHT F	RO
~~~~~~~~~~~~~~~~~~~~~~~~~~~~~~~~~~~~~~			
			GH
			SH
			GH
NOTES: 1. THIS DRA ALL OTHE 2. THIS DRA		ENT(S) IDENTIFIED IN THE TITLE BOX. BE CONSIDERED INDICATIVE ONLY. THER DRAWINGS AND REPORTS.	<u>SH</u>
NOTES: 1. THIS DRA ALL OTHE 2. THIS DRA 3. STORMW REGIONA REPORT	WING IS ONLY TO BE USED FOR THE DESIGN ELEMI ER INFORMATION SHOWN ON THE DRAWING IS TO B WING IS TO BE READ IN CONJUNCTION WITH ALL O ATER DRAINAGE TO BE CONSTRUCTED IN ACCORD. L CODE OF PRACTICE FOR DRAINAGE WORKS AND/ FOR CBC BUSCONNECTS.	ENT(S) IDENTIFIED IN THE TITLE BOX. BENT(S) IDEN	SH
NOTES: 1. THIS DRA ALL OTHE 2. THIS DRA 3. STORMW REGIONA REPORT 4. ALL LEVE ALL COOL 5. EXISTING INVESTIG	WING IS ONLY TO BE USED FOR THE DESIGN ELEMI ER INFORMATION SHOWN ON THE DRAWING IS TO BE WING IS TO BE READ IN CONJUNCTION WITH ALL O' ATER DRAINAGE TO BE CONSTRUCTED IN ACCORD L CODE OF PRACTICE FOR DRAINAGE WORKS AND/ FOR CBC BUSCONNECTS. ELS ARE IN METRES ABOVE ORDNANCE DATUM (MAL RDINATES ARE IN IRISH TRANSVERSE MERCATOR. DRAINAGE NETWORK IS BASED ON RECORDS FRO ATIONS MIGHT BE REQUIRED AT DETAILED DESIGN	ENT(S) IDENTIFIED IN THE TITLE BOX. BECONSIDERED INDICATIVE ONLY. THER DRAWINGS AND REPORTS. ANCE WITH THE GREATER DUBLIN (OR THE DRAINAGE DESIGN BASIS) LIN HEAD DATUM). SURVEY GRID AND MIRISH WATER. PHYSICAL DRAINAGE ISTAGE TO CONFIRM DETAILS OF	3H
NOTES: 1. THIS DRA ALL OTHE 2. THIS DRA 3. STORMW REGIONA REPORT 4. ALL LEVE ALL COOL 5. EXISTING INVESTIG EXISTING LOCATIOL 6. EXISTING	WING IS ONLY TO BE USED FOR THE DESIGN ELEMI ENVIRONMENT OF THE DESIGN ELEMINE ENVIRONMENT OF THE DE	ENT(S) IDENTIFIED IN THE TITLE BOX. BECONSIDERED INDICATIVE ONLY. THER DRAWINGS AND REPORTS. ANCE WITH THE GREATER DUBLIN OR THE DRAWINGS AND REPORTS. AND REPORTS. AN	GH
NOTES: 1. THIS DRA ALL OTHE 2. THIS DRA 3. STORMW REGIONA REPORT 4. ALL LEVE ALL COOL 5. EXISTING INVESTIG EXISTING INVESTIG EXISTING INVESTIG EXISTING INVESTIG EXISTING INVESTIG EXISTING INVESTIG EXISTING INVESTIG EXISTING INVESTIG EXISTING INVESTIG EXISTING INVESTIG EXISTING INVESTIG EXISTING INVESTIG EXISTING INVESTIG EXISTING INVESTIG EXISTING INVESTIG EXISTING INVESTIG EXISTING INVESTIG EXISTING INVESTIG EXISTING INVESTIG EXISTING INVESTIG EXISTING INVESTIG EXISTING INVESTIG EXISTING INVESTIG EXISTING INVESTIG EXISTING INVESTIG EXISTING INVESTIG EXISTING INVESTIG EXISTING INVESTIG INVESTIG EXISTING INVESTIG INVESTIG INVESTIG INVESTIG INVESTIG INVESTIG INVESTIG INVESTIG INVESTIG INVESTIG INVESTIG INVESTIG INVESTIG INVESTIG INVESTIG INVESTIG INVESTIG INVESTIG INVESTIG INVESTIG INVESTIG INVESTIG INVESTIG INVESTIG INVESTIG INVESTIG INVESTIG INVESTIG INVESTIG INVESTIG INVESTIG INVESTIG INVESTIG INVESTIG INVESTIG INVESTIG INVESTIG INVESTIG INVESTIG INVESTIG INVESTIG INVESTIG INVESTIG INVESTIG INVESTIG INVESTIG INVESTIG INVESTIG INVESTIG INVESTIG INVESTIG INVESTIG INVESTIG INVESTIG INVESTIG INVESTIG INVESTIG INVESTIG INVESTIG INVESTIG INVESTIG INVESTIG INVESTIG INVESTIG INVESTIG INVESTIG INVESTIG INVESTIG INVESTIG INVESTIG INVESTIG INVESTIG INVESTIG INVESTIG INVESTIG INVESTIG INVESTIG INVESTIG INVESTIG INVESTIG INVESTIG INVESTIG INVESTIG INVESTIG INVESTIG INVESTIG INVESTIG INVESTIG INVESTIG INVESTIG INVESTIG INVESTIG INVESTIG INVESTIG INVESTIG INVESTIG INVESTIG INVESTIG INVESTIG INVESTIG INVESTIG INVESTIG INVESTIG INVESTIG INVESTIG INVESTIG INVESTIG INVESTIG INVESTIG INVESTIG INVESTIG INVESTIG INVESTIG INVESTIG INVESTIG INVESTIG INVESTIG INVESTIG INVESTIG INVESTIG INVESTIG INVESTIG INVESTIG INVESTIG INVESTIG INVESTIG INVESTIG INVESTIG INVESTIG INVESTIG INVESTIG INVESTIG INVESTIG INVESTIG INVESTIG INVESTIG INVESTI	WING IS ONLY TO BE USED FOR THE DESIGN ELEMI ER INFORMATION SHOWN ON THE DRAWING IS TO BE WING IS TO BE READ IN CONJUNCTION WITH ALL OU ATER DRAINAGE TO BE CONSTRUCTED IN ACCORD L CODE OF PRACTICE FOR DRAINAGE WORKS AND/ FOR CBC BUSCONNECTS. LIS ARE IN METRES ABOVE ORDNANCE DATUM (MAI RDINATES ARE IN IRISH TRANSVERSE MERCATOR. B DRAINAGE NETWORK IS BASED ON RECORDS FRO AATIONS MIGHT BE REQUIRED AT DETAILED DESIGN & DRAINAGE NETWORK ALONG THE ROUTE INCLUDIN N ETC. OF EACH DRAINAGE ELEMENT. B MANHOLE COVERS SHALL BE ADJUSTED TO MATCH EXISTING GULLIES THAT ARE NOT ADJACENT TO TH D AND REPLACED BY NARROW PROFILE GULLIES W ED ROAD KERBLINE.	ENT(S) IDENTIFIED IN THE TITLE BOX. BECONSIDERED INDICATIVE ONLY. THER DRAWINGS AND REPORTS. ANCE WITH THE GREATER DUBLIN (OR THE DRAINAGE DESIGN BASIS) LIN HEAD DATUM). SURVEY GRID AND MI RISH WATER. PHYSICAL DRAINAGE ISTAGE TO CONFIRM DETAILS OF NG THE SIZE, NUMBER, DEPTH, AND H FINISHED SURFACES. HE PROPOSED KERBLINE WILL BE HICH SHALL BE RELOCATED AT THE	SH
NOTES: 1. THIS DRA ALL OTHE 2. THIS DRA 3. STORMW REGIONA REPORT 4. ALL LEVE ALL COOL 5. EXISTING INVESTIG EXISTING INVESTIG EXISTING INVESTIG EXISTING INVESTIG EXISTING INVESTIG EXISTING INVESTIG EXISTING INVESTIG EXISTING INVESTIG EXISTING INVESTIG EXISTING INVESTIG EXISTING INVESTIG EXISTING INVESTIG EXISTING INVESTIG EXISTING INVESTIG EXISTING INVESTIG EXISTING INVESTIG EXISTING INVESTIG EXISTING INVESTIG EXISTING INVESTIG EXISTING INVESTIG EXISTING INVESTIG EXISTING INVESTIG EXISTING INVESTIG EXISTING INVESTIG EXISTING INVESTIG EXISTING INVESTIG EXISTING INVESTIG EXISTING INVESTIG EXISTING INVESTIG EXISTING INVESTIG EXISTING INVESTIG EXISTING INVESTIG EXISTING INVESTIG EXISTING INVESTIG EXISTING INVESTIG EXISTING INVESTIG EXISTING INVESTIG EXISTING INVESTIG EXISTING INVESTIG EXISTING INVESTIG EXISTING INVESTIG EXISTING INVESTIG EXISTING INVESTIG EXISTING INVESTIG EXISTING INVESTIG EXISTING INVESTIG INVESTIG EXISTING INVESTIG EXISTING INVESTIG INVESTIG EXISTING INVESTIG INVESTIG INVESTIG INVESTIG INVESTIG INVESTIG INVESTIG INVESTIG INVESTIG INVESTIG INVESTIG INVESTIG INVESTIG INVESTIG INVESTIG INVESTIG INVESTIG INVESTIG INVESTIG INVESTIG INVESTIG INVESTIG INVESTIG INVESTIG INVESTIG INVESTIG INVESTIG INVESTIG INVESTIG INVESTIG INVESTIG INVESTIG INVESTIG INVESTIG INVESTIG INVESTIG INVESTIG INVESTIG INVESTIG INVESTIG INVESTIG INVESTIG INVESTIG INVESTIG INVESTIG INVESTIG INVESTIG INVESTIG INVESTIG INVESTIG INVESTIG INVESTIG INVESTIG INVESTIG INVESTIG INVESTIG INVESTIG INVESTIG INVESTIG INVESTIG INVESTIG INVESTIG INVESTIG INVESTIG INVESTIG INVESTIG INVESTIG INVESTIG INVESTIG INVESTIG INVESTIG INVESTIG INVESTIG INVESTIG INVESTIG INVESTIG INVESTIG INVESTIG INVESTIG INVESTIG INVESTIG INVESTIG INVESTIG INVESTIG INVESTIG INVESTIG INVESTIG INVESTIG INVESTIG INVESTIG INVESTIG INVESTIG INVESTIG INVESTIG INVESTIG INVESTIG	WING IS ONLY TO BE USED FOR THE DESIGN ELEMI ENVIRONMENT OF THE DESIGN ELEMI ELEMINATES ARE IN REST THE ADATOCHTOR TO FOR CBC BUSCONNECTS. ELS ARE IN METRES ABOVE ORDNANCE DATUM (MAL RDINATES ARE IN RISH TRANSVERSE MERCATOR. 5 DRAINAGE NETWORK ALONG THE ROUTE INCLUDIR N ETC. OF EACH DRAINAGE ELEMENT. 5 DRAINAGE NETWORK ALONG THE ROUTE INCLUDIR N ETC. OF EACH DRAINAGE ELEMENT. 5 DRAINAGE NETWORK ALONG THE ROUTE INCLUDIR N ETC. OF EACH DRAINAGE ELEMENT. 5 DRAINAGE NETWORK ALONG THE ROUTE INCLUDIR N ETC. OF EACH DRAINAGE ELEMENT. 5 DRAINAGE NETWORK ALONG THE ROUTE INCLUDIR N ETC. OF EACH DRAINAGE ELEMENT. 5 DRAINAGE NETWORK ALONG THE ROUTE INCLUDIR N ETC. OF EACH DRAINAGE ELEMENT. 5 DRAINAGE NETWORK ALONG THE ROUTE INCLUDIR N ETC. OF EACH DRAINAGE THE ADJUSTED TO MATCH D AND REPLACED BY NARROW PROFILE GULLIES WE ED ROAD KERBLINE. 6 GULLY CONNECTIONS TO BE MAINTAINED WHERE ARE REQUIRED NEW CONNECTIONS MAY ALSO BE FR RMINED DURING DETAILED DESIGN.	ENT(S) IDENTIFIED IN THE TITLE BOX. BENT(S) IDENTIFIED IN THE TITLE BOX. BE CONSIDERED INDICATIVE ONLY. THER DRAWINGS AND REPORTS. MACE WITH THE GREATER DUBLIN (OR THE DRAINAGE DESIGN BASIS) LIN HEAD DATUM). SURVEY GRID AND MIRISH WATER. PHYSICAL DRAINAGE IS TAGE TO CONFIRM DETAILS OF NG THE SIZE, NUMBER, DEPTH, AND HINISHED SURFACES. IE PROPOSED KERBLINE WILL BE HICH SHALL BE RELOCATED AT THE POSSIBLE. WHERE ADDITIONAL REQUIRED. NUMBER AND SPACING TO	GH
NOTES: 1. THIS DRA ALL OTHE 2. THIS DRA 3. STORMW REGIONA REPORT 4. ALL LEVE ALL COOL 5. EXISTING INVESTIG EXISTING INVESTIG EXISTING INVESTIG EXISTING INVESTIG EXISTING INVESTIG EXISTING INVESTIG EXISTING INVESTIG EXISTING INVESTIG EXISTING INVESTIG EXISTING INVESTIG EXISTING INVESTIG EXISTING INVESTIG EXISTING INVESTIG EXISTING INVESTIG EXISTING INVESTIG EXISTING INVESTIG EXISTING INVESTIG EXISTING INVESTIG EXISTING INVESTIG EXISTING INVESTIG EXISTING INVESTIG EXISTING INVESTIG EXISTING INVESTIG INVESTIG EXISTING INVESTIG EXISTING INVESTIG INVESTIG INVESTIG INVESTIG INVESTIG INVESTIG INVESTIG INVESTIG INVESTIG INVESTIG INVESTIG INVESTIG INVESTIG INVESTIG INVESTIG INVESTIG INVESTIG INVESTIG INVESTIG INVESTIG INVESTIG INVESTIG INVESTIG INVESTIG INVESTIG INVESTIG INVESTIG INVESTIG INVESTIG INVESTIG INVESTIG INVESTIG INVESTIG INVESTIG INVESTIG INVESTIG INVESTIG INVESTIG INVESTIG INVESTIG INVESTIG INVESTIG INVESTIG INVESTIG INVESTIG INVESTIG INVESTIG INVESTIG INVESTIG INVESTIG INVESTIG INVESTIG INVESTIG INVESTIG INVESTIG INVESTIG INVESTIG INVESTIG INVESTIG INVESTIG INVESTIG INVESTIG INVESTIG INVESTIG INVESTIG INVESTIG INVESTIG INVESTIG INVESTIG INVESTIG INVESTIG INVESTIG INVESTIG INVESTIG INVESTIG INVESTIG INVESTIG INVESTIG INVESTIG INVESTIG INVESTIG INVESTIG INVESTIG INVESTIG INVESTIG INVESTIG INVESTIG INVESTIG INVESTIG INVESTIG INVESTIG INVESTIG INVESTIG INVESTIG INVESTIG INVESTIG INVESTIG INVESTIG INVESTIG INVESTIG INVESTIG INVESTIG INVESTIG INVESTIG INVESTIG INVESTIG INVESTIG INVESTIG INVESTIG INVESTIG INVESTIG INVESTIG INVESTIG INVESTIG INVESTIG INVESTIG INVESTIG INVESTIG INVESTIG INVESTIG INVESTIG INVESTIG INVESTIG INVESTIG INVESTIG INVESTIG INVESTIG INVESTIG INVESTIG INVESTIG INVESTIG INVESTIG INVESTIG INVESTIG INVESTIG INVESTIG INVESTIG INVESTIG INVESTIG INVESTIG INVESTIG INVESTIG INVESTIG INVESTIG INVESTI	WING IS ONLY TO BE USED FOR THE DESIGN ELEMI ER INFORMATION SHOWN ON THE DRAWING IS TO B WING IS TO BE READ IN CONJUNCTION WITH ALL O' ATER DRAINAGE TO BE CONSTRUCTED IN ACCORD L CODE OF PRACTICE FOR DRAINAGE WORKS AND/ FOR CBC BUSCONNECTS. ILS ARE IN METRES ABOVE ORDNANCE DATUM (MAL RDINATES ARE IN IRISH TRANSVERSE MERCATOR. O PRAINAGE NETWORK IS BASED ON RECORDS FRO ATIONS MIGHT BE REQUIRED AT DETAILED DESIGN O PRAINAGE NETWORK IS BASED ON RECORDS FRO ATIONS MIGHT BE REQUIRED AT DETAILED DESIGN O PRAINAGE NETWORK IS BASED ON RECORDS FRO ATIONS MIGHT BE REQUIRED AT DETAILED DESIGN O PRAINAGE NETWORK ALONG THE ROUTE INCLUDIN N ETC. OF EACH DRAINAGE ELEMENT. IS MANHOLE COVERS SHALL BE ADJUSTED TO MATCI EXISTING GULLIES THAT ARE NOT ADJACENT TO TH D AND REPLACED BY NARROW PROFILE GULLIES W ED ROAD KERBLINE. GOULLY CONNECTIONS TO BE MAINTAINED WHERE ARE REQUIRED NEW CONNECTIONS MAY ALSO BE F RMINED DURING DETAILED DESIGN. LIES SHALL BE PROVIDED AT LOW POINTS AND AT IELY UPSTREAM OF PEDESTRIAN CROSSINGS. S FEATURES SHOULD PROVIDE SURFACE WATER QU	ENT(S) IDENTIFIED IN THE TITLE BOX. BENT(S) IDENTIFIED SURFACES. BENT(S) IDENTIFIED SURFACES. B	SH
NOTES: 1. THIS DRA ALL OTHE 2. THIS DRA 3. STORMW REGIONA REPORT 4. ALL LEVE ALL COOL 5. EXISTING INVESTIG EXISTING INVESTIG EXISTING INVESTIG EXISTING INVESTIG EXISTING INVESTIG EXISTING INVESTIG EXISTING INVESTIG EXISTING INVESTIG EXISTING INVESTIG EXISTING INVESTIG EXISTING INVESTIG EXISTING INVESTIG EXISTING INVESTIG EXISTING INVESTIG EXISTING INVESTIG EXISTING INVESTIG EXISTING INVESTIG EXISTING INVESTIG EXISTING INVESTIG EXISTING INVESTIG EXISTING INVESTIG EXISTING INVESTIG EXISTING INVESTIG INVESTIG EXISTING INVESTIG INVESTIG INVESTIG INVESTIG INVESTIG INVESTIG INVESTIG INVESTIG INVESTIG INVESTIG INVESTIG INVESTIG INVESTIG INVESTIG INVESTIG INVESTIG INVESTIG INVESTIG INVESTIG INVESTIG INVESTIG INVESTIG INVESTIG INVESTIG INVESTIG INVESTIG INVESTIG INVESTIG INVESTIG INVESTIG INVESTIG INVESTIG INVESTIG INVESTIG INVESTIG INVESTIG INVESTIG INVESTIG INVESTIG INVESTIG INVESTIG INVESTIG INVESTIG INVESTIG INVESTIG INVESTIG INVESTIG INVESTIG INVESTIG INVESTIG INVESTIG INVESTIG INVESTIG INVESTIG INVESTIG INVESTIG INVESTIG INVESTIG INVESTIG INVESTIG INVESTIG INVESTIG INVESTIG INVESTIG INVESTIG INVESTIG INVESTIG INVESTIG INVESTIG INVESTIG INVESTIG INVESTIG INVESTIG INVESTIG INVESTIG INVESTIG INVESTIG INVESTIG INVESTIG INVESTIG INVESTIG INVESTIG INVESTIG INVESTIG INVESTIG INVESTIG INVESTIG INVESTIG INVESTIG INVESTIG INVESTIG INVESTIG INVESTIG INVESTIG INVESTIG INVESTIG INVESTIG INVESTIG INVESTIG INVESTIG INVESTIG INVESTIG INVESTIG INVESTIG INVESTIG INVESTIG INVESTIG INVESTIG INVESTIG INVESTIG INVESTIG INVESTIG INVESTIG INVESTIG INVESTIG INVESTIG INVESTIG INVESTIG INVESTIG INVESTIG INVESTIG INVESTIG INVESTIG INVESTIG INVESTIG INVESTIG INVESTIG INVESTIG INVESTIG INVESTIG INVESTIG INVESTIG INVESTIG INVESTIG INVESTIG INVESTIG INVESTIG INVESTIG INVESTIG INVESTIG INVESTIG INVESTIG INVESTIG INVESTIG INVESTIG INVESTIG INVESTI	WING IS ONLY TO BE USED FOR THE DESIGN ELEMI ENDINE STORE AND	ENT(S) IDENTIFIED IN THE TITLE BOX. BENT(S) IDENTIFIED SURFACES. BENT(S) IDENTIFIED SURFACES. B	GH
NOTES: 1. THIS DRA ALL OTHE 2. THIS DRA 3. STORMW REGIONA REPORT 4. ALL LEVE ALL COOL 5. EXISTING LOCATION 6. EXISTING LOCATION 6. EXISTING LOCATION 6. EXISTING LOCATION 6. EXISTING LOCATION 6. EXISTING LOCATION 6. EXISTING LOCATION 6. EXISTING LOCATION 6. EXISTING UCATION 6. EXISTING UCATION 6. EXISTING UCATION 1. ALL SUDS 1. PROPOSE 8. EXISTING GULLIES BE DETER 9. 2 No. GUL IMMEDIAT 10. ALL SUDS 11. PROPOSE CONSIDE ABBREVIA	WING IS ONLY TO BE USED FOR THE DESIGN ELEMI THE ADDATES AND AT ADDATES AND A	ENT(S) IDENTIFIED IN THE TITLE BOX. BENT(S) IDENTIFIED SURFACES. BENT(S) IDENTIFIED SURFACES. B	SH
NOTES: NOTES: NOTES: NUMERCINA NUMERCIONA NUMERCIONA NUMERCIONA NUMERCIONA NUMERCIONA NUMERCIONA NUMERCIONA NUMERCIONA NUMERCIONA NUMERCIONA NUMERCIONA NUMERCIONA NUMERCIONA NUMERCIONA NUMERCIONA NUMERCIONA NUMERCIONA NUMERCIONA NUMERCIONA NUMERCIONA NUMERCIONA NUMERCIONA NUMERCIONA NUMERCIONA NUMERCIONA NUMERCIONA NUMERCIONA NUMERCIONA NUMERCIONA NUMERCIONA NUMERCIONA NUMERCIONA NUMERCIONA NUMERCIONA NUMERCIONA NUMERCIONA NUMERCIONA NUMERCIONA NUMERCIONA NUMERCIONA NUMERCIONA NUMERCIONA NUMERCIONA NUMERCIONA NUMERCIONA NUMERCIONA NUMERCIONA NUMERCIONA NUMERCIONA NUMERCIONA NUMERCIONA NUMERCIONA NUMERCIONA NUMERCIONA NUMERCIONA NUMERCIONA NUMERCIONA NUMERCIONA NUMERCIONA NUMERCIONA NUMERCIONA NUMERCIONA NUMERCIONA NUMERCIONA NUMERCIONA NUMERCIONA NUMERCIONA NUMERCIONA NUMERCIONA NUMERCIONA NUMERCIONA NUMERCIONA NUMERCIONA NUMERCIONA NUMERCIONA NUMERCIONA NUMERCIONA NUMERCIONA NUMERCIONA NUMERCIONA NUMERCIONA NUMERCIONA NUMERCIONA NUMERCIONA NUMERCIONA NUMERCIONA NUMERCIONA NUMERCIONA NUMERCIONA NUMERCIONA NUMERCIONA NUMERCIONA NUMERCIONA NUMERCIONA NUMERCIONA NUMERCIONA NUMERCIONA NUMERCIONA NUMERCIONA NUMERCIONA NUMERCIONA NUMERCIONA NUMERCIONA NUMERCIONA NUMERCIONA NUMERCIONA NUMERCIONA NUMERCIONA NUMERCIONA NUMERCIONA NUMERCIONA NUMERCIONA NUMERCIONA NUMERCIONA NUMERCIONA NUMERCIONA NUMERCIONA NUMERCIONA NUMERCIONA NUMERCIONA NUMERCIONA NUMERCIONA NUMERCIONA NUMERCIONA NUMERCIONA NUMERCIONA NUMERCIONA NUMERCIONA NUMERCIONA NUMERCIONA NUMERCIONA NUMERCIONA NUMERCIONA NUMERCIONA NUMERCIONA NUMERCIONA NUMERCIONA NUMERCIONA NUMERCIONA NUMERCIONA NUMERCIONA NUMERCIONA NUMERCIONA NUMERCIONA NUMERCIONA NUMERCIONA NUMERCIONA NUMERCIONA NUMERCIONA NUMERCIONA NUMERCIONA NUMERCIONA NUMERCIONA NUMERCIONA NUMERCIONA NUMERCIONA NUMERCIONA NUMERCIONA NUMERCIONA NUMERCIONA NUMERCIONA NUMERCIONA NUMERCIONA NUMERCIONA NUMERCIONA NUMERCIONA NUMERCIONA NUMERCI	WING IS ONLY TO BE USED FOR THE DESIGN ELEMI ENVING IS ONLY TO BE USED FOR THE DESIGN ELEMI ENVING IS ONLY TO BE USED FOR THE DESIGN ELEMI ENVING IS TO BE READ IN CONJUNCTION WITH ALL OF ATER DRAINAGE TO BE CONSTRUCTED IN ACCORD LODE OF PRACTICE FOR DRAINAGE WORKS AND/ FOR CBC BUSCONNECTS. ILS ARE IN METRES ABOVE ORDNANCE DATUM (MAI ROINATES ARE IN IRISH TRANSVERSE MERCATOR. DRAINAGE NETWORK IS BASED ON RECORDS FRO ATIONS MIGHT BE REQUIRED AT DETAILED DESIGN DRAINAGE NETWORK IS BASED ON RECORDS FRO ATIONS MIGHT BE REQUIRED AT DETAILED DESIGN DRAINAGE NETWORK ALONG THE ROUTE INCLUDI NETC. OF EACH DRAINAGE ELEMENT. MANHOLE COVERS SHALL BE ADJUSTED TO MATCH EXISTING GULLIES THAT ARE NOT ADJACENT TO TH D AND REPLACED BY NARROW PROFILE GULLIES WI DO AND REPLACED BY NARROW PROFILE GULLIES WI DO AND REPLACED DESIGN. LIES SHALL BE PROVIDED AT LOW POINTS AND AT IFELY UPSTREAM OF PEDESTRIAN CROSSINGS. DE FATURES SHOULD PROVIDE SURFACE WATER QU DO VOLUMES OF ATTENUATION HAVE TAKEN RUN O RATION. ATION.	BUT(S) IDENTIFIED IN THE TITLE BOX. BOX STORED INDICATIVE ONLY. THER DRAWINGS AND REPORTS. DACE WITH THE GREATER DUBLIN OR THE DRAWINGS AND REPORTS. DUBLIN	GH
NOTES: NOTES: NOTES: NUMERCINA NUMERCIONA NUMERCIONA NUMERCIONA NUMERCIONA NUMERCIONA NUMERCIONA NUMERCIONA NUMERCIONA NUMERCIONA NUMERCIONA NUMERCIONA NUMERCIONA NUMERCIONA NUMERCIONA NUMERCIONA NUMERCIONA NUMERCIONA NUMERCIONA NUMERCIONA NUMERCIONA NUMERCIONA NUMERCIONA NUMERCIONA NUMERCIONA NUMERCIONA NUMERCIONA NUMERCIONA NUMERCIONA NUMERCIONA NUMERCIONA NUMERCIONA NUMERCIONA NUMERCIONA NUMERCIONA NUMERCIONA NUMERCIONA NUMERCIONA NUMERCIONA NUMERCIONA NUMERCIONA NUMERCIONA NUMERCIONA NUMERCIONA NUMERCIONA NUMERCIONA NUMERCIONA NUMERCIONA NUMERCIONA NUMERCIONA NUMERCIONA NUMERCIONA NUMERCIONA NUMERCIONA NUMERCIONA NUMERCIONA NUMERCIONA NUMERCIONA NUMERCIONA NUMERCIONA NUMERCIONA NUMERCIONA NUMERCIONA NUMERCIONA NUMERCIONA NUMERCIONA NUMERCIONA NUMERCIONA NUMERCIONA NUMERCIONA NUMERCIONA NUMERCIONA NUMERCIONA NUMERCIONA NUMERCIONA NUMERCIONA NUMERCIONA NUMERCIONA NUMERCIONA NUMERCIONA NUMERCIONA NUMERCIONA NUMERCIONA NUMERCIONA NUMERCIONA NUMERCIONA NUMERCIONA NUMERCIONA NUMERCIONA NUMERCIONA NUMERCIONA NUMERCIONA NUMERCIONA NUMERCIONA NUMERCIONA NUMERCIONA NUMERCIONA NUMERCIONA NUMERCIONA NUMERCIONA NUMERCIONA NUMERCIONA NUMERCIONA NUMERCIONA NUMERCIONA NUMERCIONA NUMERCIONA NUMERCIONA NUMERCIONA NUMERCIONA NUMERCIONA NUMERCIONA NUMERCIONA NUMERCIONA NUMERCIONA NUMERCIONA NUMERCIONA NUMERCIONA NUMERCIONA NUMERCIONA NUMERCIONA NUMERCIONA NUMERCIONA NUMERCIONA NUMERCIONA NUMERCIONA NUMERCIONA NUMERCIONA NUMERCIONA NUMERCIONA NUMERCIONA NUMERCIONA NUMERCIONA NUMERCIONA NUMERCIONA NUMERCIONA NUMERCIONA NUMERCIONA NUMERCIONA NUMERCIONA NUMERCIONA NUMERCIONA NUMERCIONA NUMERCIONA NUMERCIONA NUMERCIONA NUMERCIONA NUMERCIONA NUMERCIONA NUMERCIONA NUMERCIONA NUMERCIONA NUMERCIONA NUMERCIONA NUMERCIONA NUMERCIONA NUMERCIONA NUMERCIONA NUMERCIONA NUMERCIONA NUMERCIONA NUMERCIONA NUMERCIONA NUMERCIONA NUMERCIONA NUMERCIONA NUMERCIONA NUMERCIONA NUMERCI	WING IS ONLY TO BE USED FOR THE DESIGN ELEMI STING STORE ALL STATES AND ALL STATES AND ALL STATES WING IS ONLY TO BE USED FOR THE DESIGN ELEMI STINFORMATION SHOWN ON THE DRAWING IS TO BE WING IS TO BE READ IN CONJUNCTION WITH ALL OF ALL STATES AND ALL STATES AND ALL STATES WING IS TO BE READ IN CONJUNCTION WITH ALL OF ALL STATES AND ALL STATES AND ALL STATES ABOVE ORDNANCE DATUM (MAI ROINATES ARE IN IRISH TRANSVERSE MERCATOR. DRAINAGE NETWORK IS DASED ON RECORDS FOR ATTENDES MANUAL STATES AND ALL STATES AND ALL STATES AND ALL DESIGN. AND ALL STATES AND ALL DE SURFACE WATER OF AND ALL STATES AND ALL DE PROVIDED AT LOW POINTS AND AT TELLY UPSTREAM OF PEDESTRIAN CROSSINGS. STATURES SHOULD PROVIDED SURFACE WATER OF AND ALL STATES AND ALL DE PROVIDED SURFACE WATER OF AND ALL STATES AND ALL DE PROVIDED SURFACE WATER OF AND ALL STATES AND ALL DE PROVIDED SURFACE WATER OF AND ALL STATES AND ALL DE PROVIDED SURFACE WATER OF AND ALL STATES AND ALL DE PROVIDED SURFACE WATER OF AND ALL STATES AND ALL DE PROVIDED SURFACE WATER OF AND ALL STATES AND ALL DE PROVIDED SURFACE WATER OF AND ALL STATES AND ALL DE PROVIDED SURFACE WATER OF AND ALL STATES AND ALL DE PROVIDED SURFACE WATER OF AND ALL STATES AND ALL DE PROVIDED SURFACE WATER ON ALL ALL STATES AND ALL DE PROVIDED SURFACE WATER ON ALL ALL STATES AND ALL DE PROVIDED AT LOW POINTS AND AT ALL STATES AND ALL DE PROVIDED AT LOW POINTS AND AT ALL STATES AND ALL DE PROVIDED AT LOW POINTS AND AT ALL STATES AND ALL DE PROVIDED AT LOW POINTS AND AT ALL STATES AND ALL STATES ADD ALL STATES AND ALL STATES ADD ALL STATES AND ALL STATES AND A	ENT(S) IDENTIFIED IN THE TITLE BOX. BENT(S) IDENTIFIED IN THE TITLE BOX. BOX IDENTIFIED IN THE TITLE BOX IDENTIFIED IN THE TITLE BOX. BOX IDENTIFIED IN THE TITLE BOX IDENTIFIED IN THE TITLE BOX.	SH

268401-00

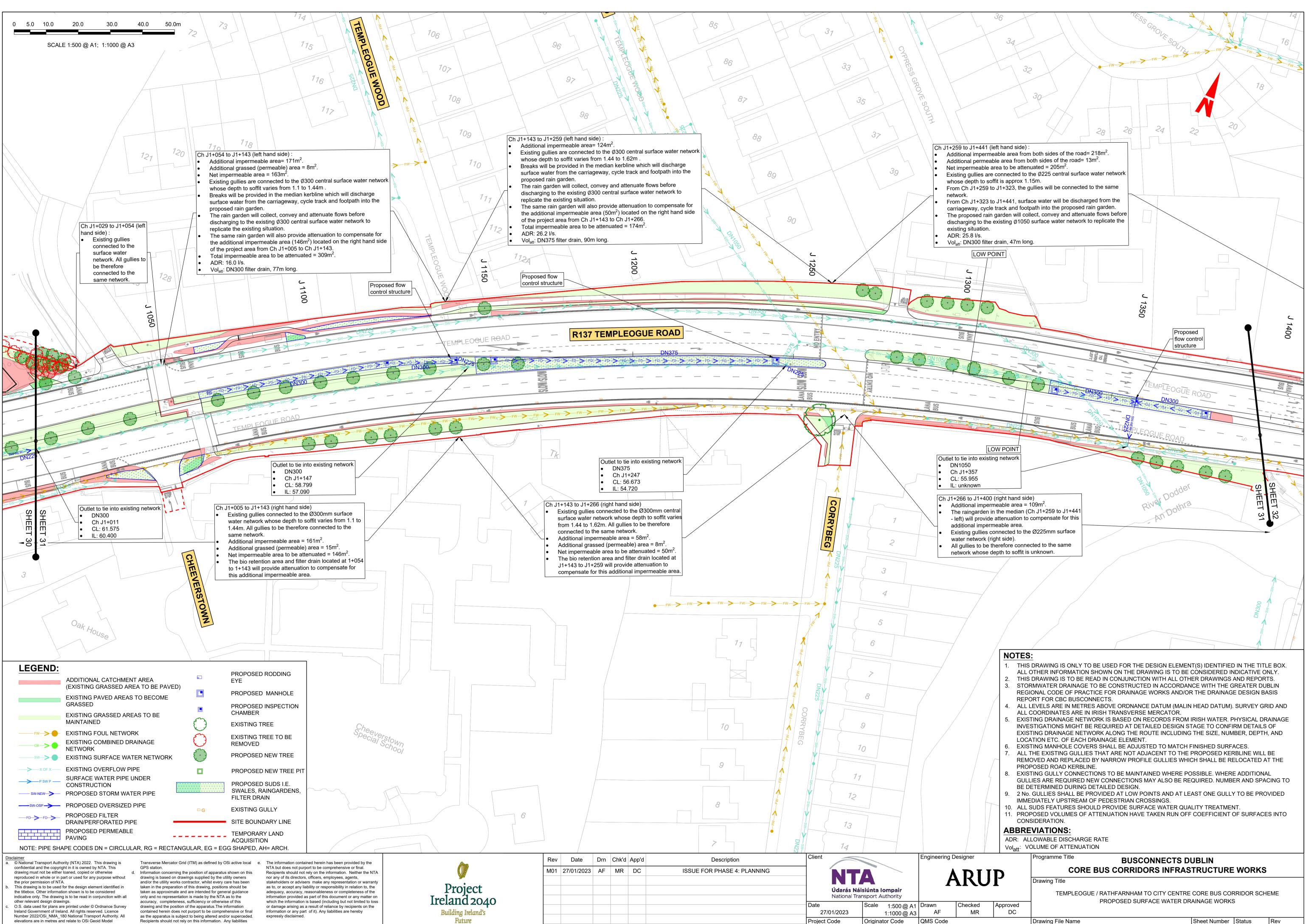
Drawing File Name Sheet Number Status M01 BCIDC-ARP-DNG RD-1012 XX 00-DR-CD-0029 29 of 37 Α



<u></u>	ND:	_	PROPOSED RODDING
	ADDITIONAL CATCHMENT AREA (EXISTING GRASSED AREA TO BE PAVE		EYE
CR	EXISTING PAVED AREAS TO BECOME GRASSED		PROPOSED MANHOLE PROPOSED INSPECTION
SW	EXISTING GRASSED AREAS TO BE MAINTAINED	• •	CHAMBER
FW>			EXISTING TREE
СВ	EXISTING COMBINED DRAINAGE	$\bigcirc$	REMOVED
	EXISTING SURFACE WATER NETWORK	$\mathbf{\mathbf{\dot{C}}}$	PROPOSED NEW TREE
	SURFACE WATER PIPE UNDER		PROPOSED NEW TREE PIT
	CONSTRUCTION		PROPOSED SUDS I.E. SWALES, RAINGARDENS, FILTER DRAIN
	> PROPOSED OVERSIZED PIPE	□G	EXISTING GULLY
FD>FC	PROPOSED FILTER DRAIN/PERFORATED PIPE		SITE BOUNDARY LINE
	PROPOSED PERMEABLE PAVING		TEMPORARY LAND ACQUISITION
NOTE: PIP	PE SHAPE CODES DN = CIRCLULAR, RG = RECT	ANGULAR, EG = EG	G SHAPED, AH= ARCH.
de) : the Ø225mm surface v ries from 1.45 to 1.1m. nected to the same ne = 261m ² . le) area = 38m ² . m ² . he grassed area. 0+783 to 0+860 will pro r this net additional imp	twork ovide	1000	
	The SW SW SW	SW	
<del>sw-sv-sv</del> -sv	N- SW- SW- SW- U	185 -	0
6 <del>1</del>	EMPLEOGUE ROAD	100	ANY CHARTEN 2
	PHY25 m Com	FD FD FD	DN22
SW SW	FD FD > F	/ .	SUB SUB
ERA FD ERA FD		-	SW SWIT
		O MALE FOR THE S	SHE
ROAD	749	DN22	
149	¥0		F 30
		SW->	
TOP HI	ILLCREST	SN-Y	
109 H	FW FW FW FW FW FW FW		3
•	ILLCREST DN225 SW SW FW FW FW FW		3
•	Proposed flow		3
NOR	Proposed flow		3
NOR 72 77 side):	Proposed flow control structure     6		3
NOR 72 77 side) : a= 386m ² . ed to the Ø225 surface fit varies from 1.46 to 1	Proposed flow control structure 6 70 9 8 > 5 70 9 8 > 4 water network .1m.		3
NOR 72 77 side) : a= 386m ² . ed to the Ø225 surface fit varies from 1.46 to 1 be water from the carria scharging to the propos	Water network .1m. ageway, cycle sed filter drain.		3
NOR 72 77 side) : a= 386m ² . ed to the Ø225 surface fit varies from 1.46 to 1 be water from the carria scharging to the propos collect, convey and at ng to the existing Ø300	Water network .1m. ageway, cycle sed filter drain. ttenuate flows		3
side) : a= 386m ² . ed to the Ø225 surface fit varies from 1.46 to 1 ce water from the carria scharging to the propos I collect, convey and at ng to the existing Ø300 ting situation.	Proposed flow control structure 70 9 8 water network .1m. ageway, cycle sed filter drain. ttenuate flows 0 surface water		3
NOR 72 77 side) : a= 386m ² . ed to the Ø225 surface fit varies from 1.46 to 1 ce water from the carria scharging to the propose collect, convey and at ng to the existing Ø300 ting situation. m long & DN450 filter of	Proposed flow control structure 70 9 8 water network .1m. ageway, cycle sed filter drain. ttenuate flows 0 surface water		3
NOR 12 17 side) : a= 386m ² . ed to the Ø225 surface fit varies from 1.46 to 1 ce water from the carria scharging to the propose collect, convey and at ng to the existing Ø300 ting situation. m long & DN450 filter of NOTES: 1. THIS DRAM 3. STORMW/ REGIONAL REPORT F 4. ALL LEVEL ALL COOF 5. EXISTING LOCATION 6. EXISTING LOCATION 7. ALL THE E REMOVED PROPOSE 8. EXISTING LOCATION 7. ALL THE E REMOVED PROPOSE 8. EXISTING LOCATION 7. ALL THE E REMOVED PROPOSE 8. EXISTING LOCATION 7. ALL SUDS 7. ALL SUDS 7	Proposed flow control structure water network .1m. ageway, cycle sed filter drain. itenuate flows 0 surface water drain, 91m long. WING IS ONLY TO BE USED FOR THE DESIGN E R INFORMATION SHOWN ON THE DRAWING IS WING IS ONLY TO BE USED FOR THE DESIGN E R INFORMATION SHOWN ON THE DRAWING IS WING IS TO BE READ IN CONJUNCTION WITH A ATER DRAINAGE TO BE CONSTRUCTED IN ACC L CODE OF PRACTICE FOR DRAINAGE WORKS FOR CBC BUSCONNECTS. LS ARE IN METRES ABOVE ORDNANCE DATUM RDINATES ARE IN IRISH TRANSVERSE MERCAT DRAINAGE NETWORK IS BASED ON RECORDS ATIONS MIGHT BE REQUIRED AT DETAILED DES DRAINAGE NETWORK ALONG THE ROUTE INCL VETC. OF EACH DRAINAGE ELEMENT. MANHOLE COVERS SHALL BE ADJUSTED TO M EXISTING GULLIES THAT ARE NOT ADJACENT T O AND REPLACED BY NARROW PROFILE GULLIE DROAD KERBLINE. GULLY CONNECTIONS TO BE MAINTAINED WH ARE REQUIRED NEW CONNECTIONS MAY ALSO MINED DURING DETAILED DESIGN. LIES SHALL BE PROVIDED AT LOW POINTS AND ELY UPSTREAM OF PEDESTRIAN CROSSINGS. FEATURES SHOULD PROVIDE SURFACE WATE DO LUMES OF ATTENUATION HAVE TAKEN RE RATION. <b>TIONES</b> ABLE DISCHARGE RATE IE OF ATTENUATION	TO BE CONSIDERE LL OTHER DRAWING ORDANCE WITH TH AND/OR THE DRAIN (MALIN HEAD DATU OR. FROM IRISH WATE SIGN STAGE TO CO LUDING THE SIZE, N IATCH FINISHED SU O THE PROPOSED ES WHICH SHALL BE ERE POSSIBLE. WH D BE REQUIRED. NU D AT LEAST ONE GU ER QUALITY TREAT	TIED IN THE TITLE BOX. D INDICATIVE ONLY. DS AND REPORTS. E GREATER DUBLIN AGE DESIGN BASIS M). SURVEY GRID AND R. PHYSICAL DRAINAGE NFIRM DETAILS OF IUMBER, DEPTH, AND RFACES. KERBLINE WILL BE E RELOCATED AT THE ERE ADDITIONAL MBER AND SPACING TO ULLY TO BE PROVIDED MENT.
NOR 12 17 side) : a= 386m ² . ed to the Ø225 surface fit varies from 1.46 to 1 ce water from the carria scharging to the propose collect, convey and at ng to the existing Ø300 ting situation. m long & DN450 filter of NOTES: 1. THIS DRAM 3. STORMW/ REGIONAL REPORT F 4. ALL LEVEL ALL COOF 5. EXISTING LOCATION 6. EXISTING LOCATION 7. ALL THE E REMOVED PROPOSE 8. EXISTING LOCATION 7. ALL THE E REMOVED PROPOSE 8. EXISTING LOCATION 7. ALL THE E REMOVED PROPOSE 8. EXISTING LOCATION 7. ALL SUDS 7. ALL SUDS 7	Proposed flow control structure water network .1m. ageway, cycle sed filter drain. tenuate flows 0 surface water drain, 91m long. WING IS ONLY TO BE USED FOR THE DESIGN E fre INFORMATION SHOWN ON THE DRAWING IS wing IS TO BE READ IN CONJUNCTION WITH A ATER DRAINAGE TO BE CONSTRUCTED IN ACC LODE OF PRACTICE FOR DRAINAGE WORKS OR CBC BUSCONNECTS. LS ARE IN METRES ABOVE ORDNANCE DATUM RDINATES ARE IN IRISH TRANSVERSE MERCAT DRAINAGE NETWORK IS BASED ON RECORDS ATIONS MIGHT BE REQUIRED AT DETAILED DES DRAINAGE NETWORK ALONG THE ROUTE INCL NATIONS MIGHT BE REQUIRED AT DETAILED DES DRAINAGE NETWORK ALONG THE ROUTE INCL NET OF EACH DRAINAGE ELEMENT. MANHOLE COVERS SHALL BE ADJUSTED TO M EXISTING GULLIES THAT ARE NOT ADJACENT D AND REPLACED BY NARROW PROFILE GULLIE D ROAD KERBLINE. GULLY CONNECTIONS TO BE MAINTAINED WH ARE REQUIRED NEW CONNECTIONS MAY ALSO MINED DURING DETAILED DESIGN. LIES SHALL BE PROVIDED AT LOW POINTS AND EXISTING GULLIES THAT ARE NOT ADJACENT D AND REPLACED BY NARROW PROFILE GULLIE D ROAD KERBLINE. GULLY CONNECTIONS TO BE MAINTAINED WH ARE REQUIRED NEW CONNECTIONS MAY ALSO MINED DURING DETAILED DESIGN. LIES SHALL BE PROVIDED AT LOW POINTS AND EXISTING GULLIES THAT ARE NOT ADJACENT D AND REPLACED BY NARROW PROFILE GULLIE D ROAD KERBLINE. GULLY CONNECTIONS TO BE MAINTAINED WH ARE REQUIRED NEW CONNECTIONS MAY ALSO MINED DURING DETAILED DESIGN. LIES SHALL BE PROVIDED AT LOW POINTS AND EXISTING SULLIES THAT ARE NOT ADJACENT D AND REPLACED BY NARROW PROFILE GULLIE D ROAD KERBLINE. GULLIES SHALL BE PROVIDED AT LOW POINTS AND EXECUTIONS MAY ALSO THE DURING DETAILED DESIGN. HEBE DISCHARGE RATE ADLE DISCH	TO BE CONSIDERE LL OTHER DRAWING ORDANCE WITH TH AND/OR THE DRAIN (MALIN HEAD DATL OR. FROM IRISH WATE SIGN STAGE TO CO LUDING THE SIZE, N ATCH FINISHED SU O THE PROPOSED ES WHICH SHALL BE ERE POSSIBLE. WH D BE REQUIRED. NU D AT LEAST ONE GL ER QUALITY TREAT UN OFF COEFFICIEN	FIED IN THE TITLE BOX. D INDICATIVE ONLY. SS AND REPORTS. E GREATER DUBLIN AGE DESIGN BASIS IM). SURVEY GRID AND R. PHYSICAL DRAINAGE NFIRM DETAILS OF IUMBER, DEPTH, AND RFACES. KERBLINE WILL BE E RELOCATED AT THE ERE ADDITIONAL MBER AND SPACING TO ILLY TO BE PROVIDED MENT. NT OF SURFACES INTO
NOR 12 17 side) : a= 386m ² . ed to the Ø225 surface fit varies from 1.46 to 1 ze water from the carria scharging to the propose collect, convey and at ng to the existing Ø300 ting situation. m long & DN450 filter of NOTES: 1. THIS DRAM 3. STORMW/ REGIONAL REPORT F 4. ALL LEVEL ALL COOF 5. EXISTING LOCATION 6. EXISTING LOCATION 6. EXISTING LOCATION 6. EXISTING CONSIDER 9. 2 No. GUL IMMEDIAT 10. ALL SUDS 11. PROPOSE 8. EXISTING GULLIES A BE DETER 9. 2 No. GUL IMMEDIAT 10. ALL SUDS 11. PROPOSE 8. EXISTING GULLIES A BE DETER 9. 2 No. GUL IMMEDIAT 10. ALL SUDS 11. PROPOSE 11. PROPO	Proposed flow control structure water network .1m. ageway, cycle sed filter drain. tenuate flows ) surface water drain, 91m long. WING IS ONLY TO BE USED FOR THE DESIGN E R INFORMATION SHOWN ON THE DRAWING IS WING IS TO BE READ IN CONJUNCTION WITH A ATER DRAINAGE TO BE CONSTRUCTED IN ACC L CODE OF PRACTICE FOR DRAINAGE WORKS FOR CBC BUSCONNECTS. LS ARE IN METRES ABOVE ORDNANCE DATUM RDINATES ARE IN IRISH TRANSVERSE MERCAT DRAINAGE NETWORK IS BASED ON RECORDS ATIONS MIGHT BE REQUIRED AT DETAILED DES DRAINAGE NETWORK ALONG THE ROUTE INCL N ETC. OF EACH DRAINAGE ELEMENT. MANHOLE COVERS SHALL BE ADJUSTED TO M EXISTING GULLIES THAT ARE NOT ADJACENT T D AND REPLACED BY NARROW PROFILE GULLIE DRAINAGE NETWORK ALONG THE ROUTE INCL N ETC. OF EACH DRAINAGE ELEMENT. MANHOLE COVERS SHALL BE ADJUSTED TO M EXISTING GULLIES THAT ARE NOT ADJACENT T D AND REPLACED BY NARROW PROFILE GULLIE D ROAD KERBLINE. GULLY CONNECTIONS TO BE MAINTAINED WH ARE REQUIRED NEW CONNECTIONS MAY ALSO RMINED DURING DETAILED DESIGN. LIES SHALL BE PROVIDED AT LOW POINTS AND ELY UPSTREAM OF PEDESTRIAN CROSSINGS. FEATURES SHOULD PROVIDE SURFACE WATE D VOLUMES OF ATTENUATION HAVE TAKEN RE RATION. TIONS: ABLE DISCHARGE RATE ABLE DISCHARGE RATE ALE OF ATTENUATION TRATENTED	TO BE CONSIDERE LL OTHER DRAWING ORDANCE WITH TH AND/OR THE DRAIN (MALIN HEAD DATL OR. FROM IRISH WATE SIGN STAGE TO CO LUDING THE SIZE, N ATCH FINISHED SU O THE PROPOSED ES WHICH SHALL BE ERE POSSIBLE. WH D BE REQUIRED. NU D AT LEAST ONE GL ER QUALITY TREAT UN OFF COEFFICIEN	FIED IN THE TITLE BOX. D INDICATIVE ONLY. SS AND REPORTS. E GREATER DUBLIN AGE DESIGN BASIS IM). SURVEY GRID AND R. PHYSICAL DRAINAGE NFIRM DETAILS OF IUMBER, DEPTH, AND RFACES. KERBLINE WILL BE E RELOCATED AT THE ERE ADDITIONAL MBER AND SPACING TO ILLY TO BE PROVIDED MENT. NT OF SURFACES INTO
NOR 72 77 side) : a= 386m ² . ed to the Ø225 surface fit varies from 1.46 to 1 the water from the carrial scharging to the propose collect, convey and at ng to the existing Ø300 ting situation. m long & DN450 filter of NOTES: 1. THIS DRAM 3. STORMW/ REGIONAL REPORT F 4. ALL LEVEL ALL COOF 5. EXISTING LOCATION 6. EXISTING LOCATION 6. EXISTING LOCATION 6. EXISTING CONSIDER 9. 2 No. GUL IMMEDIAT 10. ALL SUDS 11. PROPOSE 8. EXISTING GULLIES A BE DETER 9. 2 No. GUL IMMEDIAT 10. ALL SUDS 11. PROPOSE 8. EXISTING GULLIES A BE DETER 9. 2 No. GUL IMMEDIAT 10. ALL SUDS 11. PROPOSE 11. PRO	Proposed flow control structure water network .1m. ageway, cycle sed filter drain. tenuate flows 0 surface water drain, 91m long. WING IS ONLY TO BE USED FOR THE DESIGN E REINFORMATION SHOWN ON THE DRAWING IS SUMAGE water drain, 91m long. WING IS TO BE READ IN CONJUNCTION WITH A ATER DRAINAGE TO BE CONSTRUCTED IN ACC L CODE OF PRACTICE FOR DRAINAGE WORKS FOR CBC BUSCONNECTS. LS ARE IN METRES ABOVE ORDNANCE DATUM RDINATES ARE IN IRISH TRANSVERSE MERCAT DRAINAGE NETWORK IS BASED ON RECORDS ATIONS MIGHT BE REQUIRED AT DETAILED DES DRAINAGE NETWORK IS BASED ON RECORDS ATIONS MIGHT BE REQUIRED AT DETAILED DES DRAINAGE NETWORK ALONG THE ROUTE INCL SUSTING GULLIES THAT ARE NOT ADJACENT TO DAND REPLACED BY NARROW PROFILE GULLIE DO ROAD KERBLINE. GULLY CONNECTIONS TO BE MAINTAINED WH ARE REQUIRED NEW CONNECTIONS MAY ALSO MINED DURING DETAILED DESIGN. LIES SHALL BE PROVIDED AT LOW POINTS AND ELY UPSTREAM OF PEDESTRIAN CROSSINGS. FEATURES SHOULD PROVIDE SURFACE WATE DO VOLUMES OF ATTENUATION HAVE TAKEN RU RATION. <b>TIONS:</b> ABLE DISCHARGE RATE ME OF ATTENUATION TRATTEN BUSCONNECTIONS TO BUSCONNECTIONS TO BE MAINTAINED WH ARE REQUIRED NEW CONNECTIONS MAY ALSO MINED DURING DETAILED DESIGN. LIES SHALL BE PROVIDED AT LOW POINTS AND ELY UPSTREAM OF PEDESTRIAN CROSSINGS. FEATURES SHOULD PROVIDE SURFACE WATE DO VOLUMES OF ATTENUATION HAVE TAKEN RU RATION. <b>TIONS:</b> ABLE DISCHARGE RATE ME OF ATTENUATION TRATTEN BUSCONNECTIONS TO BE MAINTAINED WH ARE REQUIRED ARE ADD AT LOW POINTS AND ELY UPSTREAM OF PEDESTRIAN CROSSINGS. TEATURES SHOULD PROVIDE SURFACE WATE DO VOLUMES OF ATTENUATION HAVE TAKEN RU RATION. <b>TIONS:</b>	TO BE CONSIDERE LL OTHER DRAWING ORDANCE WITH TH AND/OR THE DRAIN (MALIN HEAD DATL OR. FROM IRISH WATEL SIGN STAGE TO CO LUDING THE SIZE, N IATCH FINISHED SU O THE PROPOSED ES WHICH SHALL BE ERE POSSIBLE. WH D BE REQUIRED. NU D AT LEAST ONE GL ER QUALITY TREATI UN OFF COEFFICIEN TS DUBLIN FRASTRUCTU	THE IN THE TITLE BOX. DINDICATIVE ONLY. DINDICATIVE ONLY. DINDICAT

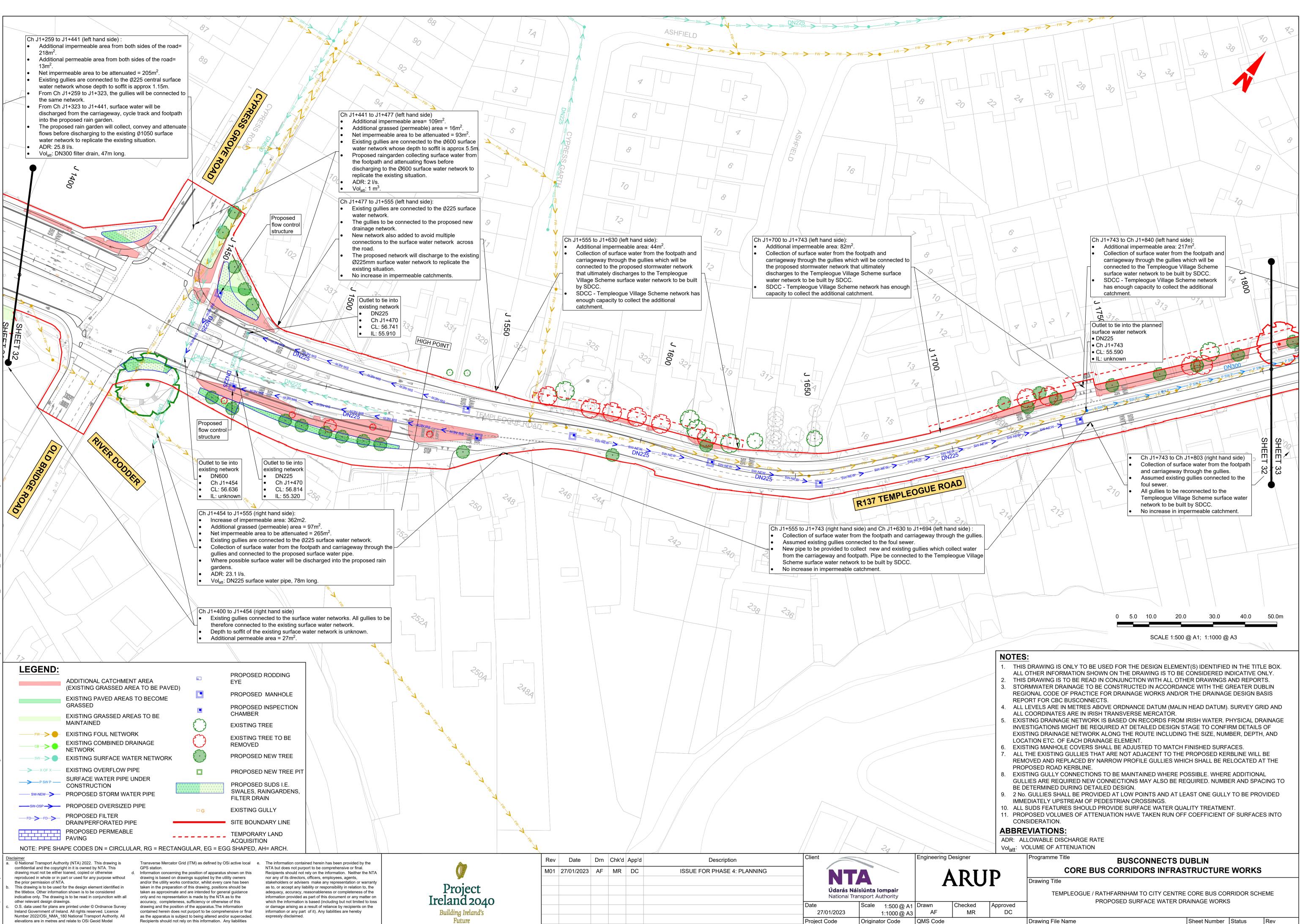
Drawing File Name	Sheet Number	Status	Rev
BCIDC-ARP-DNG_RD-1012_XX_00-DR-CD-0030	30 of 37	A	M01
	•		

DO NOT SCALE USE FIGURED DIMENSIONS ONLY



are hereby expressly disclaimed.

ARP



are hereby expressly disclaimed.

Future

040	
d's	

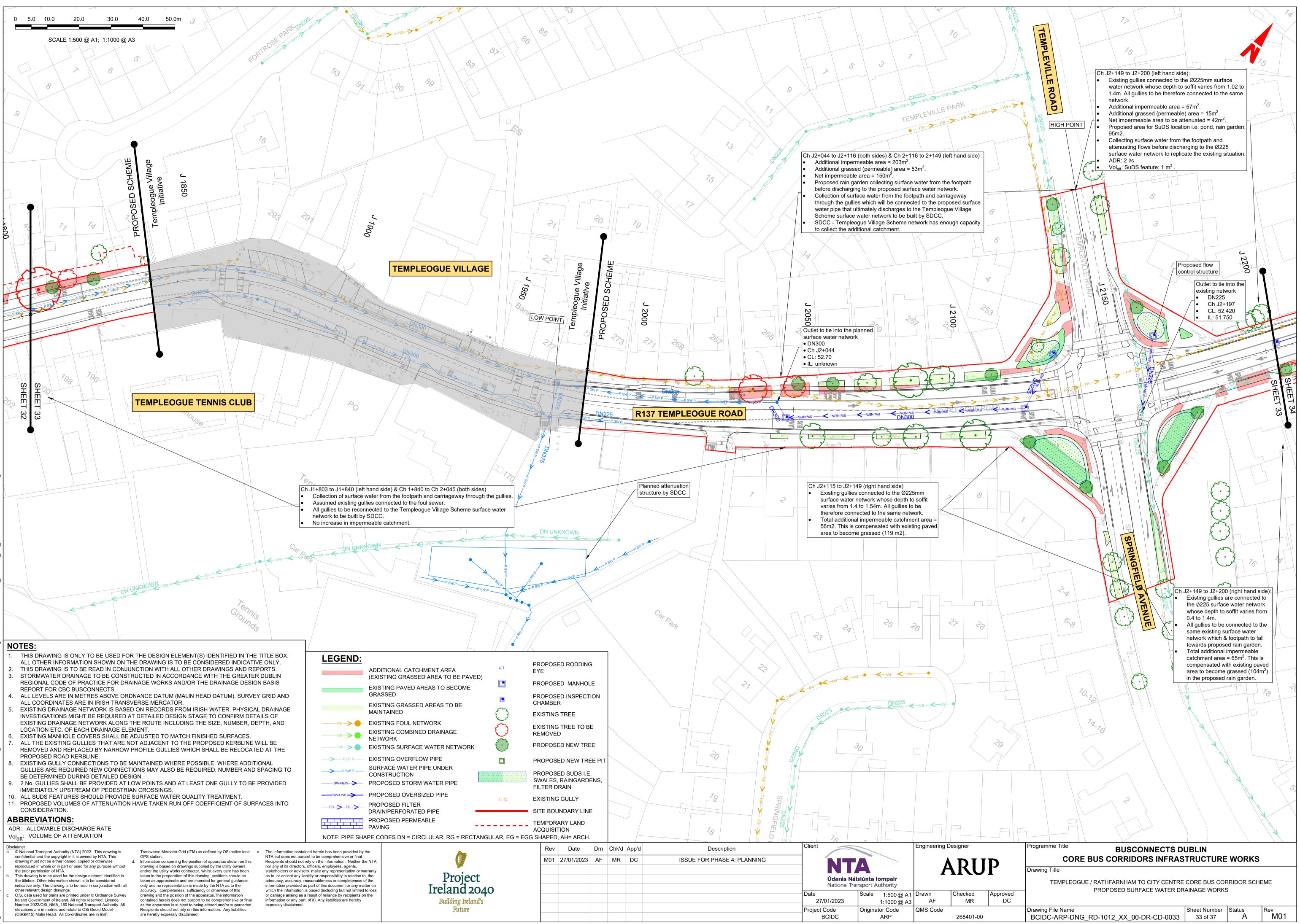
Údarás Náisiúnta Iompair National Transport Authority			AKUP		
Date 27/01/2023	Scale	1:500 @ A1 1:1000 @ A3	Drawn AF	Checked MR	Арр
Project Code BCIDC	Origina	tor Code ARP	QMS Code	268401-00	
DO NOT	SCAL	E USE FIGU	JRED DIMEN	<b>VSIONS ONI</b>	Y

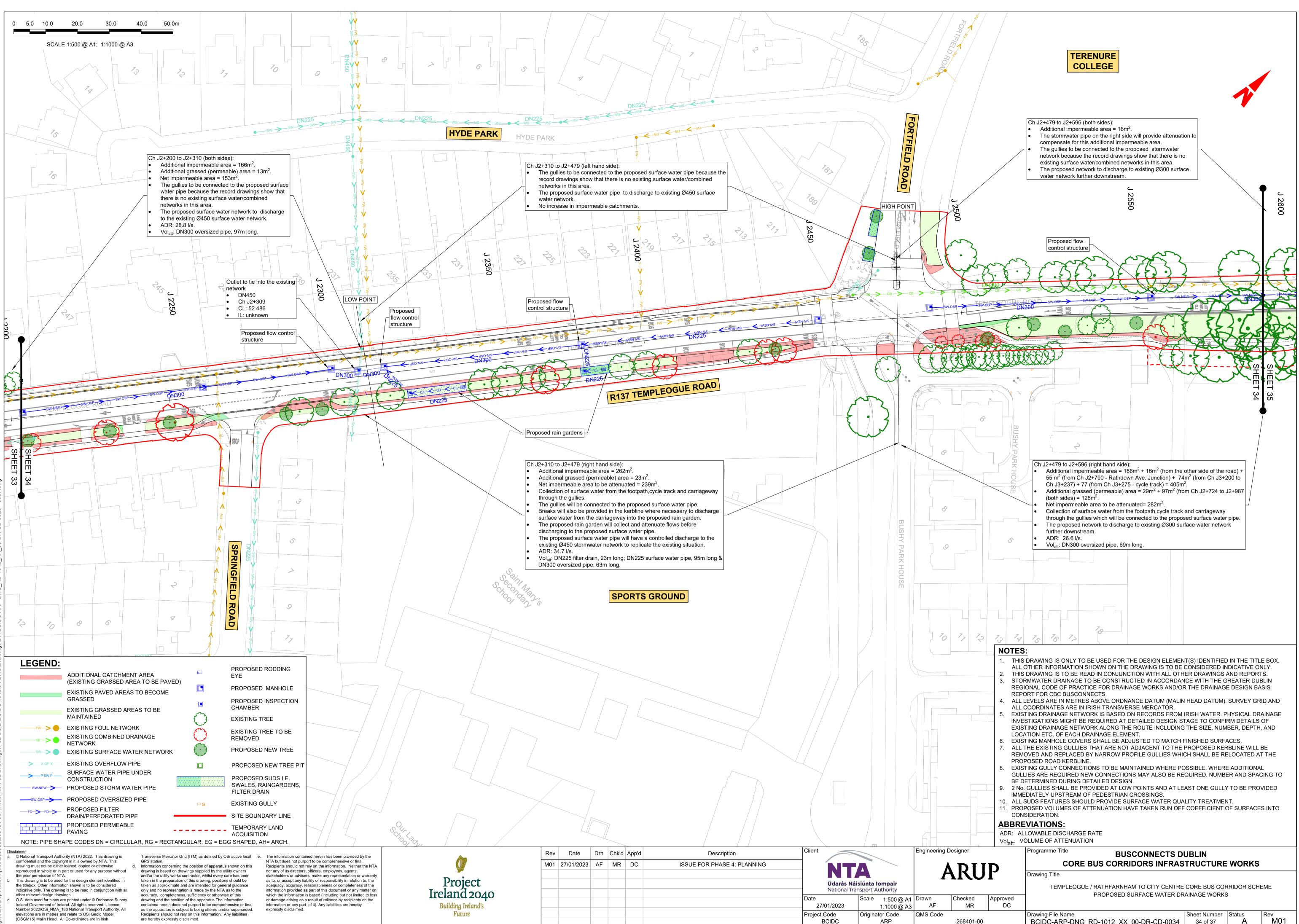
BCIDC-ARP-DNG RD-1012 XX 00-DR-CD-0032

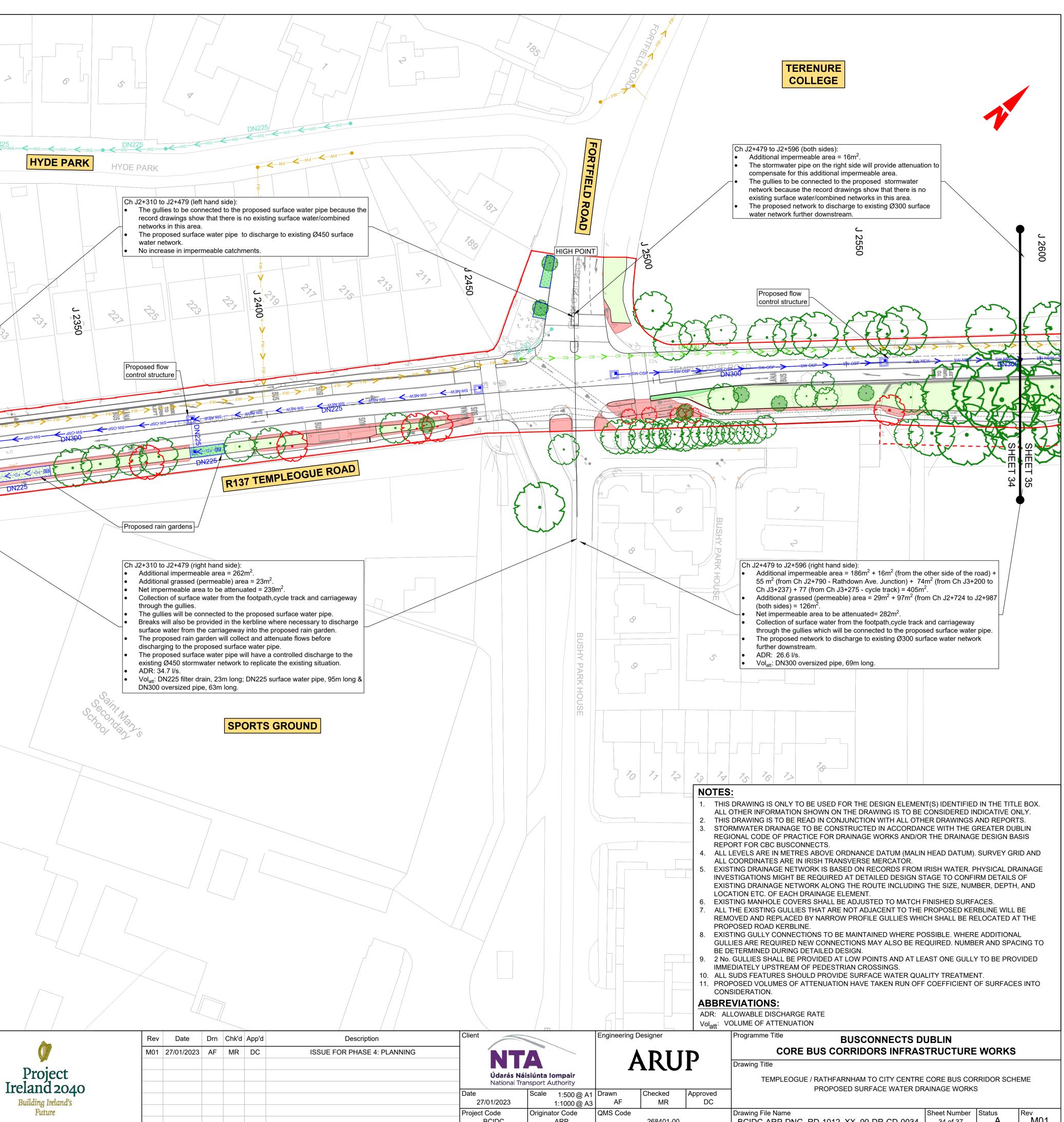
M01

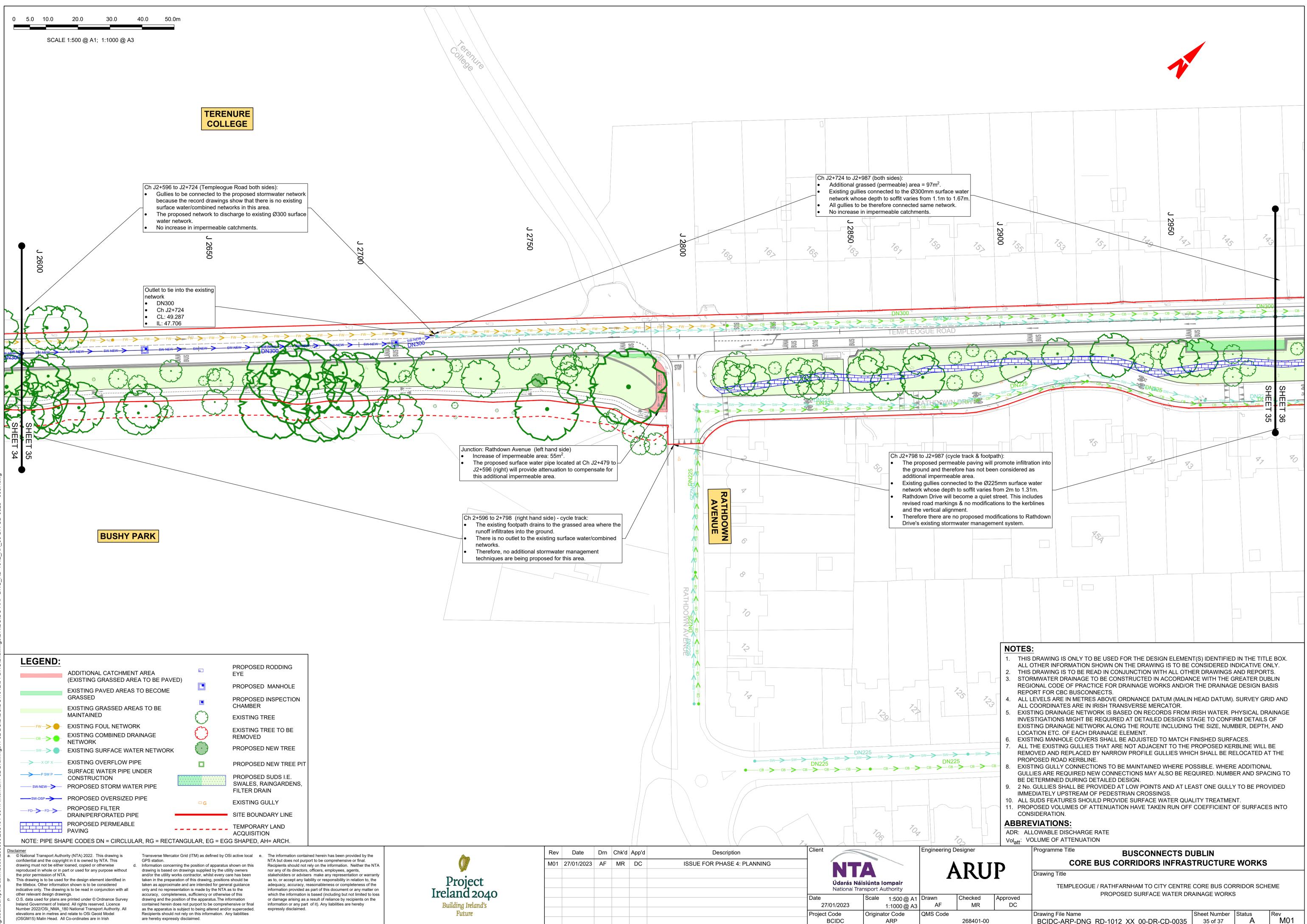
Α

32 of 37





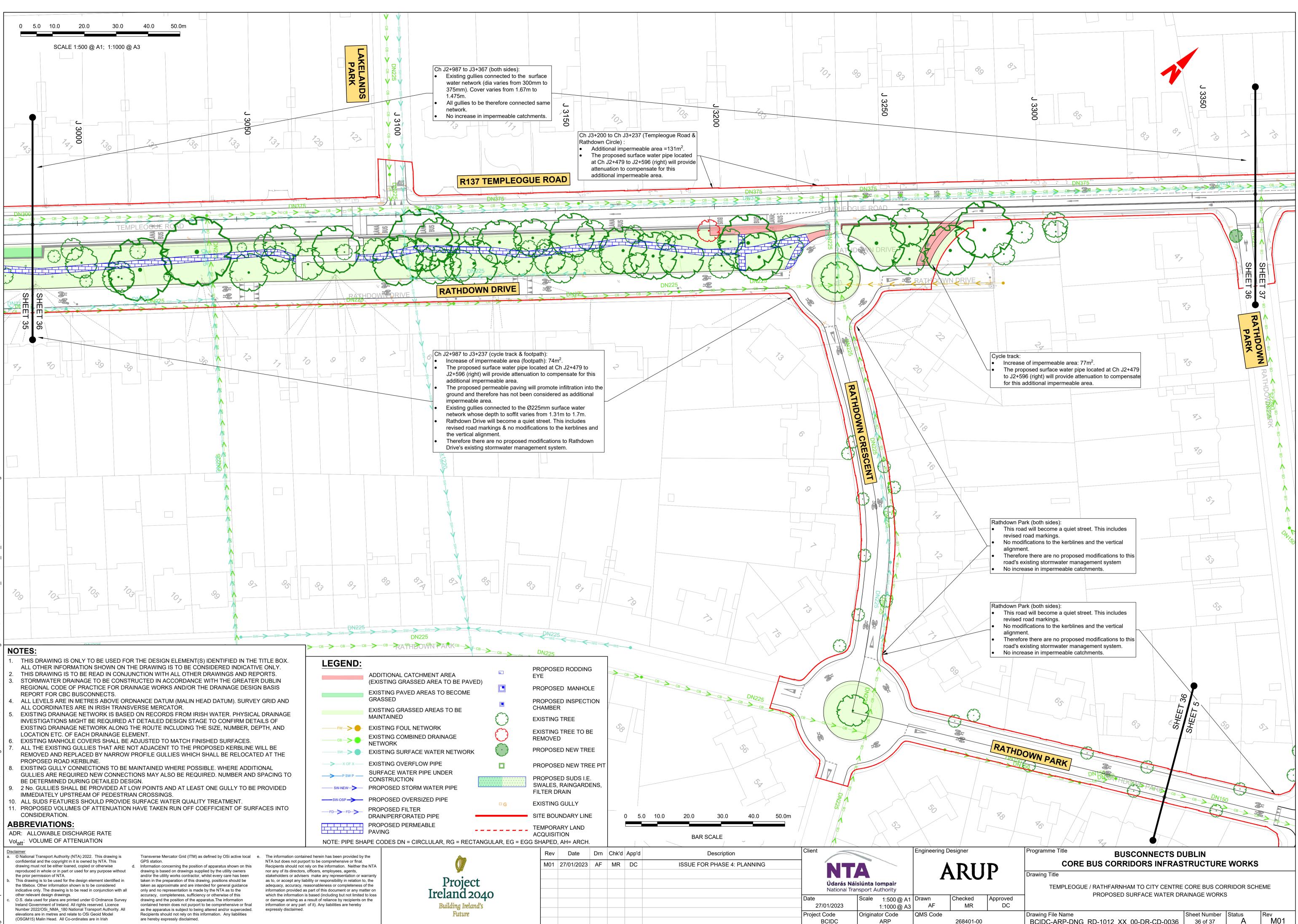


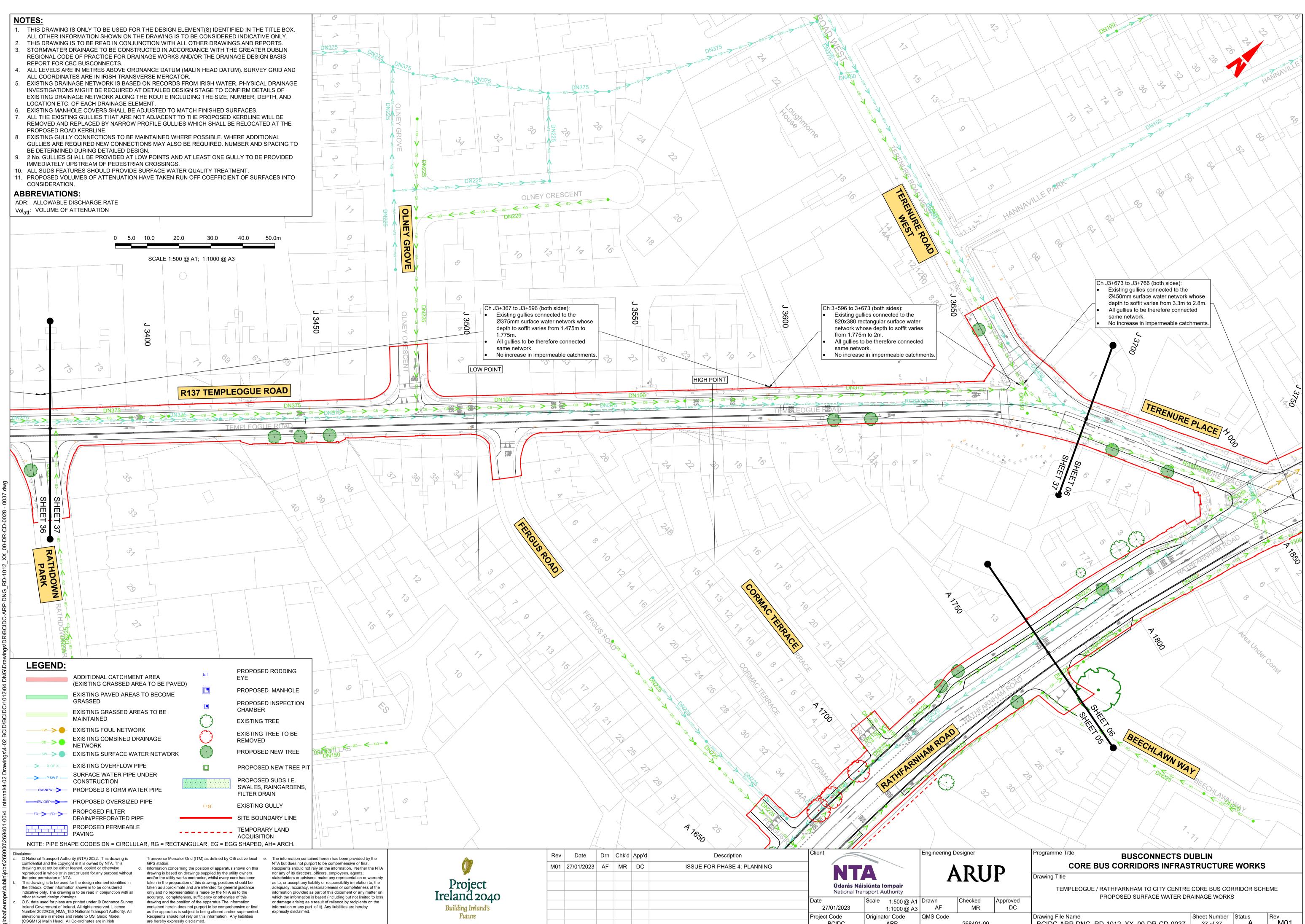


BCIDC-ARP-DNG_RD-1012_XX_00-DR-CD-0035

35 of 37

Α





ARP